



OUR ACTIVITIES

SWIM POND WITH BEACH & INFLATABLES~HEATED POOL~ZIP LINE~JUMPING PILLOW~LASER TAG-FOAM FUN-CRAFT ROOM W/ TIE-DYE T-SHIRTS, CERAMICS & SPIN T'S-SCHEDULED THEME ACTIVITIES-CELEBRITY APPEARANCES (WATCH SCHEDULE AND FACEBOOK!) ~BOUNCE HOUSES~CANOEING~PEDAL KARTS-WAGON RIDES~BASKETBALL COURT~GLITTER TATTOOS~GAME ROOM-FISHING-GIANT WATER SLIDE-WATER WARS-PLAYGROUND-MOVIES-TEEN DANCES

OUR FACILITIES

FULL BAR/RESTAURANT~LEGENDS SNACK SHACK NEAR POND SERVES DRINKS AND SNACKS~CHAMPS SWEET SHOP SERVES ICE CREAM, COTTON CANDY, SLUSHIES & MORE~GOLF CART RENTALS~LODGING RENTALS RANGE FROM PRIMITIVE SLEEP CABINS TO **OUR BUNKHOUSE THAT SLEEPS 22!**

OUR EXPERIENCES

IN ADDITION TO CAMPING, CHAMPIONS HOSTS BIRTHDAY, ANNIVERSARY, BACHELOR/BACHELORETTE AND PACKER PARTIES! WE ALSO OFFER WEDDING PACKAGES AND COMPANY PICNIC OR OTHER TEAM-BUILDING EVENTS! OUR FUN DOESN'T STOP WHEN SUMMER ENDS - JOIN US FOR PACKER GAMES. SPECIAL EVENTS, CHRISTMAS JOY AND MORE ALL YEAR ROUND!

CALL US AT 608-582-2995 FOR PRICING!





















- **Blackhawk** Milton, WI
- Fremont RV Campground Fremont, WI
- Wautoma, WI
- Lakeland Milton, WI
- **Neshonoc Lakeside** West Salem, WI
- Plymouth, WI
- **Tranquil Timbers** Sturgeon Bay, WI
- **Yukon Trails** Lyndon Station, WI

[housandTrails.com

Ask how you can camp all year long with our Thousand Trails Camping Pass! Our Thousand Trails Camping Pass is offered by MHC Thousand Trails Limited Partnership, Two North Riverside Plaza, Suite 800, Chicago, IL 60606. This advertising is being used for the purpose of soliciting sales of resort campground memberships. This document has been filed with the Department of Licensing, State of Washington as required by Washington Law. Value, quality or conditions stated and performance on promises are the responsibility of the operator, not the Department. The filing does not mean the Department has approved the merits or qualifications of any registration, advertising, or any gift or item of value as part of any promotional plan.











Lake Chippewa Campground 8380 N County Rd CC • Hayward, WI 54843 715-462-3672 • info@lakechip.com

www.lakechip.com

- water, electric & sewer hookups
- game room & playground
- sand beach

- rental units/cabins
- pontoon, boat & golf cart rentals
- homemade waffle cones. snack bar & pizza
- bait shop

"A Place Like This is Hard to Find!"



| IN/ol | lcome to WACO | |
|-------|---------------------------|--|
| | Member Campgrounds | |



| Mellibel Call | Paroun | | ** |
|---|------------------------|--------------|------------|
| Campground Name | | P | age# Reg.# |
| AAAAAA | A A A | A A A A | A |
| Alana Springs Campground, LLC | Richland Center | 608-647-2600 | 53 5 |
| Al's Fox Hill RV Park and Campground | Wisconsin Dells | 608-356-5890 | 38 3 |
| Anchor Woods Campground | Spooner | 715-635-2614 | 12 1 |
| Apostle Islands Area Campground | Bayfield | 715-779-5524 | 7 1 |
| Apple Creek Campground | De Pere | 920-532-4386 | 41 4 |
| Arbor Vitae Campground | Arbor Vitae | 715-356-5146 | 13 2 |
| Arrowhead RV Campground | Wisconsin Dells | 608-254-7344 | 38 3 |
| B B B B B B | в в в | в в в в | В |
| Backyard Campground | Gratiot | 608-574-9783 | 51 5 |
| Badgerland Campground | Stoughton | 608-873-5800 | 63 6 |
| Baileys Grove Travel Park & Campground | | 920-839-2559 | 40 4 |
| | Baileys Harbor | | 40 4 |
| Baileys Woods Campground | Baileys Harbor | 262-470-7091 | |
| Beach Harbor Resort and Campground | Sturgeon Bay | 920-559-2628 | 46 4 |
| Beantown Campground | Baileys Harbor | 920-839-1439 | 40 4 |
| Bear Lake Campground & Resort | Manawa | 920-596-3308 | 43 4 |
| Benson's Century Camping Resort | Campbellsport | 920-533-8597 | 41 4 |
| Birchwood Beach Resort & Campground LLC | | 715-338-4998 | 10 1 |
| Blackhawk Camping Resort | Milton | 608-868-2586 | 62 6 |
| Blue Lake Community Seasonal Campground | Wisconsin Dells | 608-617-9275 | 38 3 |
| Blue Top Resort | Fremont | 920-446-3343 | 42 4 |
| Bluebird Family Camp | La Crosse | 608-781-2267 | 51 5 |
| Bonanza Campground & RV Resort | Wisconsin Dells | 608-254-8124 | 38 3 |
| Boulder Creek Campground | Bagley | 608-996-2201 | 50 5 |
| Breezy Hill Campground Fond Du Lac/Eden | Fond Du Lac | 920-477-2300 | 42 4 |
| Buckhorn Campground Resort | Necedah | 608-565-2090 | 30 3 |
| Buddy's River Resort | Sauk City | 608-644-6390 | 63 6 |
| Buffalo Lake Camping Resort | Montello | 608-297-2915 | 22 3 |
| | C C C | C C C C | |
| | Reedsville | 920-754-4142 | |
| Camp 10 Campground | | | |
| Camp Holiday Campground | Boulder Junction | 715-385-2264 | 14 |
| Camping In The Clouds | Florence | 715-528-5596 | 14 2 |
| Castle Rock Lake Campground | Necedah | 608-475-4466 | 30 3 |
| Castle Rock Hideaway | Mauston | 608-847-4475 | 22 |
| Cedar Springs Golf Course & Campground | Manawa | 920-596-2905 | 45 |
| Chain O' Lakes Resort Park & Campground | Eagle River | 815-351-3458 | 14 2 |
| Champions Riverside Resort | Galesville | 608-582-2995 | 51 5 |
| Chapparal Campground LLC | Wonewoc | 608-464-3200 | 39 3 |
| Chetek River Campground | Chetek | 715-924-2440 | 8 1 |
| Christian's Campground | Pelican Lake | 715-490-1900 | 15 2 |
| Circle K Campground | Palmyra | 262-495-2896 | 63 6 |
| Crazy Horse Campground | Brodhead | 608-897-2207 | 50 5 |
| Crystal Lake Campground & RV Park-Campg | | 608-592-5607 | 20 3 |
| D D D D D D | D D D | D D D | D |
| Deep Lake Campground | Oxford | 608-535-8531 | 31 3 |
| Deerhaven Campground | Waupaca | 715-256-1412 | 49 4 |
| Dell Pines Campground | Baraboo | 608-356-5898 | 38 3 |
| Dells Camping Resort | Wisconsin Dells | | |
| | | 608-305-8404 | 38 3 |
| Diamond Lake Campground | Porterfield | 715-789-2113 | 16 2 |
| Docs Bunkhouse | Merrillan | 715-964-8010 | 22 |
| Drift Inn Resort | Fountain City | 608-687-9581 | 51 5 |
| Duck Creek Campground | Pardeeville | 608-429-2425 | 31 3 |
| Duck Inn RV Park | Montello | 920-296-4150 | 25 |
| DuFours Campground | Webster | 715-204-4043 | 13 1 |
| EEEEEEE | E E E | E E E E | E |
| Eagle View RV Camp | Chetek | 715-642-1391 | 8 1 |
| Edge 'O Dells Camping & RV Resort | Wisconsin Dells | 608-253-4275 | 39 3 |
| Emrick Lake Campground | Oxford | 608-254-7516 | 31 3 |
| Escape Village | Rice Lake | 844-696-3722 | 12 1 |
| Evergreen Campsites | Wild Rose | 920-622-3498 | 50 4 |
| F F F F F F F | | F F F F | |
| Fireside Campground | Lone Rock | 608-583-5111 | 51 5 |
| State Campyround | Lone nock | 000 300 3111 | JI J |

| mpground Name Fish Creek Campground & RV LLC | Fish Creek | 920-495-2267 | e # Reg 42 | |
|--|---|--|---|---|
| Fond Du Lac East/Kettle Moraine KOA | Glenbeulah | 248-327-2367 | 43 | |
| Fremont RV Campground | Fremont | 920-284-6343 | 43 | |
| Frontier Wilderness Campground | Egg Harbor | 920-868-3349 | 41 | |
| G G G G G G | | G G G | G | |
| Geitner Homestead Equine Campground | Sturgeon Bay | 920-493-7669 | 46 | |
| · · · · · | Cambria | 920-348-5488 | 20 | |
| Glacier Valley Campground | | | | |
| Grand Valley Campground | Kingston | 920-394-3643 | 43 | |
| Great Northern Campground | Gleason | 715-623-2267 | 14 | |
| Great River Harbor Campground & Marina | Alma | 608-248-2454 | 7 | |
| Green Lake Campground | Green Lake | 920-294-3543 | 43 | |
| Guth's Resort | Weyauwega | 920-594-2090 | 50 | |
| | H H H | H H H H | Н | |
| Happy Acres Kampground | Bristol | 262-857-7373 | 58 | |
| Harbour Village Resort | Sturgeon Bay | 920-743-0274 | 46 | |
| Hayward KOA Holiday | Hayward | 715-634-2331 | 10 | |
| Heaven's Up North Campground | Lakewood | 715-276-6556 | 15 | |
| Hi Pines Campground | Eagle River | 715-479-9124 | 14 | |
| Hickory Hills Campground | Edgerton | 608-884-6327 | 58 | |
| , ,, | Oshkosh | 920-235-8076 | 45 | |
| lickory Oaks Campground | | | | |
| litts Wildwood Resort | Chetek | 715-924-3259 | 8 | |
| Hixton/Alma Center KOA | Alma Center | 715-964-2508 | 7 | |
| loeft's Resort & Campground, Inc. | Cascade | 262-626-2221 | 41 | |
| loliday Shores Campground & Resort, Inc | Wisconsin Dells | 608-254-2717 | 39 | |
| Holly Wood Hill Campground & RV | Crandon | 715-212-3308 | 14 | |
| HTR Door County Campground & RV Resort | Egg Harbor | 920-868-3278 | 41 | |
| Hucklberry Acres Campgrounds | New London | 920-982-4628 | 45 | |
| Hy-Land Court RV Park & Campground | Ellison Bay | 920-854-4850 | 42 | |
| | 1 1 1 | 1 1 1 1 1 | Т | |
| ndian Shores RV Resort & Campground | Woodruff | 715-356-5552 | 17 | |
| ndian Trails Campground | Pardeeville | 608-429-3244 | 31 | |
| | lola | 715-445-3489 | 43 | _ |
| ola Pines Campground, Inc. | | | | |
| 1 1 1 1 1 | 1 1 1 | ו ו ו ו | J | |
| tattaakan a Dania Wannan a | W | (00 370 3000 | | |
| ellystone Park Warrens | Warrens | 608-378-2000 | 53 | |
| K K K K K K | K K K | K K K K | K | |
| K K K K K K K Kalbus Country Harbor, Inc. | K K K Oshkosh | K K K K 920-426-0062 | K 45 | |
| K K K K K K K Kalbus Country Harbor, Inc. Kewaunee RV & Campground, LLC | K K K Oshkosh Kewaunee | K K K K | K | |
| K K K K K K K Kalbus Country Harbor, Inc. Kewaunee RV & Campground, LLC | K K K Oshkosh | K K K K 920-426-0062 | K 45 | |
| K K K K K K K Kalbus Country Harbor, Inc. Kewaunee RV & Campground, LLC Kilby Lake Campground | K K K Oshkosh Kewaunee | K K K K 920-426-0062 920-388-4851 | 45 43 | |
| K K K K K K K Kalbus Country Harbor, Inc. | K K K Oshkosh Kewaunee Montello | K K K K 920-426-0062 920-388-4851 608-297-2344 | 45 43 22 | |
| K K K K K K K Kalbus Country Harbor, Inc. Kewaunee RV & Campground, LLC Kilby Lake Campground Kinney Lake Campground L L L L L L | K K K Oshkosh Kewaunee Montello Marion | 920-426-0062 920-388-4851 608-297-2344 715-754-5900 | 45 43 22 45 | |
| K K K K K K K Kalbus Country Harbor, Inc. Kewaunee RV & Campground, LLC Kilby Lake Campground Kinney Lake Campground L L L L L L L Lake Arrowhead Campground | K K K Oshkosh Kewaunee Montello Marion L L L | K K K K 920-426-0062 920-388-4851 608-297-2344 715-754-5900 L L L L | 45 43 22 45 L | |
| K K K K K K K Kalbus Country Harbor, Inc. Kewaunee RV & Campground, LLC Kilby Lake Campground Kinney Lake Campground L L L L L L Lake Arrowhead Campground Lake Chippewa Campground | K K K Oshkosh Kewaunee Montello Marion L L L Montello Hayward | K K K K 920-426-0062 920-388-4851 608-297-2344 715-754-5900 L L L 920-295-3000 715-462-3672 | 45 43 22 45 L 22 | |
| K K K K K K K Kalbus Country Harbor, Inc. Kewaunee RV & Campground, LLC Kilby Lake Campground Kinney Lake Campground L L L L L L L Lake Arrowhead Campground Lake Chippewa Campground Lake Du Bay Shores Campground | K K K Oshkosh Kewaunee Montello Marion L L L Montello Hayward Mosinee | K K K K 920-426-0062 920-388-4851 608-297-2344 715-754-5900 L L L 920-295-3000 715-462-3672 715-457-2484 | 45 43 22 45 L 22 11 30 | |
| K K K K K K K Kalbus Country Harbor, Inc. Kewaunee RV & Campground, LLC Kilby Lake Campground Kinney Lake Campground L L L L L L L Lake Arrowhead Campground Lake Chippewa Campground Lake Du Bay Shores Campground Lake George Campsite | K K K Oshkosh Kewaunee Montello Marion L L L Montello Hayward Mosinee Rhinelander | K K K K 920-426-0062 920-388-4851 608-297-2344 715-754-5900 L L L 920-295-3000 715-462-3672 715-457-2484 715-362-6152 | 45 43 22 45 L 22 11 30 | |
| K K K K K K K Kalbus Country Harbor, Inc. (ewaunee RV & Campground, LLC (ilby Lake Campground Cinney Lake Campground L L L L L L L L Lake Arrowhead Campground Lake Chippewa Campground Lake Du Bay Shores Campground Lake George Campsite Lake Lenwood Beach and Campground | K K K Oshkosh Kewaunee Montello Marion L L L Montello Hayward Mosinee Rhinelander West Bend | K K K K 920-426-0062 920-388-4851 608-297-2344 715-754-5900 L L L 920-295-3000 715-462-3672 715-457-2484 715-362-6152 262-334-1335 | 45 43 22 45 L 22 11 30 16 | |
| K K K K K K K Kalbus Country Harbor, Inc. (ewaunee RV & Campground, LLC (ilby Lake Campground Cinney Lake Campground L L L L L L L L L Lake Arrowhead Campground Lake Chippewa Campground Lake Du Bay Shores Campground Lake George Campsite Lake Lenwood Beach and Campground Lake of the Woods Campground | K K K Oshkosh Kewaunee Montello Marion L L L Montello Hayward Mosinee Rhinelander West Bend Wautoma | K K K K 920-426-0062 920-388-4851 608-297-2344 715-754-5900 L L L 920-295-3000 715-462-3672 715-457-2484 715-362-6152 262-334-1335 920-787-3601 | 45 43 22 45 L 22 11 30 16 63 49 | |
| K K K K K K K Kalbus Country Harbor, Inc. (ewaunee RV & Campground, LLC (ilby Lake Campground L L L L L L L L L Lake Arrowhead Campground Lake Chippewa Campground Lake Du Bay Shores Campground Lake George Campsite Lake Lenwood Beach and Campground Lake of the Woods Campground | K K K Oshkosh Kewaunee Montello Marion L L L Montello Hayward Mosinee Rhinelander West Bend Wautoma Trempealeau | K K K K 920-426-0062 920-388-4851 608-297-2344 715-754-5900 L L L 920-295-3000 715-462-3672 715-457-2484 715-362-6152 262-334-1335 920-787-3601 715-831-8003 | 45 43 22 45 L 22 11 30 16 63 49 53 | |
| K K K K K K K K Kalbus Country Harbor, Inc. (ewaunee RV & Campground, LLC (iilby Lake Campground Cinney Lake Campground L L L L L L L L L L L L L L L L L L L | K K K Oshkosh Kewaunee Montello Marion L L L Montello Hayward Mosinee Rhinelander West Bend Wautoma Trempealeau Poynette | K K K K 920-426-0062 920-388-4851 608-297-2344 715-754-5900 L L L 920-295-3000 715-462-3672 715-457-2484 715-362-6152 262-334-1335 920-787-3601 715-831-8003 608-635-0348 | 45 43 22 45 L 22 11 30 16 63 49 53 37 | |
| K K K K K K K K Kalbus Country Harbor, Inc. (ewaunee RV & Campground, LLC (iilby Lake Campground Cinney Lake Campground L L L L L L L L L L L L L L L L L L L | K K K Oshkosh Kewaunee Montello Marion L L L Montello Hayward Mosinee Rhinelander West Bend Wautoma Trempealeau | K K K K 920-426-0062 920-388-4851 608-297-2344 715-754-5900 L L L 920-295-3000 715-462-3672 715-457-2484 715-362-6152 262-334-1335 920-787-3601 715-831-8003 | 45 43 22 45 L 22 11 30 16 63 49 53 | |
| K K K K K K K Kalbus Country Harbor, Inc. (ewaunee RV & Campground, LLC (iilby Lake Campground Cinney Lake Campground Lake Campground Lake Arrowhead Campground Lake Chippewa Campground Lake Du Bay Shores Campground Lake George Campsite Lake Lenwood Beach and Campground Lake of the Woods Campground Lake Road Campground Lake Road Campground Lake Road Campground | K K K Oshkosh Kewaunee Montello Marion L L L Montello Hayward Mosinee Rhinelander West Bend Wautoma Trempealeau Poynette | K K K K 920-426-0062 920-388-4851 608-297-2344 715-754-5900 L L L 920-295-3000 715-462-3672 715-457-2484 715-362-6152 262-334-1335 920-787-3601 715-831-8003 608-635-0348 | 45 43 22 45 L 22 11 30 16 63 49 53 37 | |
| K K K K K K K Kalbus Country Harbor, Inc. (ewaunee RV & Campground, LLC (iilby Lake Campground Cinney Lake Campground Lake Campground Lake Arrowhead Campground Lake Chippewa Campground Lake Du Bay Shores Campground Lake George Campsite Lake Lenwood Beach and Campground Lake of the Woods Campground Lake Road Campground Lake Wisconsin Campground Lake Wisconsin Campground Lake Wasconsin Campground Lake Wasconsin Campground Lakeland RV Campground | K K K Oshkosh Kewaunee Montello Marion L L L Montello Hayward Mosinee Rhinelander West Bend Wautoma Trempealeau Poynette Milton | K K K K 920-426-0062 920-388-4851 608-297-2344 715-754-5900 L L L 920-295-3000 715-462-3672 715-457-2484 715-362-6152 262-334-1335 920-787-3601 715-831-8003 608-635-0348 608-868-4700 | 45 43 22 45 L 22 11 30 16 63 49 53 37 62 | |
| K K K K K K K K K K K K K K K K K K K | K K K Oshkosh Kewaunee Montello Marion L L L Montello Hayward Mosinee Rhinelander West Bend Wautoma Trempealeau Poynette Milton Montello | K K K K | 45 43 22 45 L 22 11 30 16 63 49 53 37 62 25 | |
| K K K K K K K K Kalbus Country Harbor, Inc. (ewaunee RV & Campground, LLC (iilby Lake Campground (inney Lake Campground L L L L L L L L L L L L L L L L L L L | K K K Oshkosh Kewaunee Montello Marion L L L Montello Hayward Mosinee Rhinelander West Bend Wautoma Trempealeau Poynette Milton Montello Nekoosa | K K K K | 45 43 22 45 L 22 11 30 16 63 49 53 37 62 25 30 | |
| K K K K K K K K K K K K K K K K K K K | K K K Oshkosh Kewaunee Montello Marion L L L Montello Hayward Mosinee Rhinelander West Bend Wautoma Trempealeau Poynette Milton Montello Nekoosa | K K K K | 45 43 22 45 L 22 11 30 16 63 49 53 37 62 25 30 | |
| K K K K K K K K K K K K K K K K K K K | K K K Oshkosh Kewaunee Montello Marion L L L Montello Hayward Mosinee Rhinelander West Bend Wautoma Trempealeau Poynette Milton Montello Nekoosa Chilton | K K K K | 45 43 22 45 L 22 11 30 16 63 49 53 37 62 25 30 41 | |
| K K K K K K K K K K K K K K K K K K K | K K K Oshkosh Kewaunee Montello Marion L L L Montello Hayward Mosinee Rhinelander West Bend Wautoma Trempealeau Poynette Milton Montello Nekoosa Chilton | K K K K | 45 43 22 45 11 30 63 49 53 37 62 25 30 41 | |
| K K K K K K K K Kalbus Country Harbor, Inc. (ewaunee RV & Campground, LLC (iliby Lake Campground L L L L L L L L L L L L L L L L L L L | K K K Oshkosh Kewaunee Montello Marion L L L Montello Hayward Mosinee Rhinelander West Bend Wautoma Trempealeau Poynette Milton Montello Nekoosa Chilton Webster Sparta Pickerel | K K K K | 45 43 22 45 11 30 16 63 49 53 37 62 25 30 41 13 53 15 | |
| K K K K K K K K Kalbus Country Harbor, Inc. Gewaunee RV & Campground, LLC Gilby Lake Campground Ginney Lake Campground L L L L L L L L L Lake Arrowhead Campground Lake Arrowhead Campground Lake Du Bay Shores Campground Lake George Campsite Lake Lenwood Beach and Campground Lake Arrowhead Campground Lake George Campsite Lake George Campsite Lake Chipground Lake George Campsite Lake Fire Campground Lakeside Campground Lakeside Campground Lakeside Fire Campground & Waterpark Lakeview RV Park & Cabins Land O' Lakes Lazy Bear Campground Lily River RV & Cabins LLC Lincolnwood Resort | K K K Oshkosh Kewaunee Montello Marion L L L Montello Hayward Mosinee Rhinelander West Bend Wautoma Trempealeau Poynette Milton Montello Nekoosa Chilton Webster Sparta Pickerel Birchwood | K K K K | 45 445 445 45 45 45 11 30 16 63 49 53 37 62 25 30 41 13 53 15 10 | |
| K K K K K K K K Kalbus Country Harbor, Inc. Kewaunee RV & Campground, LLC Kilby Lake Campground Kinney Lake Campground Lake Campground Lake Arrowhead Campground Lake Bus Shores Campground Lake Du Bay Shores Campground Lake George Campsite Lake Lenwood Beach and Campground Lake George Campsite Lake Lenwood Beach and Campground Lake Misconsin Campground Lake Wisconsin Campground Lakewiew RV Campground Lakeside Campground Lakeside Campground Lakeside Fire Campground Lakeview RV Park & Cabins Land O' Lakes Lazy Bear Campground Lily River RV & Cabins LLC Lincolnwood Resort Little Creek Family Campground | K K K Oshkosh Kewaunee Montello Marion L L L Montello Hayward Mosinee Rhinelander West Bend Wautoma Trempealeau Poynette Milton Montello Nekoosa Chilton Webster Sparta Pickerel Birchwood Fairchild | K K K K | 45 445 445 445 45 45 111 30 663 49 53 37 62 25 30 41 13 53 15 10 10 | |
| K K K K K K K K K K K K K K K K K K K | K K K Oshkosh Kewaunee Montello Marion L L L Montello Hayward Mosinee Rhinelander West Bend Wautoma Trempealeau Poynette Milton Montello Nekoosa Chilton Webster Sparta Pickerel Birchwood Fairchild | K K K K | 45 445 445 45 45 45 11 30 63 49 53 37 62 25 30 41 13 53 15 10 10 12 | |
| K K K K K K K K K K K K K K K K K K K | K K K Oshkosh Kewaunee Montello Marion L L L Montello Hayward Mosinee Rhinelander West Bend Wautoma Trempealeau Poynette Milton Montello Nekoosa Chilton Webster Sparta Pickerel Birchwood Fairchild Trego Black River Falls | K K K K | 45 445 445 45 45 45 111 30 663 49 53 37 62 25 30 41 13 53 15 10 10 12 8 | |
| K K K K K K K K K K K K K K K K K K K | K K K Oshkosh Kewaunee Montello Marion L L L Montello Hayward Mosinee Rhinelander West Bend Wautoma Trempealeau Poynette Milton Montello Nekoosa Chilton Webster Sparta Pickerel Birchwood Fairchild | K K K K | 45 445 445 45 45 45 111 30 663 49 53 37 62 25 30 41 13 53 15 10 10 10 12 | |
| K K K K K K K K K K K K K K K K K K K | K K K Oshkosh Kewaunee Montello Marion L L L Montello Hayward Mosinee Rhinelander West Bend Wautoma Trempealeau Poynette Milton Montello Nekoosa Chilton Webster Sparta Pickerel Birchwood Fairchild Trego Black River Falls St. Germain | K K K K | 45 445 445 45 45 45 111 30 663 49 53 37 62 25 30 41 13 53 15 10 10 12 8 | |
| K K K K K K K K Calbus Country Harbor, Inc. Cewaunee RV & Campground, LLC Ciliby Lake Campground Cinney Lake Campground L L L L L L L L L Lake Arrowhead Campground Lake Chippewa Campground Lake Chippewa Campground Lake Du Bay Shores Campground Lake George Campsite Loge Cabin Resort & Campground Loge Cabin Resort & Campground Loge Campsite Loge Campsite Little Creek Family Campground Loge Cabin Resort & Campground Loge Campsite Loge Campsite Little Creek Family Campground Loge Campsite Loge Campsite Loge Campsite Loge Campsite Loge Campsite Lake | K K K Oshkosh Kewaunee Montello Marion L L L Montello Hayward Mosinee Rhinelander West Bend Wautoma Trempealeau Poynette Milton Montello Nekoosa Chilton Webster Sparta Pickerel Birchwood Fairchild Trego Black River Falls St. Germain | K K K K | 45 445 445 445 45 45 46 47 49 49 49 49 49 49 49 40 41 13 53 15 10 10 10 11 22 48 49 49 49 49 49 40 40 40 40 40 40 40 40 40 40 40 40 40 | |
| K K K K K K K K Calbus Country Harbor, Inc. Cewaunee RV & Campground, LLC Ciliby Lake Campground Cinney Lake Campground L L L L L L L L Lake Arrowhead Campground Lake Chippewa Campground Lake Chippewa Campground Lake Du Bay Shores Campground Lake George Campsite Lake Herwood Beach and Campground Lake George Campsite Lake Arrowhead Campground Lake George Campsite Lake George Campground Lake George Campground Lake Road Campground Lake Road Campground Lakeside Campground Lakeside Campground Lakeside Campground Lakeview RV Park & Cabins Land O' Lakes Lazy Bear Campground Lily River RV & Cabins LLC Lincolnwood Resort Little Creek Family Campground Log Cabin Resort & Campground Log Cabin Resort & Campground Lynn Ann's Campground M M M M M M M M M M Maple Bear Campground | K K K Oshkosh Kewaunee Montello Marion L L L Montello Hayward Mosinee Rhinelander West Bend Wautoma Trempealeau Poynette Milton Montello Nekoosa Chilton Webster Sparta Pickerel Birchwood Fairchild Trego Black River Falls St. Germain M M I | K K K K | 45 45 45 45 45 45 47 47 48 48 49 49 49 40 41 41 41 41 41 41 41 41 41 41 41 41 41 | |
| K K K K K K K Calbus Country Harbor, Inc. Cewaunee RV & Campground, LLC Ciliby Lake Campground Cinney Lake Campground L L L L L L L L Lake Arrowhead Campground Lake Chippewa Campground Lake Du Bay Shores Campground Lake George Campsite Lake He Woods Campground Lake George Campsite Lake Arrowhead Campground Lake George Campsite Lake Chippewa Campground Lake George Campsite Lake George Campground Lake George Campground Lake George Campground Lake Road Campground Lake Road Campground Lakeside Campground Lakeside Campground Lakeside Fire Campground Lakeview RV Park & Cabins Land O' Lakes Lazy Bear Campground Lily River RV & Cabins LLC Lincolnwood Resort Little Creek Family Campground Log Cabin Resort & Campground Lost Falls Campground Lynn Ann's Campground Lynn Ann's Campground | K K K Oshkosh Kewaunee Montello Marion L L L Montello Hayward Mosinee Rhinelander West Bend Wautoma Trempealeau Poynette Milton Montello Nekoosa Chilton Webster Sparta Pickerel Birchwood Fairchild Trego Black River Falls St. Germain M M M | K K K K 920-426-0062 920-388-4851 608-297-2344 715-754-5900 L L L L 920-295-3000 715-462-3672 715-457-2484 715-362-6152 262-334-1335 920-787-3601 715-831-8003 608-635-0348 608-868-4700 920-295-3000 715-886-3871 920-439-1495 715-204-4043 608-269-6400 920-655-1976 715-354-3533 715-533-8594 715-635-2959 715-284-7133 715-542-3456 M M M M 715-453-5103 | 45 45 45 45 45 45 47 47 48 48 49 49 49 40 41 41 41 41 41 41 41 41 41 41 41 41 41 | |

REGION IDENTIFICATION NUMBER

| | | | -9 | -9 | |
|--|---|---|---|---|---|
| Merry Mac's Campground | Merrimac | 608-493-2367 | 22 | 3 | Split Ridge Campgrou |
| Milton KOA/Hidden Valley Resort | Milton | 608-868-4141 | 62 | 6 | Spur of the Moment R |
| Mississppi Bend Campground | Milton | 641-990-3164 | 59 | | St. Joseph Resort |
| Moon Lake Resort | Clayton | | | | Stand Rock Campgrou |
| Moonlite Trails Campground, LLC | Necedah | 608-565-6936 | 30 | 3 | Stones Throw Glampin |
| Moose Ear Resort | Chetek | | 8 | | Stoney Creek RV Resor |
| N N N N N N | N N N | N N N N | N | | |
| | White Lake | | | | Summer Hideaway RV |
| 9 Mile All Sport Resort | | 715-484-8908 | 17 | | Summit Lake Campgro |
| Nature's Touch Campground RV Park | Wisconsin Dells | 608-253-3122 | 39 | | Syren RV Resort |
| Neshonoc Camping Resort | West Salem | 608-786-1792 | 53 | 5 | <u> </u> |
| Noquebay Resort | Crivitz | | 14 | 2 | The Green's Green Acre |
| Northern Detour | Dresser | | | | The R Campground |
| 0 0 0 0 0 0 | 0 0 0 | 0 0 0 0 | 0 | | The Timbers Court |
| O'Neil Creek Campground | Chippewa Falls | 715-723-6581 | 8 | 1 | Tilleda Falls Campgrou |
| Oak Ridge Inn & Campground | Webb Lake | 715-710-2267 | 13 | 1 | Timber Trail Campgrou |
| Oakdale KOA | 0akdale | 608-372-5622 | 53 | 5 | |
| Oakwood | Wild Rose | 920-622-4361 | 50 | 4 | Top O' the Morn Resort |
| Oasis Campground & Waterpark | Hancock | 715-249-3322 | 20 | 3 | Tranquil Timbers Cam |
| | | | | | Treeland Farm RV Park |
| On The Rocks Family Kampground | Gresham | 715-787-3632 | 43 | 4 | Trempy Outdoor RV Pa |
| Ox Creek Resort | Montello | 608-589-5390 | 25 | 3 | Tunnel Trail Campgrou |
| PPPPPP | | P P P | Р | | V V V |
| Paradise Pines Resort | Osseo | 715-597-2356 | 11 | 1 | Vista Royalle Campgro |
| Patricia Lake Campground | Minocqua | 715-356-3198 | 15 | 2 | W W W |
| Pelican Lake Campground | Pelican Lake | 715-487-4600 | 15 | 2 | |
| Peshtigo River Campground, LLC | Crivitz | 715-854-2986 | 14 | 2 | Wagon Trail Campgrou |
| Pettibone RV Park & Campground | La Crosse | 608-782-5858 | 51 | 5 | Washington Island Car |
| Pine Cove | New Lisbon | 608-562-2110 | 31 | | Waupaca S'more Fun C |
| Pine Grove Campground, LLC | Shawano | 715-787-4555 | 45 | 4 | Weaver's Resort & Cam |
| Pine Harbor Campground | Chippewa Falls | 715-723-9865 | 8 | 1 | Webb Lake Resort |
| | | | | | Western Woods Campo |
| Pineland Camping Park | Big Flats | 608-564-7818 | 20 | 3 | Whiskey Creek Campg |
| Plymouth Rock Camping Resort | Plymouth | 920-892-4252 | 45 | 4 | Whiskey Creek Family |
| Pride of America Camping Resort | Pardeeville | 800-236-6395 | 31 | 3 | Whispering Pines |
| Punch Lake Campground | Arbor Vitae | 715-892-3318 | 13 | 2 | |
| RRRRRR | R R R | R R R R | R | | Whistle Stop Campgro |
| Red Barn Campground | Shell Lake | 608-592-2128 | 12 | 1 | Whitetail Bluff Camp & |
| Ridgewood On The River | Plover | 715-344-8750 | 31 | 3 | Whitetail Ridge Campgroun |
| River Bay Premier Camping Resort | Wisconsin Dells | 608-254-7193 | 22 | 3 | Wild West Campgroun |
| River Bend RV Resort | Watertown | 920-261-7505 | 63 | 6 | Wilderness Campgrou |
| River's Edge Apple River Campground | New Richmond | 715-247-3305 | 12 | 1 | Wildlife Campgrounds |
| River's Edge Campground | Birchwood | 715-354-7108 | 8 | 1 | Wildman Adventure R |
| River's Edge Campground | Stevens Point | 715-344-8058 | 37 | | Wildwood Campgroun |
| | Bloomer | | 8 | 1 | Wilson Lake Campgrou |
| Rock Lake Lodge & Campground | | 715-568-4370 | | | Winding River Campgr |
| Rocky Rips Campground | White Lake | 715-350-1411 | 17 | 2 | |
| Rose's Enchanted Forest Campground, LLC | Wild Rose | 920-622-3500 | 50 | 4 | Wisconsin Riverside Re |
| Royal Oaks Legendary Lodging | Waupaca | 920-750-0694 | 49 | 4 | Wishing Well RV Resort |
| Rustic Barn Campground & RV Park | Kieler | 608-568-7797 | 51 | 5 | WTA Campground (forma |
| Rustic Ridge Resort | | | | | Wolf River Campgroun |
| | Friendship | 608-339-6300 | 20 | 3 | won kiver campgroun |
| Rustic Timbers Door County Camping | Friendship Egg Harbor | 608-339-6300 920-868-9861 | | 3 | Y Y Y Y |
| | | | 20 | 4 | |
| Rustic Timbers Door County Camping | Egg Harbor | 920-868-9861 715-942-2863 | 20 41 49 | | Y Y Y Y Yellowstone Lake Chal |
| Rustic Timbers Door County Camping Rustic Woods S S S S S S S S | Egg Harbor Waupaca S S S | 920-868-9861 715-942-2863 S S S S | 20 41 49 S | 4 | Y Y Y Y Yellowstone Lake Chal Yogi Bear's Jellystone |
| Rustic Timbers Door County Camping Rustic Woods S S S S S S S S Sand Haven Campground | Egg Harbor Waupaca S S S New Auburn | 920-868-9861 715-942-2863 S S S S 715-967-2067 | 20 41 49 5 11 | 4 | Y Y Y Y Yellowstone Lake Chal Yogi Bear's Jellystone |
| Rustic Timbers Door County Camping Rustic Woods S S S S S S S Sand Haven Campground Scenic Ridge Campground | Egg Harbor Waupaca S S S New Auburn Whitewater | 920-868-9861 715-942-2863 S S S S 715-967-2067 608-883-2920 | 20 41 49 5 11 63 | 1 6 | Y Y Y Y Yellowstone Lake Chal Yogi Bear's Jellystone I Yogi Bear's Jellystone I |
| Rustic Timbers Door County Camping Rustic Woods S S S S S S S Sand Haven Campground Scenic Ridge Campground Shangri-La Campground | Egg Harbor Waupaca S S S New Auburn Whitewater Lyndon Station | 920-868-9861 715-942-2863 S S S S 715-967-2067 608-883-2920 608-408-0898 | 20 41 49 5 11 63 22 | 1 6 3 | Y Y Y Y Yellowstone Lake Chal Yogi Bear's Jellystone |
| Rustic Timbers Door County Camping Rustic Woods S S S S S S Sand Haven Campground Scenic Ridge Campground Shangri-La Campground Sheps Northshore | Egg Harbor Waupaca S S S New Auburn Whitewater Lyndon Station New Auburn | 920-868-9861 715-942-2863 S S S S 715-967-2067 608-883-2920 608-408-0898 715-868-2504 | 20 41 49 5 11 63 22 11 | 1 6 3 | Y Y Y Y Yellowstone Lake Chal Yogi Bear's Jellystone I Yogi Bear's Jellystone I Yogi Bear's Jellystone Park C Yukon Trails Camping I |
| Rustic Timbers Door County Camping Rustic Woods S S S S S S S Sand Haven Campground Scenic Ridge Campground Shangri-La Campground | Egg Harbor Waupaca S S S New Auburn Whitewater Lyndon Station | 920-868-9861 715-942-2863 S S S S 715-967-2067 608-883-2920 608-408-0898 | 20 41 49 5 11 63 22 | 1 6 3 | Y Y Y Y Yellowstone Lake Chal Yogi Bear's Jellystone I Yogi Bear's Jellystone I Yogi Bear's Jellystone Park C Yukon Trails Camping I |
| Rustic Timbers Door County Camping Rustic Woods S S S S S S Sand Haven Campground Scenic Ridge Campground Shangri-La Campground Sheps Northshore | Egg Harbor Waupaca S S S New Auburn Whitewater Lyndon Station New Auburn | 920-868-9861 715-942-2863 S S S S 715-967-2067 608-883-2920 608-408-0898 715-868-2504 | 20 41 49 5 11 63 22 11 | 1 6 3 | Y Y Y Y Yellowstone Lake Chal Yogi Bear's Jellystone I Yogi Bear's Jellystone I Yogi Bear's Jellystone Park C Yukon Trails Camping I |
| Rustic Timbers Door County Camping Rustic Woods S S S S S S Sand Haven Campground Scenic Ridge Campground Shangri-La Campground Sheps Northshore Sherwood Forest Camping & R.V. Park | Egg Harbor Waupaca S S S New Auburn Whitewater Lyndon Station New Auburn Wisconsin Dells | 920-868-9861 715-942-2863 S S S S 715-967-2067 608-883-2920 608-408-0898 715-868-2504 608-254-7080 | 20 41 49 \$ 11 63 22 11 39 | 1 6 3 1 3 | Y Y Y Yellowstone Lake Chal Yogi Bear's Jellystone Yogi Bear's Jellystone of Yogi Bear's Jellystone Park O Yukon Trails Camping of Yukon Trails Camping of Indian Head C Northwoods |
| Rustic Timbers Door County Camping Rustic Woods S S S S S S Sand Haven Campground Scenic Ridge Campground Shangri-La Campground Sheps Northshore Sherwood Forest Camping & R.V. Park Silver Cliff Camp | Egg Harbor Waupaca S S S New Auburn Whitewater Lyndon Station New Auburn Wisconsin Dells Silver Cliff | 920-868-9861 715-942-2863 S S S S 715-967-2067 608-883-2920 608-408-0898 715-868-2504 608-254-7080 262-366-1376 | 20 41 49 5 11 63 22 11 39 | 1 6 3 1 3 2 | Y Y Y Yellowstone Lake Chal Yogi Bear's Jellystone I Yogi Bear's Jellystone Park C Yukon Trails Camping I Indian Head C Northwoods Central Wison East Wisconsin |
| Rustic Timbers Door County Camping Rustic Woods S S S S S S S Sand Haven Campground Scenic Ridge Campground Shangri-La Campground Sheps Northshore Sherwood Forest Camping & R.V. Park Silver Cliff Camp Silver Springs Campground, LLC Sisko's Pine Point Resort | Egg Harbor Waupaca S S S New Auburn Whitewater Lyndon Station New Auburn Wisconsin Dells Silver Cliff Rio Hayward | 920-868-9861 715-942-2863 S S S S 715-967-2067 608-883-2920 608-408-0898 715-868-2504 608-254-7080 262-366-1376 920-992-3537 715-462-3700 | 20 41 49 5 11 63 22 11 39 16 37 | 1 6 3 1 3 2 3 | Y Y Y Yellowstone Lake Chal Yogi Bear's Jellystone Yogi Bear's Jellystone Park C Yukon Trails Camping S Alphabetical L Indian Head C Northwoods Central Wisconsir Hidden Valley |
| Rustic Timbers Door County Camping Rustic Woods S S S S S S S Sand Haven Campground Scenic Ridge Campground Shangri-La Campground Sheps Northshore Sherwood Forest Camping & R.V. Park Silver Cliff Camp Silver Springs Campground, LLC Sisko's Pine Point Resort Skillet Creek Campground | Egg Harbor Waupaca S S S New Auburn Whitewater Lyndon Station New Auburn Wisconsin Dells Silver Cliff Rio Hayward Baraboo | 920-868-9861 715-942-2863 S S S S 715-967-2067 608-883-2920 608-408-0898 715-868-2504 608-254-7080 262-366-1376 920-992-3537 715-462-3700 608-356-4877 | 20 41 49 5 11 63 22 11 39 16 37 11 | 4 1 6 3 1 3 2 3 1 3 | Y Y Y Yellowstone Lake Chal Yogi Bear's Jellystone I Yogi Bear's Jellystone Park C Yukon Trails Camping I Indian Head C Northwoods Central Wison East Wisconsin |
| Rustic Timbers Door County Camping Rustic Woods S S S S S S S Sand Haven Campground Scenic Ridge Campground Shangri-La Campground Sheps Northshore Sherwood Forest Camping & R.V. Park Silver Cliff Camp Silver Springs Campground, LLC Sisko's Pine Point Resort Skillet Creek Campground Sky High Camping Resort | Egg Harbor Waupaca S S S New Auburn Whitewater Lyndon Station New Auburn Wisconsin Dells Silver Cliff Rio Hayward Baraboo Portage | 920-868-9861 715-942-2863 S S S S 715-967-2067 608-883-2920 608-408-0898 715-868-2504 608-254-7080 262-366-1376 920-992-3537 715-462-3700 608-356-4877 608-742-2572 | 20 41 49 5 11 63 22 11 39 16 37 11 20 37 | 1 6 3 1 3 2 3 1 3 3 3 | Y Y Y Yellowstone Lake Chal Yogi Bear's Jellystone Yogi Bear's Jellystone Park C Yukon Trails Camping S Alphabetical L Indian Head C Northwoods Central Wisconsir Hidden Valley |
| Rustic Timbers Door County Camping Rustic Woods S S S S S S S Sand Haven Campground Scenic Ridge Campground Shangri-La Campground Sheps Northshore Sherwood Forest Camping & R.V. Park Silver Cliff Camp Silver Springs Campground, LLC Sisko's Pine Point Resort Skillet Creek Campground Sky High Camping Resort Sleepy Dragon Campground | Egg Harbor Waupaca S S S New Auburn Whitewater Lyndon Station New Auburn Wisconsin Dells Silver Cliff Rio Hayward Baraboo Portage Rio | 920-868-9861 715-942-2863 S S S S 715-967-2067 608-883-2920 608-408-0898 715-868-2504 608-254-7080 262-366-1376 920-992-3537 715-462-3700 608-356-4877 608-742-2572 920-992-5157 | 20 41 49 5 11 63 22 11 39 16 37 11 20 37 | 1 6 3 1 3 2 3 1 3 3 3 3 3 | Y Y Y Yellowstone Lake Chal Yogi Bear's Jellystone Yogi Bear's Jellystone Park C Yukon Trails Camping S Alphabetical L Indian Head C Northwoods Central Wisconsir Hidden Valley |
| Rustic Timbers Door County Camping Rustic Woods S S S S S S S Sand Haven Campground Scenic Ridge Campground Shangri-La Campground Sheps Northshore Sherwood Forest Camping & R.V. Park Silver Cliff Camp Silver Springs Campground, LLC Sisko's Pine Point Resort Skillet Creek Campground Sky High Camping Resort Sleepy Dragon Campground Sleepy Hollow Campground | Egg Harbor Waupaca S S S New Auburn Whitewater Lyndon Station New Auburn Wisconsin Dells Silver Cliff Rio Hayward Baraboo Portage Rio Fountain City | 920-868-9861 715-942-2863 S S S S 715-967-2067 608-883-2920 608-408-0898 715-868-2504 608-254-7080 262-366-1376 920-992-3537 715-462-3700 608-356-4877 608-742-2572 920-992-5157 608-687-8351 | 20 41 49 5 11 63 22 11 39 16 37 11 20 37 51 | 1 6 3 1 3 2 3 1 3 3 3 | Y Y Y Yellowstone Lake Chal Yogi Bear's Jellystone Yogi Bear's Jellystone Park C Yukon Trails Camping S Alphabetical L Indian Head C Northwoods Central Wisconsir Hidden Valley |
| Rustic Timbers Door County Camping Rustic Woods S S S S S S S Sand Haven Campground Scenic Ridge Campground Shangri-La Campground Sheps Northshore Sherwood Forest Camping & R.V. Park Silver Cliff Camp Silver Springs Campground, LLC Sisko's Pine Point Resort Skillet Creek Campground Sky High Camping Resort Sleepy Dragon Campground Sleepy Hollow Campground Sleepy Hollow Farm Campground | Egg Harbor Waupaca S S S New Auburn Whitewater Lyndon Station New Auburn Wisconsin Dells Silver Cliff Rio Hayward Baraboo Portage Rio Fountain City Oshkosh | 920-868-9861 715-942-2863 S S S S 715-967-2067 608-883-2920 608-408-0898 715-868-2504 608-254-7080 262-366-1376 920-992-3537 715-462-3700 608-356-4877 608-742-2572 920-992-5157 608-687-8351 920-509-0032 | 20 41 49 5 11 63 22 11 39 16 37 11 20 37 51 45 | 1 6 3 1 3 2 3 1 1 3 3 3 3 5 5 | Y Y Y Yellowstone Lake Chal Yogi Bear's Jellystone Yogi Bear's Jellystone Park C Yukon Trails Camping S Alphabetical L Indian Head C Northwoods Central Wisconsir Hidden Valley |
| Rustic Timbers Door County Camping Rustic Woods S S S S S S S Sand Haven Campground Scenic Ridge Campground Shangri-La Campground Sheps Northshore Sherwood Forest Camping & R.V. Park Silver Cliff Camp Silver Springs Campground, LLC Sisko's Pine Point Resort Skillet Creek Campground Sky High Camping Resort Sleepy Dragon Campground Sleepy Hollow Campground Snokey Hollow Campground | Egg Harbor Waupaca S S S New Auburn Whitewater Lyndon Station New Auburn Wisconsin Dells Silver Cliff Rio Hayward Baraboo Portage Rio Fountain City Oshkosh | 920-868-9861 715-942-2863 S S S S 715-967-2067 608-883-2920 608-408-0898 715-868-2504 608-254-7080 262-366-1376 920-992-3537 715-462-3700 608-356-4877 608-742-2572 920-992-5157 608-687-8351 920-509-0032 608-635-4806 | 20 41 49 5 11 63 22 11 39 16 37 11 20 37 51 45 22 | 1 6 6 3 1 1 3 2 2 3 3 1 1 3 3 3 3 5 5 5 3 | Y Y Y Yellowstone Lake Chal Yogi Bear's Jellystone Yogi Bear's Jellystone Park C Yukon Trails Camping S Alphabetical L Indian Head C Northwoods Central Wisconsir Hidden Valley |
| Rustic Timbers Door County Camping Rustic Woods S S S S S S S Sand Haven Campground Scenic Ridge Campground Shangri-La Campground Sheps Northshore Sherwood Forest Camping & R.V. Park Silver Cliff Camp Silver Springs Campground, LLC Sisko's Pine Point Resort Skillet Creek Campground Sky High Camping Resort Sleepy Dragon Campground Sleepy Hollow Campground Sleepy Hollow Farm Campground | Egg Harbor Waupaca S S S New Auburn Whitewater Lyndon Station New Auburn Wisconsin Dells Silver Cliff Rio Hayward Baraboo Portage Rio Fountain City Oshkosh | 920-868-9861 715-942-2863 S S S S 715-967-2067 608-883-2920 608-408-0898 715-868-2504 608-254-7080 262-366-1376 920-992-3537 715-462-3700 608-356-4877 608-742-2572 920-992-5157 608-687-8351 920-509-0032 | 20 41 49 5 11 63 22 11 39 16 37 11 20 37 51 45 | 1 6 3 1 3 2 3 1 1 3 3 3 3 5 5 | Y Y Y Yellowstone Lake Chal Yogi Bear's Jellystone Yogi Bear's Jellystone Park C Yukon Trails Camping S Alphabetical L Indian Head C Northwoods Central Wisconsir Hidden Valley |
| Rustic Timbers Door County Camping Rustic Woods S S S S S S S Sand Haven Campground Scenic Ridge Campground Shangri-La Campground Sheps Northshore Sherwood Forest Camping & R.V. Park Silver Cliff Camp Silver Springs Campground, LLC Sisko's Pine Point Resort Skillet Creek Campground Sky High Camping Resort Sleepy Dragon Campground Sleepy Hollow Campground Snokey Hollow Campground | Egg Harbor Waupaca S S S New Auburn Whitewater Lyndon Station New Auburn Wisconsin Dells Silver Cliff Rio Hayward Baraboo Portage Rio Fountain City Oshkosh | 920-868-9861 715-942-2863 S S S S 715-967-2067 608-883-2920 608-408-0898 715-868-2504 608-254-7080 2662-366-1376 920-992-3537 715-462-3700 608-356-4877 608-742-2572 920-992-5157 608-687-8351 920-509-0032 608-635-4806 608-883-6999 | 20 41 49 5 11 63 22 11 39 16 37 11 20 37 51 45 22 58 | 1 1 6 3 1 1 3 2 2 3 1 1 3 3 3 3 5 5 5 5 5 6 | Y Y Y Yellowstone Lake Chal Yogi Bear's Jellystone Yogi Bear's Jellystone Park C Yukon Trails Camping S Alphabetical L Indian Head C Northwoods Central Wisconsir Hidden Valley |

| Campground Name | | P | age# Re | 2g. # |
|---|------------------|-----------------------|----------|-------|
| Split Ridge Campground | Holcombe | 920-240-0352 | 11 | 1 |
| Spur of the Moment Ranch | Mountain | 715-276-3726 | 15 | 2 |
| St. Joseph Resort | Necedah | 608-565-7258 | 30 | 3 |
| Stand Rock Campground | Wisconsin Dells | 608-253-2169 | 39 | 3 |
| Stones Throw Glamping | | | | |
| Stoney Creek RV Resort | Osseo | 715-597-2102 | 11 | 1 |
| Summer Hideaway RV Campground Resort | Necedah | 608-565-3825 | 30 | 3 |
| Summit Lake Campground & RV Park | Stone Lake | 715-354-7241 | 12 | 1 |
| Syren RV Resort | Siren | 715-204-4043 | 12 | 1 |
| TTTTTT | TTTT | ттт | т | |
| The Green's Green Acres | Marinette | 715-789-2130 | 15 | 2 |
| The R Campground | Oshkosh | 920-235-8909 | 45 | 4 |
| The Timbers Court | Lake Geneva | 720 233 0707 | 7,7 | |
| | Tilleda | 715 707 4143 | 4.0 | 4 |
| Tilleda Falls Campground | | 715-787-4143 | 46 | _ |
| Timber Trail Campground | Algoma | 920-487-3707 | 40 | 4 |
| Top O' the Morn Resort & Campground | Iron River | 715-372-4546 | | |
| Tranquil Timbers Camping Resort | Sturgeon Bay | 920-743-7115 | 46 | 4 |
| Treeland Farm RV Park | Hayward | 715-462-3874 | 11 | 1 |
| Trempy Outdoor RV Park & Cmpground | Arcadia | 608-323-3515 | 7 | 1 |
| Tunnel Trail Campground | Wilton | 608-435-6829 | 53 | 5 |
| v v v v v v | v v v v | v v v | V | |
| Vista Royalle Campground | Bancroft | 715-335-6860 | 20 | 3 |
| w w w w w w | w w w | w w w | w | _ |
| Wagon Trail Campground LTD | Ellison Bay | 920-854-4818 | 42 | 4 |
| | ashington Island | 920-847-2622 | 46 | 4 |
| Waupaca S'more Fun Campground | Waupaca | 715-258-8010 | 49 | |
| Weaver's Resort & Campground | Pelican Lake | 715-487-5217 | 15 | |
| Webb Lake Resort | Webb Lake | 715-407-3217 | 13 | 1 |
| | Wisconsin Dells | | | |
| Western Woods Campground | | 608-501-7140 | 39 | 3 |
| Whiskey Creek Campground | Spooner | 715-635-2462 | 12 | 1 |
| Whiskey Creek Family RV Park | Sparta | 608-269-4796 | 53 | 5 |
| Whispering Pines | Holmen | 608-526-4956 | 51 | 5 |
| Whistle Stop Campground | Marshall | 608-655-3080 | 62 | 6 |
| Whitetail Bluff Camp & Resort, LLC | Cassville | 608-725-5577 | 51 | 5 |
| Whitetail Ridge Campground/RV Park & Backwoods Salo | oon Sarona | 715-469-3309 | 12 | 1 |
| Wild West Campground & Corral | Amherst | | | |
| Wilderness Campground | Montello | 608-297-2002 | 30 | 3 |
| Wildlife Campgrounds | Birnamwood | 715-449-3617 | 40 | 4 |
| Wildman Adventure Resort | Silver Creek | 715-757-2938 | 16 | 2 |
| Wildwood Campground | Iron River | 715-372-4072 | 11 | 1 |
| Wilson Lake Campground and Resort | Wild Rose | 920-622-3335 | 50 | 4 |
| Winding River Campground | New Lisbon | 608-562-5355 | 30 | 3 |
| Wisconsin Riverside Resort | Spring Green | 608-588-2826 | 53 | 5 |
| Wishing Well RV Resort | Fort Atkinson | 920-568-4100 | 58 | 6 |
| WTA Campground (formally Homegrounds RV Par | | 888-704-6588 | 30 | 3 |
| | New London | | | |
| Wolf River Campground | Y Y Y Y | 920-982-2458 Y Y Y | 45 V | 4 |
| | | 1 1 1 | <u> </u> | |
| Yellowstone Lake Chalet Campgrounds | Blanchardville | (00 35/ 55/ | | _ |
| Yogi Bear's Jellystone Park | Wisconsin Dells | 608-254-2568 | 39 | 3 |
| Yogi Bear's Jellystone Caledonia | Caledonia | 262-835-2565 | 58 | 6 |
| Yogi Bear's Jellystone Park Camp-Resort Door County | Sturgeon Bay | 920-743-9001 | 46 | 4 |
| Yukon Trails Camping & RV Resort | Lyndon Station | 608-666-3261 | 22 | 3 |
| Alphabetical Listing of Campgro | unds | | 4-5 | ; |

| Alphabetical Listing of Campgrounds. Indian Head County Northwoods | 4-5 |
|--|-------|
| Indian Head County | 6-13 |
| Northwoods | 13-17 |
| Central Wisonsin River Country | 17-39 |
| East Wisconsin Waters | 40-50 |
| Hidden Valleys | 50-57 |
| Southeastern Wisconsin | 58-65 |
| | |



Contact Information:
For information on circulation, advertising or suggestions:
LORI SEVERSON
N22676 US Hwy 53, P.O. Box 228, Ettrick, WI 54627
608-525-2327 • Fax: 608-525-2328

coordinator@seversonandassociates.com

Fun 'N The Sun



Houseboat Vacations on the Upper Mississippi River



Enjoy a houseboat vacation on the Mississippi River with Fun 'N the Sun houseboats! As the captain of your own houseboat, you'll enjoy the freedom of exploring the Mississippi River at your own pace. On your Fun 'N the Sun houseboat vacation you'll enjoy sandy Mississippi River beaches, historic river towns, unparalleled scenery, and excellent fishing. Our houseboats are custom built with your comfort in mind: you'll have everything you need, plus additional luxuries to make the trip even more enjoyable.

Contact Fun 'N the Sun Houseboats or visit their web site to plan your houseboat vacation today!

888-343-5670

www.funsun.com





Great River Harbor

Campground & Marina

The Great River Harbor Campground and Marina is located 3 miles south of Alma, Wisconsin, on scenic highway 35 along the banks of the Mississippi River. The campground offers a bar, restaurant, full service marina with docks, sleeping cabin rentals, RV and tent camping sites. Enjoy a nature trail, and bring your boat! The campground has a boat ramp, or you can rent a fishing boat or pontoon when you arrive! The Great River Harbor Campground is a place for family fun and relaxation.

Sites and Services: 120 Total Sites, Dump Station, Free Showers, LP Gas, Groceries, Restaurant/Bar, WiFi/Hot Spots,

Wood for Sale, Credit Cards Accepted, Full Service Marina, Gas Dock, Honda Dealer, Full Service Marine Shop,

Montego Bay Pontoon Dealer, Boutique Shop

Items to Rent: Golf Carts, Pontoons, Fishing Boats, Houseboats

Recreation: Playground, Game Room, Fishing, Bait, Boat Launch, Boat Slips, Planned Activities

W1749 River Harbor Rd, Alma, WI 54610

(608) 248-2454 • www.greatriverharbor.com









| | | 1 | |
|---|--------------|-------------|-------------|
| Welcome to INDIAN HEAD COUNTRY | Listing Page | Total Sites | See Ad Page |
| Anchor Woods Campground, Spooner | 12 | 29 | |
| Apostle Islands Area Campground, Bayfield | 7 | 107 | |
| Bay View Resort Inc., Weyerhauser | 13 | 4 | |
| Birchwood Beach Resort & Campground LLC, Frederic | 11 | 85 | |
| Chetek River Campground, Chetek | 8 | 155 | |
| DuFours Campground, Webster | 13 | 135 | |
| Eagle View RV Camp, Chetek | 8 | 24 | |
| Escape Village, Rice Lake | 12 | 7 | |
| Great River Harbor Campground & Marina, Alma | 7 | 120 | 6 |
| Hayward KOA Holiday, Hayward | 10 | 230 | |
| Hitts Wildwood Resort, Chetek | 8 | 104 | |
| Hixton/Alma Center KOA. Alma Center | 7 | 104 | 7 |
| Indian Trail Resort, Couderay | 10 | 21 | |
| Lake Chippewa Campground, Hayward | 11 | 230 | 3 |
| Lazy Bear Campground, Webster | 13 | 74 | |
| Little Creek Family Campground, Fairchild | 10 | 55 | |
| Lincolnwood Resort | 10 | 10 | |
| Log Cabin Resort & Campground, Trego | 12 | 37 | |
| Lost Falls Campground, Black River Falls | 8 | 61 | |
| McSweet's RV Resort, Inc., Black River Falls | 8 | 50 | |
| Moose Ear Resort | 8 | 15 | |
| Oak Ridge Inn & Campground,Webb Lake | 13 | 135 | |
| O'Neil Creek Campground, Chippewa Falls | 8 | 380 | |
| Paradise Pines Resort, Osseo | 12 | 46 | |
| Pine Harbor Campground, Chippewa Falls | 10 | 45 | |
| Red Barn Campground, Shell Lake | 12 | 71 | 9 |
| River's Edge Apple River Campground, New Richmond | 12 | 450 | |
| River's Edge Campground, Birchwood | 8 | 108 | |
| Rock Lake Lodge & Campground, Bloomer | 8 | 118 | |
| Sand Haven Campground, New Auburn | 11 | 110 | |
| Schatzi's 4 Seasons Resort and Chipmunk Bar & Grill, Wascott | 13 | 77 | |
| Sheps Northshore, New Auburn | 11 | 41 | |
| Sisko's Pine Point Resort, Hayward | 11 | 34 | |
| Split Ridge Campground, Holcombe | 11 | 23 | |
| Stoney Creek RV Resort, Osseo | 12 | 231 | 9 |
| Summit Lake Campground & RV Park, Stone Lake | 12 | 45 | |
| Syren RV Resort, Siren | 12 | 150 | |
| T.J.'s Timberline Resort & Campground, Chetek | 8 | 25 | |
| Treeland Farm RV Resort, Hayward | 11 | 100 | 10 |
| Trempy Outdoor RV Park & Campground, Arcadia | 7 | 22 | |
| Webb Lake Resort, Webb Lake | 13 | 115 | |
| Whiskey Creek Campground, Spooner | 12 | 29 | |
| Whitetail Ridge Campground/RV Park & Backwoods Saloon, Sarona | 12 | 150 | |
| | | | |

Playground







ALMA

Great River Harbor Campground & Marina 👺 🗐 🕅 < W1749 River Harbor Rd, Alma, 54610 | **Phone:** (608) 248-2454 | **Fax:** 608-248-2454 |

Website: www.greatriverharbor.com | Email: greatriverharbor@aol.com | Season: May - October | Owner/Manager: Eric & Nikki Jandro

Driving Directions: 3 miles South of Alma on Hwy 35, (located on mile marker 747.9 on the Mississippi) | 2025 Rate Range: \$35.00 per night | Fun 'n the Sun Houseboat | Sites and Services: 120 Total Sites, Dump station, Free showers, Offsite storage, LP gas, Groceries, Public phone, Restaurant/bar, WIFI/Hot Spots, Wood

for sale, Credit cards accepted Additional Recreation: Game room, Bait, Boat launch, Fish cleaning house To Rent: Rentals w/bathroom, Housekeeping rentals, Motorized watercraft, Nonmotorized watercraft, Golf carts, Pontoons, Fishing Boats and Houseboats Nearby: Golf Courses, Winery | Restrictions: Reservations Required See Ad Page 6.

ALMA CENTER

Hixton/Alma Center KOA 🗵 خ 🌄 🖍 🧲

N9657 State Hwy 95, Alma Center, 54611 | Phone: 715-964-2508

Website: www.hixtonkoa.com | Email: hixton@koa.com

Season: 05/01-10/15 | Owner/Manager: John & Debbie Bierbach **Driving Directions:** I-94 exit 105, turn left on Hwy 95, go 3.7 miles, camp is on left. Do not use GPS! | 2025 Rate Range: \$55.00 - \$90.00 | Peaceful and beautiful |

WACO Satisfaction Guarantee Limited Accessibility for people with disabilities. Please call for specifics.

Sites and Services: 104 Total Sites, 43 Full Hookups, 36 Water/Elec Hookups, 41 Pull Throughs, 95 Overnight Sites, Dump station, Free showers, Groceries, Laundry, Cable/tv/hookup, WIFI/Hot Spots, Wood for sale, Credit cards accepted Additional Recreation: Pond, Pavillion/rec hall, Game room, Wagon rides, Jumping pillow, Outdoor movies, Bait, Catch & release fishing pond for kids, Gaga ball, Dog

park, Horseshoes, Corn hole | To Rent: Sleeping cabins, Rentals w/bathroom, Pedal carts | Nearby: Casino, Canoeing, Antique Malls, Boating, Fishing, Hiking Restrictions: Quiet Time: 10:00 PM - 8:00 AM

GPS Coordinates: Lat: 44.42090789289679 Long:90.95048904418945 See Ad This Page.

ARCADIA

Trempy Outdoor RV Park & Campground

W22768 St Rd 95, Arcadia, 54612 | Phone: (608) 323-3515

Website: www.trempyoutdoors.com | Email: trempyoutdoors@gmail.com Owner/Manager: Tom Steinmetz and Paul Breitenbach

Driving Directions: 4 1/2 Mile East of Arcadia WI on US HWY 95 | WACO Satisfaction Guarantee | Sites and Services: 22 Total Sites, 22 Full Hookups, 9 Pull Throughs, 4 Seasonal Sites, 18 Overnight Sites, Free showers, Groceries, Restaurant/ bar, Snack bar, WIFI/Hot Spots, Wood for sale, ATM, Credit cards accepted

Additional Recreation: Pavillion/rec hall, Game room, ATV trails, Snowmobile trails To Rent: Sleeping cabins

Nearby: Newcomb Valley Inn | Restrictions: Quiet Time: 10:00pm to 8:00am

Apostle Islands Area Campground 👺 📶

HWY J 1/2 MI SO Bayfield, Bayfield, 54814 | Phone: 715-779-5524

Website: aiacamping.com | Season: Memorial Weekend to Apple Fest

Owner/Manager: Zach & Jennifer Krivoshein

Driving Directions: Heading north on Hwy 13 just before you enter Bayfield, watch for S Hwy J, Turn left on J and follow the campground sign into the park, We are approx. 3 blocks off Hwy 13. | Sites and Services: 107 Total Sites, 77 Full Hookups, 17 Water/Elec Hookups, 41 Pull Throughs, Dump station, Free showers, Groceries, Laundry, WIFI/Hot Spots, Wood for sale, Credit cards accepted

To Rent: Sleeping cabins, Rentals w/bathroom, Rentals w/kitchenette, 3 primitive tent sites, Camp Cabins-Deluxe w/bathroom & kitchenette, themed deluxe camp cabins w/bathroom & kitchenette, rustic camp cabins w/electricity

Nearby: Howl Adventure Center | Restrictions: Quiet Time: 10:00 PM to 7:00 AM

(TON/ALMA CENTER KOA

An Award Winning Quiet Country Campground

LOCATED ON HISTORIC SILVER MOUND Melcome



www.hixtonkoa.com

Black River Country - Jackson County - I-94 Exit 105 Jumping Pillow / Pool / Playground / Gaga Ball / WIFI / Cable

Sewer Hookups / Extra Long Pull Thru Sites 48 Acres of beautiful woods, meadows, birds & flowers Shaded level sites, secluded tent sites, Pavilion, Immaculate KOA Facilities, Hot Showers & Restrooms, Laundry, Store, Dog Park, Ice Cream Social (\$), Pancake Breakfasts (\$) and free Wagon Rides (Weekends: Memorial Day to Labor Day)

A Great Place to Meet Friends

10% Discount with KOA Value Kard - Buy One Here!

John & Debbie Bierbach • N9657 State HWY. 95 • Alma Center, WI 54611 • 715-964-2508 • 1-800-562-2680



Wildwood Campground, Iron River

BIRCHWOOD

River's Edge Campground - Birchwood 🤡 🕅 🚄

W2753 Church Rd., Birchwood, 54817

Phone: (715) 354-7108 | Website: www.campriversedgewi.com

Email: info@campriversedgewi.com

Season: May 1 - Oct 15 | Owner/Manager: B&B Rivers Edge LLC/Sheila Albiston Driving Directions: Hwy 53 to Haugen/CH V. East to Cty M, Left on Cty M, Right on

Church Rd. | ATV, River, Playground

Sites and Services: 108 Total Sites, 95 Full Hookups, 10 Water/Elec Hookups, 84 Seasonal Sites, 24 Overnight Sites, Dump station, Free showers, Laundry, WIFI/Hot Spots, Wood for sale, Credit cards accepted

Additional Recreation: Jumping pillow, ATV trails, Slackline park, river, dog park, peddle karts

Nearby: Birchwood, Spooner, Rice Lake

Restrictions: Reservations Required, Quiet Time: 7:00 AM - 11:00 PM, ATV RIDING TO & FROM TRAILS ONLY.

BLACKRIVER FALLS

McSweet's RV Resort, Inc 🟯 🕮 🧲

N6601 Riverview Dr, Black River Falls, 54615

Phone: (715) 299-2392 | Email: mcsweetsrv@gmail.com Season: April - October | Owner/Manager: Theron Sweet Driving Directions: Black River Falls thru exit 115 for 1 mile north 2025 Rate Range: \$60 overnight site - \$3000 Seasonal site

Boating Haven with pub on Black River

Sites and Services: 50 Total Sites, 50 Full Hookups, Free showers, Laundry, Restaurant/bar, WIFI/Hot Spots, Wood for sale, ATM

Additional Recreation: Pond, Pavillion/rec hall, Boat launch, ATV trails, Snowmobile trails, Kayaking, Pontoon Haven, Water Skiing, Irish Pub (live music on weekends)

To Rent: Motorized watercraft, Non-motorized watercraft, Golf carts

Nearby: Casino, Sky Line Golf and Lunda Center

Lost Falls Campground 🕌 🌭 🕅 🗲





N2974 E. Sunnyvale Rd., Black River Falls, 54615

Phone: 715-284-7133 | Website: www.lostfalls.com | Email: info@lostfalls.com Season: May 1 - Sept 30 | Owner/Manager: Aaron & Shannon Lachmiller Driving Directions: I-94 West on State Hwy #54, 11 miles to E Sunnyvale Rd 2025 Rate Range: \$40.00 - \$46.00 | Grassy, semi-wooded, riverside **WACO Satisfaction Guarantee**

Sites and Services: 61 Total Sites, 4 Full Hookups, 21 Water/Elec Hookups, 10 Seasonal Sites, 37 Overnight Sites, Dump station, Free showers, Wood for sale, Credit cards accepted

Additional Recreation: Pavillion/rec hall, Badmitten, Volleyball, Horse-shoes, Gaga Ball

To Rent: Housekeeping rentals, Non-motorized watercraft, Tubes, Kayaks, Canoes, SUP's, Tubes

Nearby: State Forest, Wazee Lake, ATV Trails

Restrictions: Quiet Time: 11:00 PM - 7:00 AM, No Pets or Smoking in Cabins, Pets permitted in campsites, Pet deposit required

BLOOMER

Rock Lake Lodge & Campground 🕮 🌄 🖼 🤇

23015 153rd. Street, Bloomer, 54724

Phone: 715-568-4370 | Website: www.rocklakecampground.com

Email: contact@rocklakecampground.com

Season: May - Oct | Owner/Manager: Gerald and Valerie Kook

Driving Directions: From Bloomer 64 E to AA, North on AA to 226 Street, right to 153rd Street, turn left, all the way to the end | 2025 Rate Range: \$50/night

Woods, Lake, Pool, Restaurant | WACO Satisfaction Guarantee

Sites and Services: 118 Total Sites, 63 Full Hookups, 54 Water/Elec Hookups, 110 Seasonal Sites, 7 Overnight Sites, Dump station, Free showers, Groceries, Laundry, Restaurant/bar, WIFI/Hot Spots, Wood for sale, ATM, Credit cards accepted

Additional Recreation: Game room, Boat launch, Fish cleaning house, ATV trails, Snowmobile trails

To Rent: Rentals w/bathroom

Restrictions: Reservations Required, Quiet Time: 11:00 PM - 08:00 AM

CHETECK

Chetek River Campground 🗒 🤡 🛅 🗲

590 24th St., Chetek, 54728

Phone: (715) 924-2440 | Website: www.chetekriver.com | Email: camp@chetekriver. com | Owner/Manager: Amanda Kelch

Sites and Services: 155 Total Sites, 50 Full Hookups, 105 Water/Elec Hookups, 150 Seasonal Sites, 5 Overnight Sites, Dump station, Pay showers, Groceries, WIFI/Hot Spots, Wood for sale, ATM, Credit cards accepted

Additional Recreation: Pavillion/rec hall, Game room, Jumping pillow, Outdoor movies, Bait, ATV trails, Mini Golf, River, Gaga Ball, RC Track, Tether ball (2)

To Rent: Tubes, Pedal carts, Kayak Rentals

Nearby: Chetek Chain of Lakes, 3 Golf Courses, Restaurants Restrictions: Reservations Required, Quiet Time: 10:30 PM

Eagle View RV Campground 👺 🕅

W16270 Cty Rd D & F, Chetek, 54728 | Phone: (715) 642-1392

Website: www.eagleviewrvcampllc.com

Season: May – October | Owner/Manager: Jim & Kathy Shultz

Driving Directions: From Eau Claire, WI Hwy 53 N, Chetek exit, Cty I right, follow to Cty D right, 8 miles to Rusk County-to campground on left

2025 Rate Range: \$40-\$45

New Park, Rural setting | WACO Satisfaction Guarantee

Sites and Services: 24 Total Sites, 24 Full Hookups, 1 Pull Throughs, 20 Seasonal Sites, 3 Overnight Sites, Free showers, LP gas, Laundry, WIFI/Hot Spots, Wood for sale

Additional Recreation: Pavillion/rec hall, Game room, Mini Golf

To Rent: Sleeping cabins, Rentals w/kitchenette, Housekeeping rentals, Bikes, Park Model Rental | Nearby: Dining, Golf, Fishing

Restrictions: Quiet Time: 10:30 PM - 7:30 AM, Pets on Leash- No Pets In Rentals

Hitts Wildwood Resort 🕮 基 🌭 📖 🧲





865 23 3/4 Street, Chetek, 54728 | Phone: (715) 924-3259 | Website: hittswildwoodresort.com | Email: wildwoodchetek@gmail.com | Owner/Manager: Mike & Jenny Hitt | Driving Directions: Exit #126 and follow 2nd St. into Chetek. Turn Left on Dallas St. (SS) follow until see Hitts Wildwood sign. Turn onto 23 3/4 St. 2nd Driveway on Right.

Sites and Services: 104 Total Sites, 102 Full Hookups, 2 Water/Elec Hookups, 102 Seasonal Sites, 2 Overnight Sites, Free showers, Cable/tv/hookup, WIFI/Hot Spots, Wood for sale, Credit cards accepted

Additional Recreation: Pavillion/rec hall, Game room, Bait, Boat launch, Fish cleaning house, Snowmobile trails, Themed weekends

To Rent: Sleeping cabins, Rentals w/bathroom, Rentals w/kitchenette, Motorized watercraft, Non-motorized watercraft, Golf carts, 4 park model cabins, kayaks, canoe, Pontoons

Nearby: Chetek Chain of Lakes, Christie Mountain Skiing, Golf Course and Restaurants Restrictions: Reservations Required, Quiet Time: 10:00 PM - 8:00 AM

Moose Ear Resort

2756 7 5/8 Ave, Chetek, 54728

Website: www.moosearesort.com | Email: info@moosearesort.com

Season: May – Oct | Owner/Manager: Nick Semling

Driving Directions: 3.5 miles east of Chetek on Cty Hwy D to Resort on West Side of Road

Cabins - Trails - Tubing - Docks

Sites and Services: 15 Total Sites, 4 Full Hookups, 10 Water/Elec Hookups, 10 Seasonal Sites, 4 Overnight Sites, Dump station, Free showers

Additional Recreation: Wagon rides, ATV trails, Snowmobile trails, Tube the Creek To Rent: Sleeping cabins, Rentals w/bathroom, Rentals w/kitchenette, Housekeeping rentals, Tubes, Golf carts

Nearby: Moose Ear Creek, Lake Chetek, ATV Trails Restrictions: Reservations Required, Quiet Time: 10

T.J.'s Timberline Resort & Campground 🚄



N1189 Potato Lake Road, Chetek, 54728 | Phone: (651) 398-3470 Website: www.tjtimberline.com | Email: info@tjstimberline.com

Season: May – Sept | Owner/Manager: Erin Larson

Driving Directions: Just 13 miles East of Chetek take Hwy D East to County Road F on North Potato Lake Road | 2025 Rate Range: \$30.00 camping day \$500.00 week cabins | Lakeshore Camping | WACO Satisfaction Guarantee

Sites and Services: 25 Total Sites, 25 Water/Elec Hookups, 20 Seasonal Sites, 5 Overnight Sites, Pay showers, Restaurant/bar, Snack bar, WIFI/Hot Spots, Wood for sale, ATM

Additional Recreation: Boat launch, Fish cleaning house, ATV trails

To Rent: Housekeeping rentals, Motorized watercraft, Non-motorized watercraft Nearby: Casino, Golf, Restaurants

CHIPPEWA FALLS

O'Neil Creek Campground 🟯 🤡 🗓 🦍 🥌

14912 105th Ave, Chippewa Falls, 54729

Phone: (715) 723-6581 | Fax: 715-832-0740 | Website: www.oneilcreek.com Email: office@oneilcreek.com | Season: 4/15 - 10/15 | Owner/Manager: loe & Geri Walter

Driving Directions: OCC is located approximately 1 mile East of Hwy 124 and approximately 1 mile West of Hwy 178 look for entrance sign.

. 2025 Rate Range: \$37.00 - \$65.00 | Family Big-Rigs, Swimming, Concessions Limited Accessibility for people with disabilities. Please call for specifics.

Sites and Services: 380 Total Sites, 26 Full Hookups, 72 Water/Elec Hookups, 10 Pull Throughs, 270 Seasonal Sites, 110 Overnight Sites, Dump station, Free showers, LP gas, Groceries, Laundry, Snack bar, WIFI/Hot Spots, Wood for sale, ATM, Credit cards accepted

Additional Recreation: Pavillion/rec hall, Wagon rides, Jumping pillow, Outdoor movies, Themed weekends, Lighted Train Ride, Gaga ball, Jump Shot, Mini golf, Arcade, Peddle carts, Volleyball, Walking trails, Coffee Bar, Camp Store, Ice Cream To Rent: Rentals w/bathroom, Rentals w/kitchenette, Non-motorized watercraft, Tubes, Golf carts, Park Models with bathroom/kitchenette, Kayak rentals

Nearby: Leinenkugel's, Lake Wissota, Tube Float, Country and Rock Fest, NS Fair, UWEC Restrictions: Quiet Time: 10:30 PM - 8:00 AM, Prohibited electric ride-on kids toy, Valid license to operate own golf cart, Must be 21 for cart rentals, Prohibited dog breeds-Dobermans, Pittbulls, Mastiffs, Rottweilers, Must be 21 to make a reservation.

GPS Coordinates: Long: 44°995184 Lat: 91°367716





Pine Harbor Campground 👺 🕮

7181 185th Street, Chippewa Falls, 54729

Phone: 715-723-9865 | Website: www.pineharborcampground.com

Email: pineharborcampground@yahoo.com

Season: May to Mid October | Owner/Manager: Brett Bullock

Driving Directions: From I-94 for WI-29E toward Green Bay, 4-6 miles to exit 80 for Chippewa Co X toward Lake Wissota State Park continue through round about, 2

miles Left on 190th, left on 70th, right on 185th. **2025** Rate Range: \$26.00 - \$40.00 | Clean and Quiet

Sites and Services: 45 Total Sites, 20 Full Hookups, 16 Water/Elec Hookups, 3 Elec Only Hookups, 16 Pull Throughs, 20 Seasonal Sites, 25 Overnight Sites, Dump station, Free showers, Offsite storage, Groceries, Laundry, WIFI/Hot Spots, Wood for

sale, Credit cards accepted

Additional Recreation: Pavillion/rec hall, Themed weekends Nearby: Lake Wissota, Chippewa Falls, Leinenkugal Brewery

Restrictions: Quiet Time: 11:00 PM to 8:00 AM GPS Coordinates: Lat: 44.947099 Long: -91.297279

COUDERAY

Indian Trail Resort 🏯 🤛 🕅 🧲

7431N Flowage Road, Couderay, 54828 | Phone: (715) 945-2665

Website: www.indiantrailresort.com | Email: indiantrailresort@yahoo.com Season: Opening Fishing - Columbus Day | Owner/Manager: John & Brenda Det-

Driving Directions: From Hayward 13 miles E CR B, then 8 miles S on CR CC to New Post, left on Flowage Rd 2 miles to dead end

2025 Rate Range: Seasonal \$1800.00 - \$2100.00 | Well kept historic resort

Sites and Services: 21 Total Sites, 20 Full Hookups, 1 Elec Only Hookups, 1 Pull Throughs, 20 Seasonal Sites, 1 Overnight Sites, Free showers, Restaurant/bar, Snack bar, WIFI/Hot Spots, Worship service, Wood for sale

Additional Recreation: Bait, Boat launch, Fish cleaning house, ATV trails, Swing set, Free Paddle Boats, Free Canoes, Fat Bike/hiking trails nearby, One mile from Atv trail, Picnic Table, Bench Swings, Dock-side gas/oil, Boating, Star gazing, Wildlife viewing, Firepit, Free firewood

To Rent: Sleeping cabins, Rentals w/bathroom, Rentals w/kitchenette, Housekeeping rentals, Motorized watercraft, Non-motorized watercraft, Motel rooms, common bathroom

Nearby: National Freshwater Fishing Hall of Fame, 100's of miles of Biking & Hiking trails, Golf courses, Shopping downtown Hayward

Restrictions: Reservations Required, Quiet Time: 11:00 PM - 8:00 AM, No fireworks

GPS Coordinates: 45.8993N, 91.1608W

EAU CLAIRE

Lincolnwood Resort 🕅 🚄

N1075 Eastside Rd, Birchwood, 54817

Phone: (715) 354-3533 | Website: www.lincolnwoodfun.com

Email: jaclyn@locallodging.com Season: April to November Owner/Manager: Karlee Bertrang

2025 Rates: \$65-80 Lake Access, Bar Grill

Limited Accessibility for people with disabilities. Please call for specifics. Sites and Services: 10 Total Sites, 9 Water/Elec Hookups, 1 Seasonal Sites, 9 Overnight Sites, Restaurant/bar, WIFI/Hot Spots, Wood for sale, ATM, Credit cards accepted

Recreation: Boat launch, Fish cleaning house, ATV trails, Snowmobile trails To Rent: Sleeping cabins, Rentals w/bathroom, Rentals w/kitchenette

Nearby: Tuscobia ATV Trail, Wild River ATV Trail, Long Lake

Restrictions: Reservations Required, Quiet Time: 11:00 PM - 7:00 AM, No Smoking in Cabins, No Fireworks.

FAIRCHILD

Little Creek Family Campground 🚨 😓 🕮



627 Tioga Rd, Fairchild, 54741

Phone: (715) 533-8594 | Website: littlecreekfamilycampground.com

Email: lcfcampground@gmail.com

Season: May - October | Owner/Manager: James & Vicki Littlefair

Driving Directions: From I-94, Osseo exit 88. E on Hwy 10 for 12 miles. Left on

Humbird, right on E Main, left on Camp Rd., right on Tioga

2025 Rate Range: \$35.00-\$185.00

Family-Friendly, Swim Pond, Activities | WACO Satisfaction Guarantee Limited Accessibility for people with disabilities. Please call for specifics.

Sites and Services: 55 Total Sites, 55 Full Hookups, 4 Pull Throughs, 43 Seasonal Sites, 12 Overnight Sites, Dump station, Pay showers, Offsite storage, Groceries, Laundry, Restaurant/bar, WIFI/Hot Spots, Wood for sale, Credit cards accepted Additional Recreation: Pond, Pavillion/rec hall, Game room, Wagon rides, ATV trails. Themed weekends

To Rent: Sleeping cabins, Rentals w/bathroom, Rentals w/kitchenette, Bikes to borrow

Nearby: ATV Trails, Golfing, Fishing

Restrictions: Quiet Time: 10:00 PM - 7:00 AM



FREDERIC

Birchwood Beach Resort & Campground LLC 🏯 🌭 🕮 🥌

21710 Spirit Lake Rd. W, Frederic. 54837 Phone: (715) 338-4998 | Fax: 715-648-5622 Website: www.birchwoodbeachresort.com Email: mmengstrandtrucking@yahoo.com

Season: May 1st - Oct 1st | Owner/Manager: Michelle Engstrand

Driving Directions: From Grantsburg, Hwy 70 east to Little Wood Lake Rd to Spirit

Lake Rd. South end of lake on left.

2025 Rate Range: \$65 | WACO Satisfaction Guarantee

Limited Accessibility for people with disabilities. Please call for specifics.

Sites and Services: 85 Total Sites, 3 Water/Elec Hookups, 82 Seasonal Sites, Dump station, Pay showers, LP gas, Laundry, Worship service, Wood for sale, Credit cards

Additional Recreation: Game room, Boat launch, Fish cleaning house, Holiday Weekends

To Rent: Sleeping cabins, Rentals w/bathroom, Rentals w/kitchenette, Motorized watercraft, Non-motorized watercraft

Nearby: Other fishing lakes, casinos, wineries

Restrictions: Reservations Required, Quiet Time: 11:00 PM

HAYWARD

Hayward KOA Holiday 🗒 👺 🗓 🐧

11544 North US Highway 63, Hayward, 54843

Phone: (715) 634-2331 | Website: https://koa.com/campgrounds/hayward

Email: hayward@landleaseamerica.com

Season: Summer | Owner/Manager: Meghan Durkin / Brian Turke, mgr

Driving Directions: We are located on Hwy 63, just 3 miles North of Hayward on the right-hand side.

2025 Rate Range: \$35 - \$255

Sites and Services: 230 Total Sites, 48 Full Hookups, 117 Water/Elec Hookups, 9 Elec Only Hookups, 230 Overnight Sites, Dump station, LP gas, Groceries, Laundry, Cable/tv/hookup, Snack bar, WIFI/Hot Spots, Wood for sale, Credit cards accepted Additional Recreation: Pavillion/rec hall, Game room, Wagon rides, Jumping pillow, Outdoor movies, Fish cleaning house, ATV trails, Snowmobile trails, Themed weekends, Waterslide, Mini Golf, Canoe/Kayak rentals

To Rent: Sleeping cabins, Rentals w/bathroom, Rentals w/kitchenette, Rentals ADA compliant, Non-motorized watercraft, Tubes, Pedal carts

Nearby: Namekagon River, St. Croix National Scenic Riverway, Chequamegon-Nicolet National Forest

Restrictions: Quiet Time: 11:00 PM - 8:00 AM

Lake Chippewa Campground 🟯 🌭 🐧 📹

8380 N. County Road CC, Hayward, 54843

Phone: 715-462-3672 | Website: www.lakechip.com | Email: info@lakechip.com Season: 5/1 - 11/1 | Owner/Manager: Kathy/Don & Judy Robinson

Driving Directions: From Hayward, 13 miles E on CR B, then 5 miles S on CR CC

2025 Rate Range: \$34.00 - \$67.00

Wooded, Lakeside Family Camping | WACO Satisfaction Guarantee

Sites and Services: 231 Total Sites, 155 Full Hookups, 74 Water/Elec Hookups, 20 Pull Throughs, 95 Seasonal Sites, 134 Overnight Sites, Dump station, Pay showers, Offsite storage, LP gas, Groceries, Laundry, Snack bar, WIFI/Hot Spots, Wood for sale, ATM, Credit cards accepted

Additional Recreation: Ball diamond, Pavillion/rec hall, Game room, Wagon rides, Bait, Boat launch, Fish cleaning house, Volleyball, Basketball, Boating, Mini Golf, Gaga Ball, 15,300 Acre Lake

To Rent: Sleeping cabins, Rentals w/bathroom, Rentals w/kitchenette, Rentals ADA compliant, Motorized watercraft, Non-motorized watercraft, Pedal carts, Golf carts, Paddleboards, Paddleboats, Canoes, Kayaks, Boat Tubes, Trikes

Nearby: Attractions in Hayward, Mountain Biking, Golf courses and Hiking trails Restrictions: Quiet Time: 11:00 PM

GPS Coordinates: Lat: 45.93682568615142 Long: -91.1938726902008 See Ad Page 3.

Sisko's Pine Point Resort 🚟 😓 🍆 8677 N County Rd. CC, Hayward, 54843

Phone: (715) 462-3700 | **Fax:** 715.934.2223 Website: siskosresort.com | Email: siskosresort@gmail.com Season: May – Oct | Owner/Manager: Adam Bodenschatz

Driving Directions: From Hayward- 12 miles East on B - South on CC 3 miles -

Property on Right

2025 Rate Range: \$65 - \$4,500

17,000 Acre Lake - 1,800FT Shoreline - Boat Docks - Gas

Limited Accessibility for people with disabilities. Please call for specifics.

Sites and Services: 34 Total Sites, 18 Full Hookups, 16 Water/Elec Hookups, 34 Seasonal Sites, Dump station, Pay showers, Offsite storage, Laundry, Restaurant/bar, WIFI/Hot Spots, Wood for sale, ATM, Credit cards accepted

Additional Recreation: Pond, Bait, Boat launch, Fish cleaning house, ATV trails, Snowmobile trails, 17,000 Acre Additional Recreation

To Rent: Sleeping cabins, Rentals w/bathroom, Rentals w/kitchenette, Motorized watercraft, Non-motorized watercraft

Nearby: Dining, Biking and Boating/Fishing

Restrictions: Reservations Required, Quiet Time: 10:00 PM - 7:00 AM, No Aggressive Dog Breeds, Leashed Pets

GPS Coordinates: 45.949919, -91.205780 Indian Head Country • 2025

Treeland Farm RV Resort 🕮 基 🦫 🗒 🖍 🧲

10138 W County Road B, Hayward, 54843

Phone: (715) 462-3874 | Website: http://www.treelandresorts.com

Email: treelandresorts@gmail.com | Season: 5/1 - 10/15

Owner/Manager: Tyler & Mallory, Harold & Jan & Chris & Tatum Treland Driving Directions: 16 Miles East of Hayward on Highway "B" | 2025 Rate Range: \$42-\$69 | Premium Full Hook-up Sites | WACO Satisfaction Guarantee Limited Accessibility for people with disabilities. Please call for specifics.

Sites and Services: 100 Total Sites, 100 Full Hookups, 90 Pull Throughs, 40 Seasonal Sites, 60 Overnight Sites, Dump station, Free showers, Offsite storage, Groceries, Laundry, Public phone, Restaurant/bar, Snack bar, WIFI/Hot Spots, Wood for sale, ATM, Credit cards accepted

Additional Recreation: Pavillion/rec hall, Game room, Outdoor movies, Bait, Boat launch, Fish cleaning house, ATV trails, Tot's Fishing Trips, Kid's Games

To Rent: Sleeping cabins, Rentals w/bathroom, Rentals ADA compliant, Housekeeping rentals, Motorized watercraft, Non-motorized watercraft, Tubes, Golf carts, Pontoons, Fishing Rigs, Kayaks, Paddle Boats

Nearby: Chippewa Flowage National Freshwater Fishing Hall of Fame, Hayward's Main Street Shopping

Restrictions: Reservations Required, Quiet Time: 11:00 PM - 8:00 AM, No Fireworks. GPS Coordinates: Lat 45.98237 Long -91091193406 See Ad Page 10.

HOLCOMBE

Split Ridge Campground 🟯 🤛 🕅

32639 295th Ave, Holcombe, 54745 | Phone: (920) 240-0352

Website: www.splitridgecampground.com | Email: splitridgecampground@gmail.

com | Season: May-Oct | Owner/Manager: Cheryl Hewitt

Driving Directions: From hwy 27 head east on cty hwy M (4.9 miles). Turn left onto cty rd G (1.5 miles), then left onto 295th Ave (0.6 miles) | Scenic, Peaceful, Relaxing Sites and Services: 23 Total Sites, 6 Full Hookups, 4 Water/Elec Hookups, 4 Seasonal Sites, 2 Overnight Sites, Free showers, Wood for sale

Additional Recreation: Pond, Pavillion/rec hall, Outdoor movies,

To Rent: Rentals w/bathroom, Rentals w/kitchenette, Housekeeping rentals

Restrictions: Quiet Time: 10:00 PM - 7:00 AM

GPS Coordinates: 45.27001788763524, -91.00904430214828

IRON RIVER

Wildwood Campground 🟯 🤡 🦍 🧲

9505 Wildwood Campground Rd, Iron River, 54847 | Phone: 715-372-4072 Email: wildcamp@cheqnet.net | Season: May – October | Owner/Manager: Carl & Sandy Westlund | Driving Directions: From wayside on U.S. 2, South 3/4 mile on Wayside Rd, turn left on Wildwood Campground Rd another 3/4 mile

2025 Rate Range: \$30.00 - \$40.00 + tax

Shaded, lakeside, secluded, families | WACO Satisfaction Guarantee Sites and Services: 25 Total Sites, 5 Full Hookups, 18 Water/Elec Hookups, 2 Pull Throughs, 11 Seasonal Site,s 14 Overnight Sites, Dump station, Free showers, Wood for sale

Additional Recreation: ATV trails Nearby: Apostle Islands, ATV trails, water falls Restrictions: Quiet Time: 10:00 PM

NEW AUBURN

Sand Haven Campground 👺 🗒 🕅 📹

30714 152nd Street, New Auburn, 54757

Phone: (715) 967-2067 | Website: www.sandhavencampground.com Season: April - October | Owner/Manager: Steve & Danielle Casselman Driving Directions: Hwy 53 Exit 118 onto CR-M to WI-40N, turn right on Sand Lake Rd-152nd St to 2nd campground on right: or US 8 to WI-40S, turn left onto Sand Lake Rd-152nd St, 2nd campground on right: or US 27 to CR-M, turn right onto 152nd St to 1st campground on left

2025 Rate Range: \$60.00-\$85.00

Unique Northwestern Wisconsin Campground! | WACO Satisfaction Guarantee Sites and Services: 110 Total Sites, 110 Full Hookups, 17 Pull Throughs, 102 Seasonal Sites, 8 Overnight Sites, Free showers, LP gas, Groceries, Snack bar, WIFI/Hot Spots, Wood for sale, ATM, Credit cards accepted

Additional Recreation: Pond, Ball diamond, Pavillion/rec hall, Game room, Outdoor movies, ATV trails, Snowmobile trails, Themed weekends, Every Weekend is Different

Nearby: Golf Courses, Lake Fun, Breweries

Restrictions: Reservations Required, Quiet Time: 11:00 PM - 8:00 AM, Safety for Children! See our Website!

GPS Coordinates: 45 17' 22.164"N 91 22' 13.7388

Sheps Northshore Bar & Campgrounds

N1033 Highway 40, New Auburn, 54757

Phone: (715)868-2504 | Website: www.shepsnorthshore.com Email: Shepsnorthshore@gmail.com | Season: Year Round Owner/Manager: Brady / Angie Shepler & Darin / Shelly Voegeli 2025 Rate Range: \$30

Sites and Services: 41 Total Sites, 2 Overnight Sites, Pay showers, Restaurant/bar, WIFI/Hot Spots, ATM, Credit cards accepted

Additional Recreation: Bait, Boat launch, Fish cleaning house, ATV trails, Snowmobile trails

Restrictions: Quiet Time: 11:00 PM

NEW RICHMOND

Rivers Edge Apple River Campground

1820 Raleigh Rd, New Richmond, 54017

Phone: (715) 247-3305 Website: www.appleriver.com Email: info@appleriver.com

Owner/Manager: Steve Kaufman/Aliisa Kaufman

Sites and Services: 450 Total Sites, 60 Full Hookups, 35 Water/Elec Hookups, 20 Pull Throughs, 40 Seasonal Sites, 450 Overnight Sites, Dump station, Pay showers, Laundry, Restaurant/bar, WIFI/Hot Spots, Wood for sale, Credit cards accepted Additional Recreation: Pavillion/rec hall, Game room, Outdoor movies, Tubing, Tanking, Kayaking, Concerts

To Rent: Sleeping cabins, Rentals w/bathroom, Rentals w/kitchenette, Tubes

Paradise Pines Resort 👺 📶

N12788 S Prairie Rd, Osseo, 54758

Phone: (715) 597-2356 Website: Paradisepinesosseo.com Email: paradisepines resortos seo@gmail.com Owner/Manager: Jeremy & Jen Skroch

Driving Directions: From Osseo, WI. Take county Hwy. B South 7mi to S.Prairie R

Campground, Tiki Bar, Grill

Sites and Services: 46 Total Sites, 7 Full Hookups, 4 Water/Elec Hookups, 35 Seasonal Sites, Dump station, Free showers, Offsite storage, Restaurant/bar, WIFI/Hot Spots, Wood for sale, ATM, Credit cards accepted

Additional Recreation: Pavillion/rec hall, ATV trails, Live Music Most weekends

Nearby: Public Hunting/Fishing - ATV Trail Access

Restrictions: Reservations Required, Quiet Time: Midnight - 8:00 AM, Pets leashed at all times

Stoney Creek RV Resort 🗒 🟯 🌭 🕮 🕅 📹



50483 Oak Grove Rd., Osseo, 54758

Phone: (715) 597-2102 | Website: www.stoneycreekrvresort.com

Email: info@stoneycreekrvresort.com

Season: 4/1 - 11/1

Owner/Manager: Brian & Deneen Pedersen & Joyce Stenklyft

Driving Directions: From I-94 and Hwy 10 E intersection, go 50' turn R or South on

Oak Grove Rd by Dairy Queen - go 3 long blocks - We are on the right Big-Rigs, Blacktop roads, Pond | WACO Satisfaction Guarantee

Limited Accessibility for people with disabilities. Please call for specifics.

Sites and Services: 231 Total Sites, 192 Full Hookups, 39 Water/Elec Hookups, 36 Pull Throughs, 68 Seasonal Sites, 163 Overnight Sites, Dump station, Pay showers, Groceries, Laundry, Cable/tv/hookup, Snack bar, WIFI/Hot Spots, Wood for sale, ATM, Credit cards accepted

Additional Recreation: Pond, Pavillion/rec hall, Game room, Wagon rides, Jumping pillow, Outdoor movies, Skate park, ATV trails, Themed weekends, Train Rides, Laser Tag, Full time activity director, Gaga ball

To Rent: Sleeping cabins, Rentals w/bathroom, Rentals w/kitchenette, Golf carts

Nearby: Stockman's, Amish Tours, Cheese Houses.

Restrictions: Quiet Time: 11:00 PM - 7:00 AM, No Rottweilers, Pit Bulls, Dobermans

or mix thereof. No pets in cabins

GPS Coordinates: N44 34.504W091 11.792 See Ad Page 9.

RICE LAKE

Escape Village 🚺

1740 20 1/2 Street, Rice Lake, 54868 Phone: (844) 696-3722 | Fax: 715-434-1051 Website: www.escapevillages.com

Email: sales@escapehomes.us Owner/Manager: Katie

Sites and Services: 7 Total Sites, WIFI/Hot Spots

To Rent: Housekeeping rentals Restrictions: No Pets, No Smoking

Whitetail Ridge Campground/ **RV Park & Backwoods Saloon**



N753 Shallow Lake Rd, Sarona, 54870 Phone: 715-469-3309 | Fax: 715-469-3421

Website: www.whitetailridgecampground.com

Email: whitetailcamp@centurytel.net Owner/Manager: Jeff & Tammy Gagner 2025 Rate Range: \$1510.00 seasonal

Large open & wooded sites | WACO Satisfaction Guarantee

Sites and Services: 150 Total Sites, 132 Water/Elec Hookups, 3 Pull Throughs, 140 Seasonal Sites, 10 Overnight Sites, Dump station, Offsite storage, LP gas, Laundry, Public phone, Restaurant /bar, WIFI/Hot Spots, Wood for sale, ATM, Credit cards

Additional Recreation: Pond, Pavillion/rec hall, Game room, Bait, Fish cleaning house, ATV trails, Themed weekends, New Restaurant in 2022 "My Sarona" House Restaurant with full 6 page menu

Nearby: Beautiful sandy beach, several lakes minutes away, ATV/snowmobile trail

SHELL LAKE

Red Barn Campground 👺 🕮 ሽ

W6820 Co. Hwy B, Shell Lake, 54871

Phone: (608) 592-2128 | Website: www.redbarncampground.com

Email: camp@redbarncampground.com | Owner/Manager: Bud Styer / Dana Voit

Driving Directions: 2 miles East of Shell Lake on County Hwy B

2025 Rate Range: \$2500.00 Plus Tax

Sites and Services: 71 Total Sites, 58 Full Hookups, WIFI/Hot Spots, Wood for sale, ATM, Credit cards accepted

Additional Recreation: Pavillion/rec hall, Wagon rides, ATV trails, Snowmobile trails To Rent: Sleeping cabins, Rentals w/bathroom, Rentals w/kitchenette, Golf carts,

UTV Rentals | Restrictions: Reservations Required See Ad Page 9.

SIREN

Syren RV Resort 👺 🚺

6918 WI-70, Siren, 54872 | Phone: (715) 204-4043 | Email: camp@syrenrvresort.com Season: Spring, Summer, Fall | Owner/Manager: Steve Austin / Kellee Wallace Seasonal Camping

Sites and Services: 135 Total Sites, 150 Full Hookups, 150 Seasonal Sites, Free showers, WIFI/Hot Spots | Additional Recreation: ATV trails, Mini Golf

Nearby: ATV Trails, Golf Courses, Boating GPS Coordinates: 45.81886010 - 92.34042350

SPOONER

Anchor Woods Campground 👺 📶

W9061 Co Rd E, Spooner, 54801 | Phone: (715)635-2614 | Website: anchorcampgrounds.com | Email: anchorcampgrounds@gmail.com

Season: May thru Oct | Owner/Manager: Gwen Welter

Driving Directions: 8 miles west of Trego on County Hwy E | Cabins, RV's tents welcome | Sites and Services: 29 Total Sites, 29 Full Hookups, 2 Pull Throughs, 22 Seasonal Sites, 7 Overnight Sites, Free showers, Restaurant/bar, WIFI/Hot Spots, Wood for sale, Credit cards accepted

Additional Recreation: Game room, Fish cleaning house, ATV trails, Snowmobile trails, Horseshoe Pits, Lawn Games, Full liquor bar

To Rent: Rentals w/bathroom, Housekeeping rentals, Motorized watercraft, Also Renting Pontoons, Canoes, Kayaks, SUP's

Nearby: Lakes, Restaurants, Golf Course, Casino, Train Rides

Restrictions: Reservations Required, Quiet Time: 11:00 PM to 8:00 AM, Pet Friendly-NO Fireworks

Whiskey Creek Campground 볼 🐯 🗲



W8050 Carlton Rd., Spooner, 54801 Phone: (715) 635-2462 | Website: www.whiskeycreekcampgroundwi.com

Email: whiskeycreekcampground@gmail.com

Season: May 1 - Oct 31 | Owner/Manager: Jamie Morales

Driving Directions: 2.5 miles West of Spooner on Hwy 70, turn right on Carlton Rd and follow the signs | Family, Fishing, Beach, Relaxation

Sites and Services: 49 Total Sites, 48 Full Hookups, 49 Water/Elec Hookups, 48 Seasonal Sites, 1 Overnight Sites, Dump station, Free showers, LP gas, Laundry, WIFI/ Hot Spots, Wood for sale

Additional Recreation: Pavillion/rec hall, Game room, Boat launch, Fish cleaning house | To Rent: Housekeeping rentals, Motorized watercraft

Nearby: Tracks Bar & Grill | Restrictions: Quiet Time: 10:00 PM - Family Campground | GPS Coordinates: 45.826453 - 91.946576

STONE LAKE

Summit Lake Campground & RV Park 🟯 🤡 📶 📹



3730 N Marsh Lake Rd, Stone Lake, 54876 | Phone: (715) 354-7241

Fax: 715-354-7250 | Website: www.summitlakegamefarm.com Email: phil@summitlakegamefarm.com | Season: May – October

Owner/Manager: Phillip Johnson | 2025 Rate Range: Vary from \$20.00 - \$35.00 Sites and Services: 45 Total Sites, 33 Full Hookups, 12 Elec Only Hookups, Dump station, Pay showers, Laundry, Restaurant/bar, WIFI/Hot Spots, Wood for sale, ATM, Credit cards accepted

Additional Recreation: Boat launch, Fish cleaning house, ATV trails, Snowmobile trails, Sporting Clays | To Rent: Sleeping cabins, Rentals w/bathroom, Rentals w/ kitchenette, Non-motorized watercraft, Kayaks & Paddle Boards

Log Cabin Resort & Campground 🕌 👺 🖼 🧲



N7470 Log Cabin Drive, Trego, 54888 | Phone: 715-635-2959 | Website: www. logcabin-resort.com | Season: 5/1 - 10/1 | Owner/Manager: Tim & Christy Davis Driving Directions: Use exit 172 off of US Hwy 53, Take the service road exit off the Roundabout, Log Cabin Drive is the first driveway on the left.

2025 Rate Range: \$44 - \$69 for campsites | Clean Family River Fun Sites and Services: 37 Total Sites, 5 Full Hookups, 25 Water/Elec Hookups, 1 Pull

Throughs, 29 Overnight Sites, Dump station, Free showers, WIFI/Hot Spots, Wood for sale, Credit cards accepted

Additional Recreation: Pond, Pavillion/rec hall, ATV trails, Spray park, Inflatable play park | To Rent: Sleeping cabins, Housekeeping rentals, Non-motorized watercraft, Tubes, Pedal carts, Canoes, Kayaks, Tubes

Nearby: Hayward, Train Ride, Mini golf/go cart Restrictions: Ouiet Time: 11:00 PM - 8:00 AM **GPS Coordinates:** 45.9060 N, 91.8257 W













WASCOTT

Schatzi's 4 Seasons Resort

単疊 * 1 and Chipmunk Bar & Grill

16095 S Chipmunk Hollow Rd, Wascott, 54890 | **Phone:** (715) 466-4095 | **Website:** schatzisresort.com | Email: goodtimes@schatzisresort.com

Season: Year Round | Owner/Manager: Mark & Michele Johnson

Driving Directions: From the North 45 miles South of Superior/Duluth. From State Hwy 53 at Wascott (between Gordon & Minong) take Douglas County Rd "T" West-6 miles to Chipmunk Hollow Rd Go North (Right) 1 Mile to end of the road on Cranberry Lake. From the South, 120 miles Northeast of the Twin Cities, From Intersate 35 at Hinkley take Hwy 48 East5

2025 Rate Range: \$2,200 - \$2,600 Seasonal | 2 Bedroom Cabins available **WACO Satisfaction Guarantee**

Sites and Services: 77 Total Sites, 77 Full Hookups, 76 Seasonal Sites, 1 Overnight Sites, Free showers, Restaurant/bar, WIFI/Hot Spots, Credit cards accepted

Additional Recreation: Playground Pavillion/rec hall, Game room, Fish cleaning house, ATV trails, Snowmobile trails, Splash Pad, Fall Colors, Amazing Views, Gas/Groceries 1 mile | To Rent: Rentals w/bathroom, Rentals w/kitchenette, on ATV Trails #3, 2 Bedroom Cabins available

Nearby: National Forests, Golf, Casinos

Restrictions: Reservations Required, Quiet Time: 11:00 PM - 9:00 AM, Sorry no Pets in Cabins.

GPS Coordinates: Lat: 46.181412 Long:91.930512

WEBB LAKE

Oak Ridge Inn & Campground 🐸 📶 🗲



31550 N. Webb Lake Dr., Webb Lake, 54830

Phone: (715) 710-2267 | Website: www.oakridgecampground.com Email: camp@oakridgecampground.com | Season: May-Oct

Owner/Manager: Steve Austin | Lakeside, ATV Trails, Seasonal, Restaurant Sites and Services: 135 Total Sites, 135 Full Hookups, 135 Seasonal Sites, Free showers, Laundry, Restaurant/bar, WIFI/Hot Spots, Wood for sale, ATM, Credit cards accepted

Additional Recreation: Game room, Boat launch, ATV trails, Snowmobile trails Nearby: Canoes, Scenic Rivers, Fat Tire Trails



Phone: (715) 204-4043 | Website: www.webblakeresort.com

Email: camp@webblakecampground.com

Season: Spring, Summer, Fall | Owner/Manager: Steve Austin/ Kellee Walace

Seasonal Camping

Sites and Services: 115 Total Sites, 111 Full Hookups, 111 Seasonal Sites, Dump station, Free showers, Laundry, Restaurant/bar, WIFI/Hot Spots, Wood for sale, ATM Additional Recreation: Pavillion/rec hall, Outdoor movies, Boat launch, Fish cleaning house, ATV trails, Snowmobile trails, Pickle Ball Court

Nearby: ATV Trails, Boating, Golf Courses **GPS Coordinates:** 46.0316N-92.1153W

WEBSTER

DuFours Campground 🗒 🌭 📾 🥻 🧲

29221 Hayden Lake Road, Webster, 54830

Phone: (715) 204-4043 | Website: dufourscampground.com Email: camp@dufourscampground.com | Season: Spring,Summer,Fall Owner/Manager: Steve Austin / Kellee Wallace | Seasonal Camping

Sites and Services: 132 Total Sites, 135 Full Hookups, 135 Seasonal Sites, Dump sta-

tion, Free showers, Laundry, Public phone, WIFI/Hot Spots, Wood for sale Additional Recreation: Boat launch, Fish cleaning house, ATV trails

Nearby: ATV Trails, Boating, Golfing Restrictions: Quiet Time: 11:00 PM - 8:00 AM **GPS Coordinates:** 45.97415-92.38646

Lazy Bear Campground 👺

28281 County Rd C, Webster, 54893

Phone: (715) 204-4043 | Website: lazybearcampground.com

Email: camp@lazybearcampground.doc

Season: Summer | Owner/Manager: Steve Austin / Kellee Wallace

Driving Directions: North on WI-35 from Webster, WI. 1.25 miles, right on County Road A for 9.13 miles, left on County Road C for a guarter mile. | Seasonal Camping Sites and Services: 74 Total Sites, 74 Seasonal Sites, Dump station, Free showers,

Groceries, WIFI/Hot Spots, Wood for sale, Credit cards accepted Additional Recreation: Pavillion/rec hall, ATV trails, Snowmobile trails, Pickle ball

Nearby: ATV Trails, Golf courses, Boating **GPS Coordinates:** 45.941491000,92.21914500

WEYERHAUSER

Bay View Resort Inc. W14045 Highway D, Weyerhauser, 54895 Phone: (715) 828-1330 | Owner/Manager: Linda Grefsheim

Sites and Services: 4 Total Sites 4 Seasonal Sites

| ~~~~~~~~~~~~~~~~~~~~~~~~~~~~~~~~~~~~~~ | | | |
|--|--------------|-------------|-------------|
| Welcome to NORTH WOODS | Listing Page | Total Sites | See Ad Page |
| 9 Mile All Sport Resort | 17 | 65 | |
| Arbor Vitae Campground, Arbor Vitae | 13 | 114 | |
| Boulder Lake Lodge Resort LLC, White Lake | 17 | 40 | |
| Buckatabon Lodge, Conover | 14 | 61 | |
| Camp Holiday Campground | 14 | 228 | |
| Camping In The Clouds, Florence | 14 | 70 | |
| Chain O' Lakes Camping Resort, Eagle River | 14 | 199 | |
| Christian's Campground, Pelican Lake | 15 | 25 | |
| Diamond Lake Campground, Porterfield | 16 | 73 | |
| Great Northern Campground, Gleason | 15 | 55 | |
| Heaven's Up North Campground, Lakewood | 15 | 117 | |
| Hi Pines Campground, Eagle River | 14 | 146 | |
| Holly Wood Hill Campground & RV, Crandon | 14 | 44 | 37/42 |
| Indian Shores RV Resort & Campground, Woodruff | 17 | 185 | |
| Lake George Campsite, Rhinelander | 16 | 35 | |
| Lily River RV and Cabins LLC, Pickerel | 16 | 18 | |
| Lynn Ann's Campground, St. Germain | 16 | 112 | |
| Maple Bear Campground, Tomahawk | 17 | 68 | |
| McCaslin Mountain Campground, Athelstane | 14 | 81 | |
| Noquebay Resort, Crivitz | 14 | 19 | |
| Patricia Lake Campground, Minocqua | 15 | 100 | 15 |
| Peaceful Pines Resort, Eagle River | 14 | 23 | |
| Pelican Lake Campground, Pelican Lake | 15 | 100 | |
| Peshtigo River Campground, LLC, Crivitz | 14 | 112 | |
| Punch Lake Campground, Arbor Vitae | 13 | 75 | |
| Rocky Rips Campground, LLC, Langlade | 15 | 30 | |
| Rocky Rips Campground, LLC, White Lake | 17 | 30 | |
| Silver Cliff Camp, Silver Cliff | 16 | 43 | |
| Spur of the Moment Ranch, Mountain | 15 | 13 | 16 |
| The Green's Green Acres, Marinette | 15 | 50 | |
| Three Lakes Campground, Three Lakes | 16 | 123 | |
| Weaver's Resort & Campground, Pelican Lake | 15 | 47 | |
| Wildman Adventure Resort, Silver Cliff | 16 | 14 | |

ARBOR VITAE

Arbor Vitae Campground 🛎 🤡 🐧 🗲

10545 Big Arbor Vitae Drive, Arbor Vitae, 54568 | Phone: 715-356-5146 | Website: av-campground.com | Email: avcampground@outlook.com | Season: 5/1-10/15 | Owner/Manager: Don Allen | Driving Directions: From Minocqua, on Hwy 51, North to Hwy 70 East, 1 1/2 miles to Big Arbor Vitae Dr., 1/2 mile to campground **2025 Rate Range :** Campsites: \$29 -\$41/Cabins wkly: \$490 - \$995

Shaded and Open Sites

Limited Accessibility for people with disabilities. Please call for specifics.

Sites and Services: 114 Total Sites, 22 Full Hookups, 6 Water/Elec Hookups, 12 Elec Only Hookups, 10 Pull Throughs, 62 Seasonal Sites, 47 Overnight Sites, Dump station, Free showers, Offsite storage, Groceries, WIFI/Hot Spots, Wood for sale, Credit cards accepted

Additional Recreation: Bait, Fish cleaning house, ATV trails, Snowmobile trails, Lake, Swimming Pier, Water skiing, Jet skiing

To Rent: Sleeping cabins, Rentals w/bathroom, Rentals w/kitchenette, Motorized watercraft, Non-motorized watercraft, Aquacycle, Winter cabins available

Nearby: Lakes, Restaurant/Bar, Trails, Shopping Restrictions: Quiet Time: 11:00 PM to 8:00 AM GPS Coordinates: N45°55′03.4" W089°39′23.4"

Punch Lake Campground 👺 🕅 🗲



2723 Wihega Rd, Arbor Vitae, 54568

Phone: (715) 892-3318 | Website: punchlake.com | Email: camp@punchlake.com Season: Summer | Owner/Manager: Jim Hartwig

Driving Directions: North on HWY 51 to Wihega Rd 3/4 Mile West to Punch Lake

2025 Rate Range: \$3300-3500 | Punch Lake Seasonal Camping

Sites and Services: 75 Total Sites, 75 Full Hookups, 75 Seasonal Sites, WIFI/Hot Spots, Wood for sale, Credit cards accepted

Additional Recreation: Pond, ATV trails, Snowmobile trails Nearby: Minocqua / Boulder Junction / Arbor Vitae Restrictions: Quiet Time: 10:00 PM - 9:00 AM

ATHELSTANE

McCaslin Mountain Campground 👺 🕅

W15720 Co. Rd F, Athelstane, 54104 | Phone: (715) 757-3734

Website: www.mccaslinmountain.com | Email: info@mccaslinmountain.com Season: Year Round | Owner/Manager: Edith Smith, Michael & Barbara Smith

Driving Directions: From Lakewood, 10 miles on Co F

2025 Rate Range: \$25.00 - \$35.00 |

ATV trails, Fishing | WACO Satisfaction Guarantee

Limited Accessibility for people with disabilities. Please call for specifics.

Sites and Services: 81 Total Sites, 27 Water/Elec Hookups, 54 Seasonal Sites, 27 Overnight Sites, Dump station, Pay showers, Offsite storage, LP gas, Groceries, Snack bar, Wood for sale, Credit cards accepted

Additional Recreation: Game room, ATV trails, Mini-golf To Rent: Rentals w/bathroom, Housekeeping rentals Nearby: Whitewater rafting, Excellent fishing, Waterfalls tour

Restrictions: Quiet Time: 10:30 PM

GPS Coordinates: Lat: 45.37763 Long: 88.38856

BOULDER JUNCTION

Camp Holiday Campground 🟯 👺 🗲

11475 Rudolph Lake Lane, Boulder Junction, 54512 | Phone: 715-385-2264 Website: www.camp-holiday.com | Email: office@camp-holiday.com

Season: May - October | Owner/Manager: Brian & Jennifer Avery Driving Directions: From Hwy 51, go west on County Rd H 2.8 miles, turn right onto Rudolph Lake Lane. | 2025 Rate Range: \$57 - \$75

Shaded, Lakeside, Family Friendly | WACO Satisfaction Guarantee Limited Accessibility for people with disabilities. Please call for specifics.

Sites and Services: 228 Total Sites, 180 Full Hookups, 48 Water/Elec Hookups, 50 Pull Through, 140 Seasonal Sites, 88 Overnight Sites, Dump station, Free showers, LP gas, Groceries, Laundry, Cable/tv/hookup, Snack bar, WIFI/Hot Spots, Wood for sale, Credit cards accepted | Additional Recreation: Pavillion/rec hall, Game room, Boat launch, Fish cleaning house, Themed weekends, Paved Bike Trails

To Rent: Rentals w/bathroom, Rentals w/kitchenette, Non-motorized watercraft,

Canoes, Kayaks, Rowboats | Nearby: Bike Trails, Fishing, Swimming Restrictions: Reservations Required, Quiet Time: 10:00 PM - 7:00 AM GPS Coordinates: 46°5'45"-89°43'13

CONOVER

Buckatabon Lodge and Lighthouse Inn 基 を 🗲



5630 Rush Rd., Conover, 54519 | **Phone:** 715-479-4660

Website: www.buckatabon.com | Email: info@buckatabon.com Season: 5/1 - 10/15 | Owner/Manager: Dustin & Julie Mueller

Driving Directions: From Hwy 45 N to Hwy K, W to East Buckatabon Rd, to Rush Rd 2025 Rate Range: \$27 - \$32 | Shaded and Open Sites | WACO Satisfaction Guarantee

Limited Accessibility for people with disabilities. Please call for specifics.

Sites and Services: 61 Total Sites, 51 Full Hookups, 10 Water/Elec Hookups, 2 Pull Throughs, 51 Seasonal Sites, 10 Overnight Sites, Free showers, Restaurant/bar, WIFI/ Hot Spots, Wood for sale | Additional Recreation: Game room, Bait, Boat launch, Fish cleaning house, ATV trails, Bike Trails

To Rent: Housekeeping rentals, Motorized watercraft, Non-motorized watercraft, Pontoon boat, Boats, Motors | Nearby: Dining, Casino, Children's Museum Restrictions: Reservations Required, Quiet Time: 11:00 PM - 7:00 AM

CRANDON

Holly Wood Hill Campground & RV



10209 Kemp Lane, Crandon, 54520 | Phone: (715) 212-3308

Website: hollywoodhillcampgroundrv.com Email: crandonsaloonevents@gmail.com

Season: May 1 - Oct 15 | Owner/Manager: Brandi & Zane Roberts

Driving Directions: Follow US 8 to County Rd S, turn onto Kemp Lane off Cty Rd S. 2025 Rate Range: \$30 - \$60

Campground & Event Venue | WACO Satisfaction Guarantee

Sites and Services: 44 Total Sites, 44 Water/Elec Hookups, 10 Seasonal Sites, 34 Overnight Sites, Dump station, Pay showers, LP gas, Groceries, Restaurant/bar, Snack bar, WIFI/Hot Spots, Wood for sale, ATM, Credit cards accepted

Additional Recreation: Pavillion/rec hall, Game room, ATV trails, Snowmobile trails, Crandon Saloon, Events listed on Website

To Rent: Sleeping cabins, Rentals w/bathroom, Rentals w/kitchenette, 2 Sleeping Cabins, 2 Rentals w/Kitchenette

Restrictions: Quiet Time: 12:00 PM - 7:00 AM

CRIVITZ

Noquebay Resort 🚨 🐱 🐔



N7900 Noquebay Rd, Crivitz, 54114 | Website: noquebayresort.com

Email: info@noquebayresort.com | Season: Apr - Oct | Owner/Manager: Amanda Popp Driving Directions: From Hwy 141, East on Co Rd W, Left on Co Rd GG, left on

Noquebay Rd | Lakeshore, Fishing, Boating, Beach Sites and Services: 19 Total Sites, 19 Full Hookups, 19 Seasonal Sites, Restaurant/

bar, WIFI/Hot Spots Additional Recreation: Boat launch, Trails, ATV trails, Snowmobile trails

To Rent: Sleeping cabins, Rentals w/bathroom, Rentals w/kitchenette, Housekeeping rentals, Motorized watercraft, Non-motorized watercraft, UTV, Snowmobile Nearby: Waterfalls, Golf, Shop

Restrictions: Quiet Time: 11:00 PM - 7:00 AM

Peshtigo River Campground, LLC 🥌 🌭 🗓 🗲



W7948 Airport Rd, Crivitz 54114

Phone: 715-854-2986 | Website: www.peshtigorivercampground.com

Email: info@peshtigorivercampground.com

Season: 5/1 - 10/15 | Owner/Manager: John, Gloria & Chad Wocelka Driving Directions: 2 miles South of Crivitz on Hwy 141 and Airport Road 2025 Rate Range: \$24 - \$39

Shaded and Open sites | WACO Satisfaction Guarantee

Limited Accessibility for people with disabilities. Please call for specifics.

Sites and Services: 112 Total Sites, 13 Full Hookups, 13 Pull Throughs, 38 Seasonal Site,s Dump station, Free showers, Laundry, Snack bar, WIFI/Hot Spots, Wood for sale, ATM, Credit cards accepted

Additional Recreation: Pavillion/rec hall, Game room To Rent: Sleeping cabins, Tubes, Canoe rentals and Tubing Nearby: Golf courses, Sand beaches, Lake fishing

Restrictions: Quiet Time: 10:00 PM, No fireworks

EAGLE RIVER

Chain O' Lakes Camping Resort 🗒 🤡 🐧 🗲





3165 Campground Rd, Eagle River, 54521

Phone: (715) 479-6708 | Website: www.colcamp.com | Email: camp@colcamp.com

Season: May – Sep | Owner/Manager: Marty & Jeanne Felesena

Driving Directions: From Eagle River, 70 E 4 miles to E Cranberry Lake Rd, go South Mostly wooded, many activities

Sites and Services: 199 Total Sites, 199 Water/Elec Hookups, 28 Pull Throughs, 160 Seasonal Sites, 39 Overnight Sites, Dump station, Free showers, LP gas, Groceries, Laundry, WIFI/Hot Spots, Wood for sale, Credit cards accepted

Additional Recreation: Pond, Pavillion/rec hall, Outdoor movies, Bait, Boat launch, Fish cleaning house, ATV trails, Snowmobile trails

To Rent: Sleeping cabins, Rentals w/bathroom, Rentals w/kitchenette, Rentals ADA compliant, Housekeeping rentals, Motorized watercraft, Non-motorized watercraft Restrictions: Reservations Required, Quiet Time: 10:00 PM - 8:00 AM

GPS Coordinates: N45° 54.872′ W089° 08.578′

Hi Pines Campground 🚨 😓 🗓



1919 US Hwy 45 N., Eagle River, 54521

Phone: (715) 479-9124 | Website: www.hipines.net | Email: info@hipines.net

Season: 5/1 - 10/15 | Owner/Manager: Karen Dugre & Mike Kocourek Driving Directions: 1 mile N of Eagle River on U.S Hwy 45

2025 Rate Range: \$31 - \$55

Entire Campground-Handicap Accessible | WACO Satisfaction Guarantee Sites and Services: 146 Total Sites, 59 Full Hookups, 77 Water/Elec Hookups, 49

Pull Throughs, 46 Seasonal Sites, 100 Overnight Sites, Dump station, Free showers, Laundry, Snack bar, WIFI/Hot Spots, Wood for sale, ATM, Credit cards accepted Additional Recreation: Pond, Pavillion/rec hall, Wagon rides, Jumping pillow, Out-

door movies, ATV trails, Themed weekends, Volleyball, Kayaks, Dog Park To Rent: Sleeping cabins, Rentals w/bathroom, Rentals w/kitchenette

Nearby: Boat launch, Boat rental, Horseback riding Restrictions: Quiet Time: 11:00 PM - 7:00 AM GPS Coordinates: Lat: 45°945122 Long: 89°248724

Peaceful Pines Resort



1875 Hat Trick Trail, Eagle River, 54521

Phone: (715) 891-9575 | Website: peacefulpinesresort.com

Email: peacefulpinesresortllc@gmail.com

Season: May – October | Owner/Manager: Chris Westfall

Driving Directions: HWY 45 to Chain O Lakes Rd to Eagle Boat Landing Rd to W.

Eagle Pines Rd to Hat Trick Trail. | WACO Satisfaction Guarantee

Limited Accessibility for people with disabilities. Please call for specifics. Sites and Services: 23 Total Sites, 23 Full Hookups, 23 Overnight Sites, Free show-

ers, Laundry, WIFI/Hot Spots, Wood for sale, Credit cards accepted Additional Recreation: Boat launch, ATV trails, Snowmobile trails, Themed weekends

To Rent: Rentals w/bathroom, Rentals w/kitchenette, Rentals ADA compliant, Motorized watercraft, Non-motorized watercraft, Free to Use Bicycles

Nearby: Eagle Lake Park, Eagle Lake Boat Launch, Eagle River Chain of Lakes Restrictions: Reservations Required, Quiet Time: 10:00 PM, Dogs must always be on a leash

FLORENCE

Camping In The Clouds 🖺 🟯 😓 🗒 🖍 🗲







4080 US-2, Florence, 54121

Phone: (715) 528-5596: Website: www.campingintheclouds.com

Owner/Manager: Brian & Tracy Huth

Driving Directions: From Green Bay; Hwy 41 to 141 to Iron Mnt., Hwy 2 to Florence 2025 Rate Range: \$35.00 - \$60.00

Large wooded sites | WACO Satisfaction Guarantee

Sites and Services: 70 Total Sites, 37 Full Hookups, 16 Water/Elec Hookups, 4 Pull Throughs, 51 Seasonal Sites, 15 Overnight Sites, Dump station, Free showers, Restaurant/bar, WIFI/Hot Spots, Wood for sale, ATM, Credit cards accepted

Additional Recreation: Indoor pool, Pond, ATV trails, Snowmobile trails, Themed weekends, Bar & Restaurant, open year round, Horseshoes

To Rent: Sleeping cabins, Rentals w/bathroom, Rentals w/kitchenette

Nearby: Waterfalls, River floats, and Lakes **Restrictions:** Reservations Required

GLEASON

Great Northern Campground

N6146 County Road H, Gleason, 54435

Phone: (715) 623-2267 | Website: http://www.greatnortherncampground.com

Email: greatnortherncampground@gmail.com

Season: May - October | Owner/Manager: Bree & Chad Theilman

Driving Directions: 16 miles NW of Antigo | 2025 Rate Range: \$26.00 - \$46.00 Clean, Friendly, Organized, Relaxing | WACO Satisfaction Guarantee

Sites and Services: 55 Total Sites, 39 Water/Elec Hookups, 16 Elec Only Hookups, Dump station, Pay showers, Public phone, Snack bar, WIFI/Hot Spots, Wood for sale, Credit cards accepted

Additional Recreation: Pond, Pavillion/rec hall, ATV trails, Sand volleyball, Walking trails, Dog run area, Gaga Ball, Cornhole, Horseshoes, Basketball

Nearby: Held's Bar, X to C Golf Course & Supper Club, MC Festival grounds

Restrictions: Quiet Time: 11:00 PM to Daylight

LAKEWOOD

Heaven's Up North Campground 🗒 👺 ங

18344 Lake John Road, Lakewood, 54138 | Phone: 715-276-6556

Website: www.heavensupnorth.com | Email: camping@heavensupnorth.com

Season: April - October | Owner/Manager: Wendy Heil

Driving Directions: From Hwy 32 in Lakewood, go 2 miles East on Cty Rd F, go

North 3 miles on Lake John Rd

2025 Rate Range: \$35.00 - \$40.00 | Beautiful Wooded Sites

Sites and Services: 117 Total Sites, 30 Water/Elec Hookups, 7 Pull Throughs, 84 Seasonal Sites, 33 Overnight Sites, Dump station, Pay showers, Offsite storage, Laundry, WIFI/Hot Spots, Wood for sale, ATM, Credit cards accepted

Additional Recreation: Game room, ATV trails, Snowmobile trails, Themed weekends, ATV access from Campground | To Rent: Sleeping cabins

Nearby: Nicolet National Forest, Northern Lights Bingo & Casino, River Rafting Restrictions: Reservations Required, Quiet Time: 11:00 PM - 8:00 AM

LANGLADE

Rocky Rips Campground, LLC

N4327 State Hwy 55, White Lake, 54491 | **Phone:** (715) 350-1411

Website: rockyripscampground.com

Email: rockyripscampground@gmail.com | Season: Memorial Day to Labor Day Driving Directions: 69 mi/1.3 hrs. NW Green Bay; 179 mi/3.3 hrs NE Madison; 269 mi/4.3 hrs E Minneapolis MN | 2025 Rate Range: Sites starting at \$45

Scenic Wooded Secluded Family | WACO Satisfaction Guarantee

Sites and Services: 30 Total Sites, 25 Water/Elec Hookups, 30 Overnight Sites, Dump station, Free showers, Wood for sale, Credit cards accepted

Additional Recreation: Nearby rafting, tubing, ATV trails | Nearby: Wolf river raft-

ing and tubing, ATV trails | Restrictions: Quiet Time: 10:00 PM - 7:00 AM

Additional Reference Listing in Wolf River Secondary Full Listing Town in White Lake GPS Coordinates: 45.783679._88.73101034

The Green's Green Acres

N4247 River Rd, Marinette, 54143 | Phone: (715) 789-2130

Season: May 1st | Owner/Manager: Hank Green

Driving Directions: Just off HWY 64, 6 miles West of Marinette 2025 Rate Range: \$25.00 Per Night | WACO Satisfaction Guarantee

Sites and Services: 50 Total Sites, 50 Water/Elec Hookups, 20 Pull Throughs, 20 Seasonal Sites, 10 Overnight Sites, Dump station, Free showers, Offsite storage,

Laundry, Restaurant/bar, Wood for sale

Additional Recreation: Pavillion/rec hall, Wagon rides, Snowmobile trails, Themed weekends, Music Festivals, Halloween Bash | Nearby: Fishing, Golf, Waterfalls

MINOQUA

Patricia Lake Campground 🚨 😓 🕮 🗲

8508 Camp Pinemere Rd, Minocqua, 54548 | Phone: 715-356-3198

Website: www.patricialakecampground.com | Email: plc2camp@gmail.com Season: 5/1 - 10/15 | Owner/Manager: David & Joy Taber / Jeff & Tanya Taber Driving Directions: From Hwy 51 N to left 70W, 2 1/2 miles to Camp Pinemere Rd, left 1/2 mile to sign | 2025 Rate Range: \$35.00 -\$54 | Lakeside, Wooded, Grassy Sites and Services: 100 Total Sites, 84 Full Hookups, 13 Water/Elec Hookups, 5 Pull Throughs, 60 Seasonal Sites, 40 Overnight Site, s Dump station, Pay showers, Offsite storage, LP gas, Groceries, Laundry, Cable/tv/hookup, WIFI/Hot Spots, Wood for sale, Credit cards accepted | Additional Recreation: Pavillion/rec hall, Outdoor movies, Fishing, Bait, Boat launch, ATV trails, Pickleball – Dog Park - Dog Beach

To Rent: Housekeeping rentals, Non-motorized watercraft, KAYAKS

Nearby: Wildlife park, casino, golf

Restrictions: Quiet Time: 11:00 PM to 8:00 AM, Dogs - Limit 2 - No Aggressive dogs GPS Coordinates: Lat: 45.87697 Long: 89.75629 See Ad This Page.

MOUNTAIN

Spur of the Moment Ranch

14221 Helen Lane, Mountain, 54149

Phone: (715) 276-3726 | **Fax:** (715) 276-2946 | **Website:** www.spurofthemomen-

tranch.org | Email: annm@spurofthemomentranch.org Season: 5/1 - 10/31 | Owner/Manager: Ann Maletzke

Driving Directions: From 32/64, turn on to Kingston Road to the end, left on Helen

Lane. | 2025 Rate Range: Cabins \$80-\$210; Campsites \$50

National forest, Trails, Chute Pond Additional Recreational area. Limited Accessibility for people with disabilities. Please call for specifics.

Sites and Services: 13 Total Sites, 5 Water/Elec Hookups, 5 Overnight Sites, Dump station, Free showers, WIFI/Hot Spots, Wood for sale, Credit cards accepted

Additional Recreation: ATV trails, Snowmobile trails, Direct trail access ATV's, UTV's, Horses, Snowmobiles. Trails for x-Country skiing, shoe-shoeing, Carriage Rides, Horseback riding lessons, Donkey Encounters at Ranch.

To Rent: Sleeping cabins, Rentals w/bathroom, Rentals w/kitchenette, Housekeeping rentals, Log and Rustic Cabins, Log Cabins have bathrooms, kitchenettes, fireplaces. Season - Year Round

Restrictions: Reservations Required, Quiet Time: 10:00 PM - 8:00 AM, All rentals Minimum 2 days

GPS Coordinates: 45.1411159-88.471501 See Ad Page 16.

PELICAN LAKE

Christian's Campground 🔀 🕅 🗲

472 Eagle Lake Rd, Pelican Lake, 54463 | **Phone:** (715) 490-1900

Email: tammic5957@gmail.com | Season: May to October (weather permitting) |

Owner/Manager: Mike & Tammi Christian

Driving Directions: From US 45, Cty Rd B, 1 mile to Cty Rd G, right 1.5 miles, left on

Eagle Lake Rd | 2025 Rate Range: Seasonal: \$1107.75 w/tax Musky Lake Fishing (Nearby) | WACO Satisfaction Guarantee

Limited Accessibility for people with disabilities. Please call for specifics.

Sites and Services: 25 Total Sites, 24 Full Hookups, 1 Water/Elec Hookups, Dump station, Pay showers, LP gas | Additional Recreation: Pond, Pavillion/rec hall, ATV

trails | Nearby: Restaurants, Casinos, Wildlife park **Restrictions:** Reservations Required

Pelican Lake Campground

2060 Cty Rd Q, Pelican Lake, 54463 | **Phone:** (715) 487-4600

Website: www.pelicanlakec.com | Email: pelicanlakecampground@gmail.com |

Season: 5/1 - 10/15 | Owner/Manager: Dave & Judy Hill, Brittnie Hill

Driving Directions: From Antigo Hwy 45 N to Pelican Lake, County Rd Q West 1 1/4 miles | 2025 Rate Range: \$43.00 | Grassy, Shaded, Open Sites | WACO Satisfac-

Limited Accessibility for people with disabilities. Please call for specifics.

Sites and Services: 100 Total Sites, 70 Full Hookups, 30 Water/Elec Hookups, 91 Seasonal Sites, 9 Overnight Sites, Dump station, Pay showers, Laundry, WIFI/Hot Spots, Wood for sale

Additional Recreation: Pavillion/rec hall, Game room, Outdoor movies Fishing, Boat launch, ATV trails, Themed weekends, Docking, Lake Access, Volleyball, Shuffleboard, Horseshoes, Pickleball courts | To Rent: Non-motorized watercraft, Pedal carts, Wood & Ice For Sale | Nearby: UTV Trails, Dining, Casino's

Restrictions: Quiet Time: 10:00 PM - 8:00 AM, 3 day minimum on holidays **GPS Coordinates:** Lat: 45.51927 Long: 89.18437

Weaver's Resort & Campground 🚨 🤡 🗲

1001 Weaver Rd., Pelican Lake, 54463 | Phone: 715-487-5217

Website: www.weaversresort.com | Email: weaversresort@yahoo.com

Season: May-October | Owner/Manager: Jean Weaver-Sharon, Wendy & Rick Lowe Driving Directions: 1 mile N of Pelican Lake on Hwy 45, left on Cty Q, follow Weaver signs 3 miles | 2025 Rate Range: \$40.00 and Up

Lakeside - Wooded and Grassy | WACO Satisfaction Guarantee

Limited Accessibility for people with disabilities. Please call for specifics. Sites and Services: 47 Total Sites, 45 Full Hookups, 2 Water/Elec Hookups, 1 Pull

Through, 37 Seasonal Sites, 10 Overnight Sites, Dump station, Free showers, Public phone, WIFI/Hot Spots, Wood for sale

Additional Recreation: Boat launch, Fish cleaning house, ATV trails, Docking, Watermats, Horseshoes, Basketball, 3,585 acre lake, Ice for sale

To Rent: Sleeping cabins, Rentals w/bathroom, Rentals w/kitchenette, Housekeeping rentals, Non-motorized watercraft, Rowboats, Canoes.

Nearby: Casino, Dining, Golf, ATV Trails





Family Campground for Tents, PopUps & RVs! We invite you to come camping, to relax

and enjoy the beauties of Wisconsin's North Country; the woods, the water, and the wildlife in beautiful Minocqua, WI.

QUALITY CAMPING

Large, shaded sites · Rain shelter · Hot showers · Laundromat Sanitary dump station · Water/Electric/CATV hookups · Sewer hookups Seasonal Sites available · Wood, Ice & Snacks · WI-FI and LP Gas

RECREATION

Basketball Court · Fitness Room · Shuffleboard · Pickleball Fishing · Playground · Beach · Rowboat

NEARBY

Bearskin Biking Trail · Golf 9 & 18 Holes · Wildlife Park · Horseback Riding Lumberjack Show · Variety of Restaurants · Art, Craft & Gift Shops · Casino

8508 Camp Pinemere Road • Minocqua, WI 54548 • 715-356-3198 plc2camp@gmail.com



PICKERAL

Lily River RV Park and Cabins LLC 🕅 🗲

7791 Jones Lane, Pickerel, 54465 | **Phone:** (920) 655-1976 Season: Summer | Owner/Manager: Kathy Starbuck

Driving Directions: 52 to DD North on DD, straight into Woodlawn Rd to Jones Lane 2025 Rate Range: \$1500 Seasonal / \$50 Nightly | Seasonal, Quiet, Small, Friendly

Sites and Services: 18 Total Sites, 18 Full Hookups, 18 Seasonal Sites Additional Recreation: Boat launch, ATV trails, Snowmobile trails

Nearby: Lily River, UTV Trails, Bar/Restaurant Restrictions: Quiet Time: 11:00 PM - 7:00 AM GPS Coordinates: 45.407155 - 88.826508

PORTERFIELD

Diamond Lake Campground LLC 基 🌭 🐻 🗲 W5449 Loomis Road, Porterfield, 54159

Phone: (715) 789-2113 | Website: www.diamondlakecampground.com

Email: camp@diamondlakecampground.com

Season: May 1st - October 12th, 2025 | Owner/Manager: Joe & Jenn Zirbel Driving Directions: From Green Bay 41 N to 141 N to County Rd P, turn right to county W, turn left to Loomis road, turn right 3.6 miles to campground entrance 2025 Rate Range: \$46.00 - \$50.00 per night in RV Sites

Spacious, clean, family camping | WACO Satisfaction Guarantee Limited Accessibility for people with disabilities. Please call for specifics.

Sites and Services: 73 Total Sites, 3 Full Hookups, 5 Pull Through, 42 Seasonal Sites, 31 Overnight Sites, Dump station, Pay showers, Groceries, Wood for sale, ATM Additional Recreation: Pond, Ball diamond, Pavillion/rec hall, Wagon rides, Jumping pillow, Bait, Soccer field, Baseball, Water toys, Mini Golf

To Rent: Sleeping cabins, Non-motorized watercraft, Golf carts, 2 Cabins & 1 Yurt Nearby: Porterfield Country Festival, DeYoung's Family Zoo, Waterfalls

Restrictions: Reservations Required, Quiet Time: 10:00 PM - 8:00 AM, Pets are only allowed in the RV sites & for walks on the roadway. They are not allowed in any other areas

RHINELANDER

Lake George Campsite 🚨 😓 🕅

4006 Bassett Road, Rhinelander, 54501 | Phone: 715-362-6152

Website: www.lakegeorgecampsite.com | Email: mail@lakegeorgecampsite.com

Season: May-October | Owner/Manager: Carmen & Jesse Tank **Driving Directions:** 5 miles East of Rhinelander on County P

2025 Rate Range: \$28.00 - \$36.00 50+ Year of Quality Camping & Service! WACO Satisfaction Guarantee

Sites and Services: 35 Total Sites, 35 Water/Elec Hookups, 20 Seasonal Sites, 15 Overnight Sites, Dump station, Pay showers, Restaurant/bar, Snack bar, WIFI/Hot Spots, Wood for sale, ATM, Credit cards accepted

Additional Recreation: Game room, Fish cleaning house, ATV trails, Full Liquor Bar

To Rent: Non-motorized watercraft

Nearby: Horseback riding, Golf course, Casinos

Restrictions: Reservations Required, Quiet Time: 10:00 PM - 8:00 AM

GPS Coordinates: N 45° 36.140′ W 089° 42.7′

SILVER CLIFF

Silver Cliff Camp 👺 🖼 ሽ

W14301 Hwy C, Silver Cliff, 54104

Phone: 262-366-1376 | Website: www.silvercliffcamp.com | Email: dkazik5@gmail. com | Season: May - Oct | Owner/Manager: John & Denise Kazik

Driving Directions: From Lakewood take Hwy F to Hwy C, into Silver Cliff township, 14 miles east of Lakewood, 24 miles west of Crivitz on Cty Rd C

All Wooded Seasonal Sites

Sites and Services: 43 Total Sites, 43 Seasonal Sites, WIFI/Hot Spots, Wood for sale,

Additional Recreation: Pavilion/rec hall, Game room, Horseshoe, Volleyball, Basketball, Nature walking trails

To Rent: Rentals w/kitchenette, 3 cabins Nearby: Whitewater rafting, fishing, ATV Trails

Restrictions: Quiet Time: 10:00 PM - 8:00 AM, No pets in cabins

Wildman Adventure Resort 🕮 🕅 🗲

N12080 Allison Lane, Silver Cliff, 54104

Phone: (715) 757-2938 | Website: Wildmanresort.com Email: Reservations@wildmanresort.com Season: April - Oct. | Owner/Manager: Ken Neumann

Driving Directions: 1 1/2 Hours north of Green Bay, WI | 2025 Rate Range: \$28.00

- \$38.00 | Riverside Campsites on Peshtigo River

Sites and Services: 14 Total Sites, 1 Water/Elec Hookups, 14 Overnight Sites, Free showers, WIFI/Hot Spots, Wood for sale, Credit cards accepted

Additional Recreation: Pavilion/rec hall, Fishing, Guided Adventures, Whitewater Rafting | To Rent: Sleeping cabins, Rentals w/bathroom, Rentals w/kitchenette, Housekeeping rentals, Non-motorized watercraft

Nearby: Lakewood, Athelstane, Crivitz

Restrictions: No Pets, Reservations Required, Quiet Time: 11:00 PM - 7:00 AM, No Fireworks, No generators..

ST. GERMAIN

Lynn Ann's Campground 🥌 😓 🗲

1597 S Shore Dr., St. Germain, 54558 | Phone: 715-542-3456 | Website: www.lynnannscampground.com | Email: lynnannscampground@gmail.com

Season: May – October | Owner/Manager: Jeremy & Angie Ceranski Driving Directions: From Hwy 51 N, take 70 E, 8.5 miles entrance on left

2025 Rate Range: \$39.00 - \$68.00

Family camping on Big Saint Germain Lake, Beautiful, clean

Sites and Services: 112 Total Sites, 26 Full Hookups, 42 Water/Elec Hookups, 1 Elec Only Hookup, 8 Pull Throughs, 37 Seasonal Sites, 75 Overnight Sites, Dump station, Pay showers, LP gas, Groceries, Laundry, WIFI/Hot Spots, Wood for sale, Credit cards accepted | Additional Recreation: Jumping pillow, Bait, Boat launch, Basketball,

Pickleball, Kayaking, Paddleboarding, Ice-Cream, General Store To Rent: Housekeeping rentals, Motorized watercraft, Non-motorized watercraft, Tubes, Pedal carts, Pontoons, Fishing Boats, Row Boats

Nearby: Paved Bike Trail, System, Hiking, ATV Trails

Restrictions: Reservations Required, Quiet Time: 10:00 PM - 7:00 AM, No boat/ trailer parking on campsites

THREE LAKES

Three Lakes Campground 🚨 🤡 🕅 🗲 1021 Wisconsin Hwy 32, Three Lakes, 54562

Phone: (715) 546-3520 | Website: http://www.threelakescampground.com/

Email: threelakescampground@gmail.com

Season: May - Oct | Owner/Manager: Steve Skoug Driving Directions: East of Three Lakes, WI on UW Hwy 32

Mostly Wooded - Many Activities | WACO Satisfaction Guarantee

Sites and Services: 123 Total Sites: 10 Full Hookups, 1 Pull Through, 120 Seasonal Sites, 3 Overnight Sites, Pay showers, Laundry

Additional Recreation: Pavilion/rec hall, Boat launch, Fish cleaning house, ATV trails, Snowmobile trails | To Rent: Rentals w/bathroom, Rentals w/kitchenette, Pontoon Rentals | Nearby: Winery, Lakes, Golf

Restrictions: Reservations Required, Quiet Time: 10:00 PM-8:00 AM













TOMAHAWK

Maple Bear Campground 🗒 😓 🗒 🦍 🗲

N9350 Cty Rd H, Tomahawk, 54487

Phone: (715) 453-5103 | Website: www.maplebearcampground.com

Email: maplebearcampground@gmail.com

Season: 05/05 - 10/05 | Owner/Manager: Tim & Tallie Kloehn

Driving Directions: Take US/Hwy 51 to exit 229, Cty Rd D, then head east, turn

2025 Rate Range: \$35 - \$55 - Lodging \$125.00 | Beautiful Up North Forest Sites and Services: 68 Total Sites, 23 Water/Elec Hookups, 6 Pull Throughs, 35 Seasonal Sites, 32 Overnight Sites, Dump station, Pay showers, LP gas, Laundry,

Restaurant/bar, Wood for sale, ATM, Credit cards accepted

Additional Recreation: Pond, Game room, Outdoor movies, Bait, Fish cleaning house, ATV trails, Snowmobile trails, Themed weekends

To Rent: Sleeping cabins, Rentals w/bathroom, Rentals w/kitchenette

Nearby: East of Tomahawk

Restrictions: Quiet Time: 11:00 PM - 9:00 AM, Pets on a leash

WHITE LAKE

Rocky Rips Campground, LLC N4327 State Hwy 55, White Lake, 54491

Phone: (715) 350-1411 | Website: rockyripscampground.com

Email: rockyripscampground@gmail.com | Season: Memorial Day to Labor Day| Driving Directions: 69 mi/1.3 hrs. NW Green Bay; 179 mi/3.3 hrs NE Madison; 269 mi/4.3 hrs E Minneapolis MN | 2025 Rate Range: Sites starting at \$45 Scenic Wooded Secluded Family | WACO Satisfaction Guarantee

Sites and Services: 30 Total Sites, 25 Water/Elec Hookups, 30 Overnight Sites,

Dump station, Free showers, Wood for sale, Credit cards accepted Additional Recreation: Nearby rafting, tubing, ATV trails

Nearby: Wolf river rafting and tubing, ATV trails Restrictions: Quiet Time: 10:00 PM - 7:00 AM GPS Coordinates: 45.783679._88.73101034



Phone: 715-484-8908 | Website: 9mileresort.com | Email: 9mileasr@gmail.com

Season: year round | Owner/Manager: Shannon & Tim Nelson 2025 Rate Range: \$15-\$50 | Family Fun Adventure Relax

Sites and Services: 65 Total Sites, 65 Full Hookups, 45 Seasonal Sites, 20 Overnight Sites, Dump station, Pay showers, Laundry, Restaurant/bar, WIFI/Hot Spots, Wood for sale, ATM, Credit cards accepted

Additional Recreation: Pavilion/rec hall, ATV trails, Snowmobile trails

To Rent: Sleeping cabins

Nearby: rafting, golfing, horse trails

Restrictions: Quiet Time: 11:00 PM - 8:00 AM

Boulder Lake Lodge Resort LLC 🟯 🤡 🐻 🦍 🧲

17250 Boulder Lake Lane, White Lake, 54491

Phone: (715) 820-6100 | Website: www.boulderlakelodge.com

Email: fun@boulderlakelodge.com | Owner/Manager: Jim & Patricia Kaliska Sites and Services: 40 Total Sites, 32 Full Hookups,, 8 Water/Elec Hookups 32 Seasonal Sites, 8 Overnight Sites, Dump station, Pay showers, Offsite storage, Restaurant/bar, WIFI/Hot Spots, Wood for sale, ATM, Credit cards accepted

Additional Recreation: Game room, Boat launch, ATV trails, Snowmobile trails,

Themed weekends To Rent: Kayaks

Nearby: Wolf River Rafting, UTV/ATV Trails, Golf Course

Restrictions: Reservations Required, Quiet Time: 10:00 PM - 9:00 AM, Some dog

breed restrictions.

WOODRUFF

Indian Shores RV Resort & Campground 🗒 🏯 🤡 🖫 👔 🐔 7750 Indian Shores Rd PO Box 35 Woodruff, 54568

Phone: 715-356-5552 | Fax: 715-356-1146

Website: www.indian-shores.com | reservations.indianshores@gmail.com

Email: Reservations.indianshores@gmail.com

Season: 5/1 - 10/15 | Owner/Manager: Wayne Buck, Mgr - Christopher K./Daniel

M.(Owners) | Driving Directions: 5 miles SE of Woodruff on Hwy 47

2025 Rate Range: \$49.00 - \$79.00 | WACO Satisfaction Guarantee Sites and Services: 185 Total Sites, 173 Full Hookups, 12 Water/Elec Hookups, 4 Pull Through, 73 Seasonal Sites, 112 Overnight Sites, Free showers, Offsite storage, Groceries, Laundry, Cable/tv/hookup, Restaurant/bar, WIFI/Hot Spots, Worship service,

Wood for sale, ATM, Credit cards accepted Additional Recreation: Pavilion/rec hall, Outdoor movies, Boat launch, Fish cleaning house, ATV trails, Snowmobile trails, Themed weekends, Mini golf, Shuffle board, Tennis, Volleyball, Basket Ball, Horse shoe pit, Disc golf, Gaga Ball, Bocce Ball

To Rent: Housekeeping rentals, Motorized watercraft, Non-motorized watercraft

Nearby: Golf course, Water sports, Shopping

Restrictions: Reservations Required, Quiet Time: 10:30 PM - 8:00 AM

GPS Coordinates: Long: N 45° 50.754 Lat: W 89° 38.356

LWISCONSIN VER COUNT See Ad Sites Page Al's Fox Hill RV Park and Campground, Wisconsin Dells 38 165 Arrowhead RV Campground, Wisconsin Dells 38 358 Blue Lake Community Seasonal Campground, Wisconsin Dells 38 50 Bonanza Campground & RV Resort, Wisconsin Dells 38 156 Buckhorn Campground Resort, Necedah 30 238 **Buffalo Lake Camping Resort, Montello** 25 110 Castle Rock Hideaway, Mauston 22 12 Castle Rock Lake Campground, Necedah 30 87 Chapparal Campground LLC, Wonewoo 189 39 Crystal Lake Campground & RV Park-Campground, Lodi 20 304 22 Deep Lake Campground, Oxford 31 62 20 Dell Pines Campground, Baraboo 155 38 Dells Camping Resort, Wisconsin Dells 38 186 39 Docs Bunkhouse, Merrillan 22 150 Duck Creek Campground, Pardeeville 23 31 136 Duck Inn RV Park, Montello 25 22 Edge 'O Dells Camping & RV Resort, Wisconsin Dells 39 78 **Emrick Lake Campground & Resort, Oxford** 31 417 Glacier Valley Campground, Cambria 20 130 25 Holiday Shores Campground & Resort, Inc, Wisconsin Dells 39 600 34 Indian Trails Campground, Pardeeville 24 31 333 Kilby Lake Campground, Montello 25 124 25 255 Lake Arrowhead Campground, Montello 21 30 30 Lake Du Bay Shores Campground, Mosinee 170 Lakeside Campground, Montello 25 116 Lakeside Fire Campground & Waterpark, Nekoosa 31 200 Lake Wisconsin Campground, Poynette 37 164 Merry Mac's Campground, Merrimac 22 273 64 30 Moonlite Trails Campground, LLC, Necedah 39 Nature's Touch Campground RV Park, Wisconsin Dells 39 111 Oasis Campground & Waterpark, Hancock 20 166 Ox Creek Resort, Montello 30 29 Pine Cove Resort, New Lisbon 31 82 Pineland Camping Park, Big Flats 20 198 18 Pride of America Camping Resort, Pardeeville 37 439 Ridgewood On The River, Plover 37 111 River Bay Premier Camping Resort, Lyndon Station 22 280 35 37 44 River's Edge Campground, Stevens Point 265 Rustic Ridge Resort, Friendship 20 66 Shangri-La Campground, Lyndon Station 22 237 Sherwood Forest Camping & R.V. Park, Wisconsin Dells 39 185 Silver Springs Campground, LLC, Rio 37 285 Skillet Creek Campground, Baraboo 20 229 Sky High Camping Resort, Portage 37 281 36 Sleepy Dragon Campground, Rio 37 135 Smokey Hollow Campground, Lodi 22 290 33/BC St. Joseph Resort, Necedah 30 40 Stones Throw Glamping 20 100 Summer Hideaway RV Campground Resort, Necedah 31 269 Vista Royalle Campground, Bancroft 20 19 300 Western Woods Campground, Wisconsin Dells 39 110 Wilderness Campground, Montello 30 438 26/27 Winding River Campground, New Lisbon 31 68 WTA Canpground (Formally Homegrounds RV Park), Nekoosa 129 31 Yogi Bear's Jellystone Park, Wisconsin Dells 39 245 Yukon Trails Camping & RV Resort, Lyndon Station 22 245



Ranked #8 in the US by USA Today!

Featuring

Pineland Grille, Kids Clubhouse, Mini Golf, Jumping Pillow, Heated Pool, Theme Weekends & Activities, Campstore, and so much more!



www.pinelandcamping.com



Located with-in the park:

PAR & Castoward

Full Bar & Restaurant, Live Entertainment, Meat Raffles, & more!

© 2023 Pineland Camping Park. Pineland Camping Park and the Pineland Grille are owned and operated by Mehring Hospitality Group, ELC.

MAKING MEMORIES ONE CAMPSITE AT A TIME



ISTA ROYA MPGRO



8025 Isherwood Road Bancroft, Wisconsin 54921

www.VistaRoyalle.com 715.335.6860

















Woodall Rated 5W/5W

Water, Electric, & Full Hookup Sites

1 & 2 Bedroom Deluxe Cabins

Themed Weekends with Scheduled Activities

Laundry Facilities **Multiple Bath Houses**

18 hole Mini Golf Course

Camp Store Snack Shop **Sheltered Pavilion**

Rates include the use of all amenities:

Swimming Beach **Basketball Court** Pickle Ball Court Horseshoes Shuffleboard Sand Volleyball Jumping Pillow Playground Fishing Pond

"This is best place to camp" Nancy M

"Our first stay will not be our last!" "Campground is clean and well maintained." "Staff is amazing! " Terry G

"It's just an awesome peaceful place " Olga J

BANCROFT:

Vista Royalle Campground 🕌 👺 🐻 🧲



8025 Isherwood Rd., Bancroft, 54921 | Phone: 715-335-6860

Website: www.vistaroyalle.com | Season: 4/15 - 10/15 | Owner/Manager: Scott Kollock | Driving Directions: 16 miles S of Stevens Point, off Hwy 39/51, exit 143, 1/2 mile E on Co. W, 1 mile N on Isherwood Rd

2025 Rate Range: \$40.00 - \$65.00

Shaded and open sites | WACO Satisfaction Guarantee

Limited Accessibility for people with disabilities. Please call for specifics.

Sites and Services: 300 Total Sites, 200 Full Hookups, 100 Water/Elec Hookups, 25 Pull Throughs, 150 Seasonal Sites, 150 Overnight Sites, Dump station, Free showers, Offsite storage, LP gas, Groceries, Laundry, Public phone, Snack bar, WIFI/Hot spots, Wood for Sale, ATM, Credit cards accepted

Additional Recreation: Pond, Pavillion/rec hall, Game room, Jumping pillow, Bait, ATV trails, Themed weekends, Cold river mining, Shuffleboard, Pickleball, Horseshoes, Mini golf | To Rent: Rentals w/bathroom, Rentals w/kitchenette, Rentals ADA compliant, Deluxe cabins | Nearby: Golf courses, Green Circle, Wisconsin River | Restrictions: Quiet Time: 11:00 PM See Ad Page 19.

BARABOO:

Dell Pines Campground 🗒 🤡 🛅 🦍

E10562 Shady Lane Road, Baraboo, 53913 | Phone: 608-356-5898 Website: www.dellpines.com | Email: camp@dellpines.com Season: 04/18 - 10/06 | Owner/Manager: Rob & Kara Traxler

Driving Directions: From I-90/94 exit 92 left to Baraboo, Exit 214 left to stop light, Left on Business 12 Cty Trunk BD, 1Mile, left on Shady Lane Rd. Campground on right side 3/4 mile | **2025 Rate Range:** \$39.00 - \$235.00

Family Friendly, Peaceful, Wooded | WACO Satisfaction Guarantee

Sites and Services: 155 Total Sites, 69 Full Hookups, 72 Water/Elec Hookups, 20 Pull Throughs, 60 Seasonal Sites, 95 Overnight Sites, Dump station, Free showers, Offsite storage, Groceries, Laundry, Snack bar, WIFI/Hot Spots, Worship service, Wood for sale, Credit cards accepted

Additional Recreation: Pavillion/rec hall, Game room, Themed weekends, Mini Golf, Pickle ball, Barrel Train Rides, Located on ATV Trails

To Rent: Sleeping cabins Rentals w/bathroom, Rentals w/kitchenette Nearby: Wisconsin Dells, Mirror Lake State Park, Devils Lake State Park Restrictions: Quiet Time: 11:00 PM - 8:00 AM, No smoking in Rental Units

Secondary Full Listing: Town in Wisconsin Dells

GPS Coordinates: 43.62748-89.770958

Skillet Creek Campground 🟯 🌭 🗓 🐧 🗲

E11329 State Rd 136, Baraboo, 53913 | Phone: (608) 356-4877

Website: www.skilletcreekcampground.com | Email: skilletcreekcampground@ gmail.com | Season: Mid Apr - Mid Oct | Owner/Manager: Chris & Lea Ann Gieck Driving Directions: 1 mile from Devil's Lake on State Rd 136

2025 Rate Range | Season: April 15- October 10 | Campground by Devil's Lake Sites and Services: 229 Total Sites, 132 Full Hookups, 22 Water/Elec Hookups, 7 Elec Only Hookups, 14 Pull Throughs, 108 Seasonal Sites, 121 Overnight Sites, Dump station, Free showers, Groceries, Laundry, Snack bar, WIFI/Hot Spots, Wood for sale, Credit cards accepted

Additional Recreation: Pond, Pavillion/rec hall, Game room, Jumping pillow, Outdoor movies, Bait, Themed weekends, Friday night movie nights, Memorial -Labor Day | To Rent: Sleeping cabins, Rentals w/bathroom, Rentals w/kitchenette, Rentals ADA compliant, Pedal carts, 5 Cabins, Bikes

Nearby: Devil's Lake, Wisconsin Dells, Baraboo

Restrictions: Quiet Time: 10:30 PM

Stones Throw Glamping 🚨 🌭 🗓 🥻 🥌

S5746 Point of Rocks Rd, Baraboo, 53913 | Phone: (608) 937-9429

Season: April-Nov (limited in winter) | Owner/Manager: Gregg Dahlgren

Driving Directions: 50 miles west of Madison, on US Hwy 14

2025 Rate Range: \$17-\$32 | Excellent fishing nearby | WACO Satisfaction Guarantee Limited Accessibility for people with disabilities. Please call for specifics.

Sites and Services: 100 Total Sites, 90 Water/Elec Hookups, 30 Pull Throughs, 50 Seasonal Sites, 50 Overnight Sites, Dump station, Free showers, LP gas, Groceries, Laundry, Public phone, Wood for sale, Credit cards accepted

Additional Recreation: Pond, Pavillion/rec hall, Game room, ATV trails, Themed weekends, Escorted Day long fishing trips - Minimum 4 people

To Rent: Sleeping cabins, Tubes, ATV'S-Kids Rides & owner Nearby: ATV trail, House on the Rock, American Players Theater

Restrictions: Quiet Time: 10 PM - 7:30 AM

BIG FLATS:

Pineland Camping Park 💹 🌭 🗓

916 Hwy 13, Big Flats, 54613 | Phone: (608) 564-7818

Website: pinelandcamping.com | Email: info@pinelandcamping.com Season: April – October | Owner/Manager: Chris & Shannon Mehring/Mary Loomis (Office Mgr) | Driving Directions: Located on Hwy 13, 20 miles south of Wisconsin Rapids/40 miles north of the Wisconsin Dells.

2025 Rate Range: \$45.00 to \$100.00

Getaway From the Everyday | WACO Satisfaction Guarantee

Sites and Services: 198 Total Sites, 19 Full Hookups, 198 Water/Elec Hookups, 9 Pull Throughs, 123 Seasonal Sites, 75 Overnight Sites, Dump station, Pay showers, LP gas, Groceries, Laundry, Restaurant/bar, Snack bar, WIFI/Hot Spots, Wood for sale, ATM Credit cards accepted

Additional Recreation: Pavillion/rec hall, Game room, Wagon rides, Jumping pillow, Outdoor movies, Amusement rides, ATV trails, Themed weekends, Dog park, Mini Golf, Tie-dye & More! | To Rent: Sleeping cabins, Rentals w/bathroom, Rentals w/kitchenette, Rentals ADA compliant, Housekeeping rentals, Golf carts, Bikes Nearby: Lake Petenwell, Dyracuse Recreation Park (ATV/UTV/Motocross Recreation

park), Sand Valley Golf Resort Restrictions: Reservations Required, Quiet Time: 11:00 PM to 8:00 AM

GPS Coordinates: 44.124447-89.807793 See Ad Page18.

Glacier Valley Campground 🚨 🤛 🗓 🐧





N8129 Larson Rd, Cambria, 53923 | Phone: (920) 348-5488

Website: www.glaciervalleycampground.com Email: info@glaciervalleycampground.com

Season: 4/15 - 10/15 | Owner/Manager | Richard Chandler & Diane Thomson **Driving Directions:** take route 33 West from Cambria to Larson Rd (approx 5 miles)

2025 Rate Range: \$28.00 - \$58.00/night, Cabin \$98.00-\$128.00/night Family Oriented, Wooded, Quiet | WACO Satisfaction Guarantee

Sites and Services: 130 Total Sites, 130 Water/Elec Hookups, 9 Pull Throughs, 62 Seasonal Sites, 68 Overnight Sites, Dump station, Free showers, Offsite storage, LP gas, Groceries, Laundry, Wood for sale, Credit cards accepted

Additional Recreation: Pond, Pavillion/rec hall, Themed weekends, Disc Golf Course (9 Holes), mini golf | To Rent: Sleeping cabins, Rentals w/bathroom, Rentals w/kitchenette, Golf carts | Nearby: Wisconsin Dells, Amish Shops, Golf

Restrictions: Quiet Time: 11:00 PM - 8:00 AM, Pets on Leash GPS Coordinates: 43.573554 -89.189968 See Ad Page 25.

FRIENDSHIP:

Rustic Ridge Resort 🚨 😓 🕅 🗲

2230 Town Rd, Friendship, 53934 | Phone: (608) 339-6300

Campground Fax: (608)339-6300 | Website: www.rusticresortwi.com

Email: rusticridgeresortwi@gmail.com

Season: April 15 to October 15 | Owner/Manager: Clint Evans

Driving Directions: 190/94 exit 69, East on Hwy 82 to Hwy Z, left on Hwy Z (12

miles) left on Dover Dr., right on Blackhawk St.

2025 Rate Range: \$2300.00 | Lake Front RV Resort | WACO Satisfaction Guarantee Limited Accessibility for people with disabilities. Please call for specifics.

Sites and Services: 66 Total Sites, 66 Full Hookups, 61 Seasonal Sites, 5 Overnight Sites, Restaurant/bar, Snack bar, WIFI/Hot Spots, Wood for sale, ATM, Credit cards accepted | Additional Recreation: Game room, Boat launch, ATV trails, Snowmobile trails, Beach Bar, Jumbo Jenga, Cornhole, Volleyball

To Rent: Sleeping cabins, Rentals w/bathroom

Restrictions: Quiet Time: 11:00 PM | Secondary Full Listing Town in FRIENDSHIP GPS Coordinates: 43.932605-89.946206

HANCOCK:

Oasis Campground & Waterpark A398 Elizabeth Lane, Hancock, 54943 | Phone: (715) 249-3322

Website: oasishancock.com | Email: oasishancock@yahoo.com

Season: 5/1 - 10/1 | Owner/Manager: Ryan Davis, Troy Clendenning, Laura Bliven Driving Directions: From Exit 131 off I-39/Hwy 51 (Hancock Exit) on County Rd V, 1/8 mile west, first right turn to the right

2025 Rate Range: \$45.00 - \$180.00 | Love Your Getaway! | WACO Satisfaction Guarantee | Sites and Services: 166 Total Sites, 147 Full Hookups, 9 Water/Elec Hookups, 98 Pull Throughs, 65 Seasonal Sites, Dump station, Pay showers, LP gas, Groceries, Laundry, Restaurant/bar, Snack bar, WIFI/Hot Spots, Wood for sale, ATM, Credit cards accepted | Additional Recreation: Pond, Pavillion/rec hall, Jumping pillow, Outdoor movies, Themed weekends, Wibit, Inflatable, Water Park, Dog Park, Gaga Ball, Foot Golf, Horseshoe pits, ATV Trail Access, Basketball & Shuffleboard To Rent: Sleeping cabins, Rentals w/bathroom, Rentals w/kitchenette, Golf carts, Day Pass | Nearby: Green Circle, Bike/Hiking Trail, Rock Formations, the Annual EAA Fly

Restrictions: Quiet Time: 11:00 PM - 8:00 AM **Additional Reference Listing in Wautoma** Secondary Full Listing Town in Stevens Point GPS Coordinates: N44.136176, W89.535963



N550 Gannon Rd, Lodi, 53555 | Phone: (608) 592-5607

Website: www.crystallakecampground.com | Email: crystallakervresort@gmail.com

Season: Mid April - Mid October

Owner/Manager: Steve Bodenschatz & Alicia/Colleen Kemnitz-Anderson Driving Directions: From I-90 N of Madison, take exit 119 West (Lodi/Arlington-

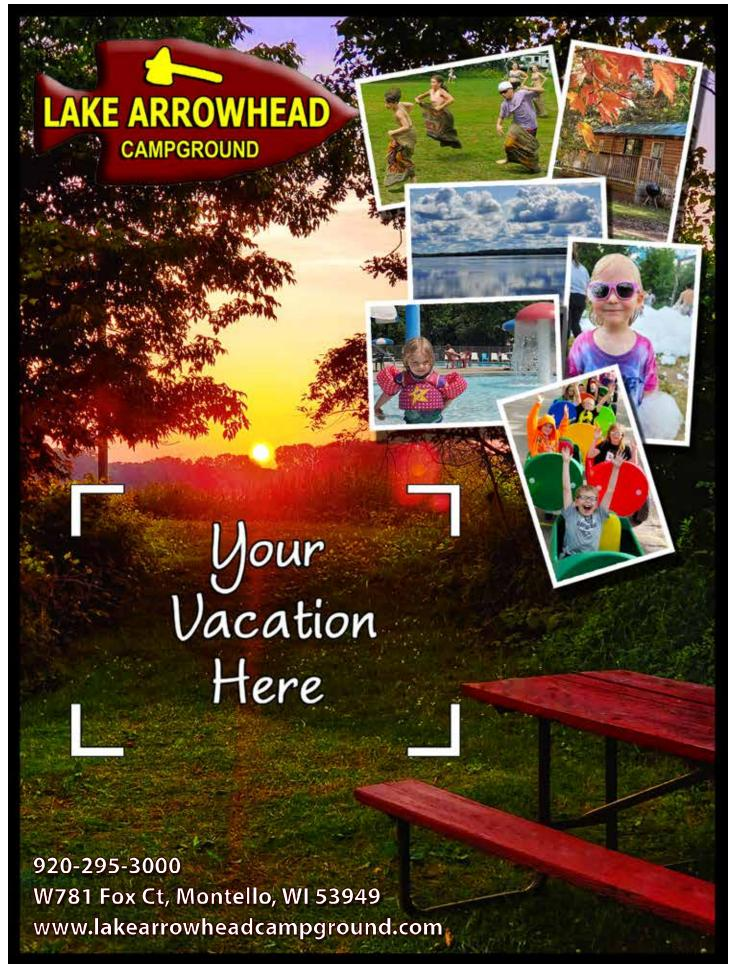
Hwy 60), go W 12 miles from Interstate off of Hwy 60 **2025 Rate Range:** \$35.00 - \$60.00 | **Olympic Pool, 700 Acre Lake**

Limited Accessibility for people with disabilities. Please call for specifics. Sites and Services: 304 Total Sites, 96 Full Hookups, 12 Water/Elec Hookups, 9 Pull Throughs, 186 Seasonal Sites, Dump station, Free showers, Groceries, Laundry, Restaurant/bar, Snack bar, WIFI/Hot Spots, Wood for sale, ATM, Credit cards accepted | Additional Recreation: Game room, Jumping pillow, Outdoor movies, Bait, Boat launch, Themed weekends

To Rent: Sleeping cabins, Rentals w/bathroom, Rentals w/kitchenette, Golf carts, Canoe/Kayak Rentals

Restrictions: No Pets in rentals

GPS Coordinates: 43.294975-89.633125 See Ad Page22.





One of the Best Campgrounds in Wisconsin! Amenities Include: Fishing, Swimming, Boating on 700 acre lake • 300' Sandy Beach • Land & Water Toys **Brand New Swimming Pool • Planned Activities**

> There is simply a resort for everyone with Crystal Lake RV Park.



Smokey Hollow Campground 🟯 🌭 🕮 🐧



W9935 McGowan Road, Lodi, 53555 | Phone: 608-635-4806

Website: www.smokeyhollowcampground.com Email: camp@smokeyhollowcampground.com

Season: 4/15 - 10/15 | Owner/Manager: Don and Theresa Fulkerson Driving Directions: From East I-90/94 to exit #115, right on Cty CS 1 1/2 miles,

from West I-90/94 exit 115, left on Cty CS 1 1/2 miles, left on County Rd J

2025 Rate Range: \$30.00 - \$90.00

Mostly wooded many activities | WACO Satisfaction Guarantee Limited Accessibility for people with disabilities. Please call for specifics.

Sites and Services: 290 Total Sites, 290 Water/Elec Hookups, 12 Pull Throughs, 190 Seasonal Sites, 100 Overnight Sites, Dump station, Pay showers, LP gas, Groceries, Laundry, Snack bar, WIFI/Hot Spots, Worship service, Wood for sale, ATM, Credit cards accepted

Additional Recreation: Pond, Pavillion/rec hall, Game room, Wagon rides, Jumping pillow, Outdoor movies, Amusement rides, Space ball, Skate park, Fish cleaning house, ATV trails, Snowmobile trails, Themed weekends, Water Wars, Dunk Tank, Bags, Court, Mini Golf, 2-playgrounds, Dog Park - Pet wash

To Rent: Sleeping cabins, Rentals w/bathroom, Rentals w/kitchenette, Rentals ADA compliant, Tubes, Golf carts, Bikes, Cabins, Park Models, Yurts, Covered Wagons, Limited Pet Friendly Rentals | Nearby: Wisconsin Dells, Lake Wisconsin, Devil's Lake Restrictions: Reservations Required, Quiet Time: 11:00 PM - 8:00 AM, Limited Pet Friendly | GPS Coordinates: 43.368421-89.494207 See Ad Pages 33 & 66.

LYNDON STATION:

River Bay Premier Camping Resort 🗒 👺 🗲



W1147 River Bay Rd, Lyndon Station, 53944 | Phone: 608-254-7193 Website: www.Dellsriverbay.com | Email: riverbay@dellsriverbay.com

Season: 4/15 - 10/15 | Owner/Manager: Rhonda Oines

Driving Directions: From exit 85 off 90-94, W 3 miles on Hwy 12, right on 63rd St, left at stop sign on Hwy N, River Bay is 1st right

2025 Rate Range: \$41.00 - \$300.00 | On The Wisconsin River

Sites and Services: 280 Total Sites, 30 Full Hookups, 75 Water/Elec Hookups, 25 Pull Throughs, Dump station, Pay showers, LP gas, Groceries, Laundry, Restaurant/bar, Snack bar, WIFI/Hot Spots, Wood for sale, ATM, Credit cards accepted

Additional Recreation: Game room, Skate park, Bait, Boat launch, Fish cleaning house, Themed weekends, Princess Kay Paddle Wheel Boat-(Book Events) To Rent: Sleeping cabins, Rentals w/bathroom, Rentals w/kitchenette, Motorized watercraft, Non-motorized watercraft, Pedal carts, Golf carts, Family condo's,

Pontoons | Nearby: Horseback riding, Golf, Dells attractions Restrictions: Reservations Required, Quiet Time: 11:00 PM GPS Coordinates: 43.62748-89.770958 See Ad Page 35.

Shangri - La Campground 🗒 خ 🐱 🐧 N1005 US Hwy 12 &16, Lyndon Station, 53965

Phone: (608) 408-0898 | Website: www.shangrilacampgrounddells.com

Email: info@Shangrilacampgrounddells.com

Season: 4/15 - 10/15 | Owner/Manager: Wayne Lensing/Troy & Teresea Fringer **Driving Directions:** I 90/I94 exit 85, left on 12/16, 3 miles on the left

2025 Rate Range: \$60 - \$75 Campsites / \$99 - \$160 Rentals

Sites and Services: 237 Total Sites, 202 Full Hookups, 35 Water/Elec Hookups, 7 Pull Throughs, 195 Seasonal Sites, 42 Overnight Sites, Dump station, Pay showers, LP gas, Groceries, Laundry, Restaurant/bar, Snack bar, Wood for sale, Credit cards accepted | Additional Recreation: Pavillion/rec hall, Game room, Wagon rides, Jumping pillow, Outdoor movies | To Rent: Sleeping cabins, Rentals w/bathroom, Rentals w/kitchenette | Nearby: Dells Parkway Park

Restrictions: Quiet Time: 11:00 PM - 7:00 AM, No pets in rental units

Yukon Trails Camping & RV Resort 🗒 👺 🕅 🧲



N2330 Cty Rd HH, Lyndon Station, 53944 | Phone: 608-666-3261

Campground Fax: 608-666-2152 | Website: www.yukontrailscamping.com

Email: yukontrails@equitylifestyle.com | Season: 4/15 - 10/15

Owner/Manager: Ralph Kratochvil | Driving Directions: from I-90/94 exit 79, N on Cty Rd HH, 1/2 mile on right | 2025 Rate Range: Campsite prices vary

Weekly events, Quiet, Family oriented | WACO Satisfaction Guarantee Limited Accessibility for people with disabilities. Please call for specifics.

Sites and Services: 245 Total Sites, 63 Water/Elec Hookups, 10 Pull Throughs, 133 Seasonal Sites, 70 Overnight Sites, Dump station, Free showers, Offsite storage, LP gas, Groceries, Restaurant/bar, Snack bar, WIFI/Hot Spots, Wood for sale, Credit cards accepted

Additional Recreation: Pond, Game room, Outdoor movies, Themed weekends, Wilderness Train Ride, Hayrides, Fish Frys, Putt Putt, Free Outdoor Movie, Corn Hole Arena, and Frisbee Golf

To Rent: Sleeping cabins, Rentals w/bathroom, Rentals w/kitchenette, Housekeeping rentals, Golf carts, Park Models, 5 Tiny Home Containers Nearby: Wisconsin Dells, Ho Chunk Casino, Sparta/Elroy Bike Trail

Restrictions: Quiet Time: 10:00 PM, No smoking, Pets allowed in some rental units call for more information.

MAUSTON:

Castle Rock Hideaway 👺 🕅 🚄



N6187 County Rd G, Mauston, 53948

Phone: (608) 847-4475 | Website: castlerockhideaway.com

Email: jimcastlerockhideaway@gmail.com | Owner/Manager: Jim Hentrich Driving Directions: Hwy 82 to County Rd HH, Go North to County G turn left Sites and Services: 12 Total Sites, 2 Full Hookups, 2 Elec Only Hookups, 12 Seasonal Sites, 12 Overnight Sites, Free showers, LP gas, Cable/tv/hookup, WIFI/Hot Spots, Wood for sale, Credit cards accepted

Additional Recreation: Pond, Pavillion/rec hall, Bait, Boat launch, Fish cleaning house, ATV trails | To Rent: Sleeping cabins, Rentals w/bathroom, Rentals w/ kitchenette | Nearby: The landing, Castle Rock Lake

Restrictions: Reservations Required

MERRIMAC:

Merry Mac's Campground 🗒 خ 🐯 🗂



E12995 Halweg Rd, Merrimac, 53561 Phone: 608-493-2367 | Website: www.merrymacscampground.com

Email: camp@merrymacscampground.com

Season: April - October | Owner/Manager: Rob & Nichole Brinkmeier Driving Directions: From I-90 exit 108A to 78 South Merrimac, 9 miles, right on DL to the end, left on 113 and 1/2 mile on right (2 miles south of Devil

2025 Rate Range: \$67.00 + | Family Fun | WACO Satisfaction Guarantee Limited Accessibility for people with disabilities. Please call for specifics. Sites and Services: 273 Total Sites, 273 Water/Elec Hookups, 8 Pull Throughs, 171 Seasonal Sites, 102 Overnight Sites, Dump station, Pay showers, LP gas, Groceries,

Laundry, Snack bar, WIFI/Hot Spots, Wood for sale, Credit cards accepted Additional Recreation: Pond, Pavillion/rec hall, Game room, Wagon rides, Jumping pillow, Bait, Themed weekends

To Rent: Sleeping cabins, Rentals w/bathroom, Rentals w/kitchenette, Rentals ADA compliant, Golf carts | Nearby: Devil's Lake, Lake Wisconsin

Restrictions: Reservations Required, Quiet Time: 11:00 PM - 8:00 AM, Non Smoking/ No pets in Rental Units, Breed Restrictions See Ad Page 64.

MERRILLAN:

Docs Bunkhouse



N11702 Elker Road, Merrillan, 54754 | Phone: (715) 964-8010 Website:www.bunkhouse.com | Email: docsbunkhouse@gmail.com Season: Mid April - Mid Oct | Owner/Manager: Steve Bodenschatz Driving Directions: Approx 15 miles North of Black River Falls on Hwy 12/27

WACO Satisfaction Guarantee

Sites and Services: 150 Total Sites, 150 Full Hookups, 136 Seasonal Sites, 14 Overnight Sites, Free showers, Laundry, Restaurant/bar, WIFI/Hot Spots, Wood for sale, ATM Credit cards accepted

Additional Recreation: Pond, Jumping pillow, ATV, trails, Inflatables To Rent: Rentals w/bathroom, Rentals w/kitchenette, Rentals ADA compliant

Nearby: Lake Arbutus, Golf Courses

Restrictions: Reservations Required Quiet Time: 11:00 PM - 7:00 AM



















Bar & Grill Deluxe & Rustic Cabins Rental Campers Large Campsites Swimming Pond with large beach & inflatables · Dog Park · Weekend Activities Pavilion for Group Use · Community Fire Pit · Nature Trails · Playgrounds Gaga Ball · Volleyball · Horseshoes · Basketball · Fishing



July 19: Fundraiser Weekend August 16: Poker Walk ~ 8th Annual

www.DuckCreekCampground.com

W6560 Cty Hwy G · Pardeeville, WI 53954 · (608) 429-2425 · camp@duckcreekcampground.com



KIDS CAMP FREE!

RESERVE TODAY!608-429-3244

THE BEST CHILDHOOD MEMORIES ARE CREATED HERE!

EVERYTHING YOU NEED

- Outdoor Pool and Kiddie Pool
- Heated Indoor Pool
- Swimming Pond with Inflatables
- Two Bark Parks (big dog and small dog)
- Five Miles of Hiking Trails
- Game Room
- Three Volleyball courts
- Four Playgrounds
- Restaurant & Snack Bar
- Gift Shop & Candy /Convenience Counter

ACTIVITIES GALORE

- 18 Hole Mini-golf
- Canoe, Rowboat, Kayak, and Pedal Boat Rentals
- Theme Weekends & Activities
- Fishing Lake
- Outdoor Movies
- Mountain Bike Trail, BMX Course and Bike Rentals

NO RV, NO PROBLEM

- Log Cabin Rentals
- Teardrop Camper Rentals

W6445 Haynes Road, Pardeeville, WI 53954 www.indiantrailscampground.com | 608-429-3244

MONTELLO:

Buffalo Lake Camping Resort 555 Lake Ave, Montello, 53949 | Phone: 608-297-2915

Website: www.buffalolakecamping.com | Email: info@buffalolakecamping.com Season: 4/15 - 10/15 | Owner/Manager: Linda & Gary Doudna

Driving Directions: From Hwy 23 & Cty C in Montello (at Fire Station), follow Cty C (Lake Ave) West 3/4 mile, to entrance at right | 2025 Rate Range: Campsites \$53-\$73

Family Friendly Camping | WACO Satisfaction Guarantee

Limited Accessibility for people with disabilities. Please call for specifics.

Sites and Services: 110 Total Sites, 16 Full Hookups, 31 Water/Elec Hookups, 8 Pull Throughs, 62 Seasonal Sites, 48 Overnight Sites, Dump station, Free showers, LP gas, Groceries, Laundry, Cable/tv/hookup, Snack bar, WIFI/Hot Spots, Wood for sale, ATM, Credit cards accepted | Additional Recreation: Pavillion/rec hall, Game room, Bait, Boat launch, Fish cleaning house, Themed weekends, Horseshoes, Volleyball, Basketball, Canoes, Kayaks, ATV Route | To Rent: Sleeping cabins, Housekeeping rentals, Non-motorized watercraft, Pedal carts | Nearby: Golf courses, flea markets, Amish community | Restrictions: Quiet Time: 11:00 PM - 7:00 AM, Pets allowed in designated rentals GPS Coordinates: 43.791153-89.345688

Duck Inn RV Park

W649 Northshore Dr, Montello, 53949

Phone: (920) 296-4150 | Email: doneve84@hotmail.com

Season: 4/15 - 9/15 | Owner/Manager: DonEve Inc/Steve Hasselberger Sites and Services: 22 Total Sites, 22 Full Hookups, 22 Seasonal Sites

Kilby Lake Campground 🗒 🤡 🛗 🥻

N4492 Fern Avenue: Montello, 53949 | Phone: (608) 297-2344 Website: www.kilbylake.com | Email: info@kilbylake.com

Season: 4/15 to 10/15 | Owner/Manager: Kathie Wingers/ Dennis Wingers Driving Directions: From I-39, exit 106, East (6 miles) on Hwy 23, North on Fern

Ave. 1/2 mile | 2025 Rate Range: \$36 - \$85
Rustic-Wooded-Clean-Natural | WACO Satisfaction Guarantee Limited Accessibility for people with disabilities. Please call for specifics.

Sites and Services: 124 Total Sites, 110 Full Hookups, 14 Water/Elec Hookups, 110 Seasonal Sites, 14 Overnight Sites, Dump station, Free showers, LP gas, Laundry, WIFI/Hot Spots, Wood for sale, Credit cards accepted

Additional Recreation: Pavillion/rec hall, Wagon rides, Outdoor movies, Boat launch, ATV trails, Snowmobile trails, Themed weekends, Heated Swimming pool, Hiking Trails, Lake Access | To Rent: Sleeping cabins, Non-motorized watercraft, Canoe, Paddle Boat, Paddle Boards | Nearby: Wisconsin Dells, Princeton flea markets, Amish Country | Restrictions: Quiet Time: 10:00 PM - 7:00 AM, No outside firewood, No aggressive dogs

Lake Arrowhead Campground 🗵 🤡 🖼

781 Fox Ct, Montello, 53949 | Phone: 920-295-3000

Website: www.lakearrowheadcampground.com

Email: campingfun@lakearrowheadcampground.com Season: 4/15 - 10/15 | Owner/Manager: The Malsack Family

Driving Directions: From Montello-Hwy 23 to Cty Rd C, east 7 miles straight ahead on Fox Ct, from Princeton-Hwy 23 West to C - 6 miles, turn left on Fox Ct

2025 Rate Range: \$53.00-\$116.50

North shore of Lake Puckaway | WACO Satisfaction Guarantee Limited Accessibility for people with disabilities. Please call for specifics.

Sites and Services: 255 Total Sites, 201 Full Hookups, 54 Water/Elec Hookups, 12 Pull Throughs, 136 Seasonal Sites, 117 Overnight Sites, Dump station, Free showers, Offsite storage, LP gas, Groceries, Laundry, Snack bar, WIFI/Hot Spots, Wood for sale, ATM, Credit cards accepted

Additional Recreation: Pavillion/rec hall, Game room, Jumping pillow, Outdoor movies, Bait, Boat launch, Themed weekends, free wifi, 9x2 Mile Lake

To Rent: Rentals w/bathroom, Motorized watercraft, Non-motorized watercraft, Golf carts, pontoon, kayak, canoe, fishing boats

Nearby: 5 Golf courses within 30 minutes, Princeton flea market, Wisconsin Dells 40 miles | Restrictions: Quiet Time: 11:00 PM - 7:00 AM

GPS Coordinates: Long: 43.770714 Lat: -89.201447 See Ad Page21.



Lakeside Campground 🗒 خ 📞 🖼 <a>N3510 E Tomahawk Tr, Montello, 53949 Phone: (920) 295-3000 | Website:www.lakearrowheadcampground.com

Email: campingfun@lakearrowheadcampground.com Season: 4/15 - 10/15 | Owner/Manager: The Malsack Family

Driving Directions: From Montello - HWY 23 to Cty Rd C east, 7 miles straight

ahead on fox Ct. From Princeton - HWY 23 West to C, 6 miles left on Fox Ct

North Shore of Lake Puckaway | WACO Satisfaction Guarantee Limited Accessibility for people with disabilities. Please call for specifics. Sites and Services: 116 Total Sites, 116 Full Hookups, 116 Seasonal Sites, Free showers, Offsite storage, LP gas, Groceries, Laundry, WIFI/Hot Spots, Credit cards accepted

Additional Recreation: Pavillion/rec hall, Fishing, Bait, Boat launch, Themed weekends, Access to Lake Arrowhead Campground's activities and facilities Nearby: Amish Country, Princeton Flea Market, Wisconsin Dells 40 miles

Restrictions: Quiet Time: 11:00 PM - 7:00 AM GPS Coordinates: 43.770714, -89.2014





- Daily & Seasonal Campsites
- Water & Electric & Full Hook-up Sites
- Rental Cabins
- · Camp Store & Snack Bar
- Clean Restrooms and Showers
- Laundry Facilities
- · Swimming Pool, Lake and Pond
- Inflatable Water Toys
- Jumping Pillow & Large Activity Field
- Indoor and Outdoor Pavilion
- Fishing Lakes (No Fishing License Required for Bonnie Lake)

- Horseshoes and Shuffleboard
- · Volleyball and Basketball Courts
- Mini Golf Course
- Rental Boats and Bikes
- Planned Activities, Live Bands and Music
- Dog Park/Run
- · Friday Night Fish Fry
- Complimentary WiFi Hot Spots
- 18 Hole Disc Golf Course
- · Hiking & Biking Trails

www.wildernesscampground.com





Mark Your Calendar 2026 Reservations Open









info@wildernesscampground.com



608.297.2002



N1499 State Hwy 22 Montello, WI 53949



Book Your Camping Trip Now!









TOPO'THE MORN RESORT & CAMPGROUND

LEGENDARY FAMILY RESORT DESTINATION SINCE 1946

CENTRALLY LOCATED IN BEAUTIFUL BAYFIELD COUNTY WITH EASY ACCESS TO THE APOSTLE ISLANDS, BRULE RIVER, CHEQUAMEGON NATIONAL FOREST, WATERFALLS, AND MORE!







AMENITIES

- Private boat launch (only access to Iron Lake!)
- Pontoon & kayak rentals
- Dedicated swim beach with raft, gentle slope, and sandy bottom
- Excellent fishing opportunities for the kids and home of the previous State Record bluegill!
- Scheduled family-friendly activities and themed weekends for all ages
- Kid-friendly main Lodge with board games, video games, ice cream & candy
- Great selection of local and regional craft beers, cocktails, and pizzas
- Wide variety of lakeside, pull-through, full hook-up (30/50A), water & electric, and tent/small RV sites available
- · Big Rig Friendly!
- · Laundry facilities
- WiFi

Nestled on over 1,000 ft of frontage on peaceful 247-acre Iron Lake, our picturesque, wooded setting offers beautiful lake, wildlife and sky views.

Seasonal and nightly camping available from mid-April to November.

Year-round, modern lakeside cabins with easy access to ATV and snowmobile trails.




topothemorn.com | (715) 372-4546 | topothemorn@cheqnet.net 6080 Iron Lake Road | Iron River, WI 54847



CAMPGROUND VIRTUAL TOURS ARE

AMAZING

SHOW GUESTS YOUR PARK



www.campgroundviews.com/omg

LAKE DuBAY SHORES CAMPGROUND

Where the fun's at

Boating • Fishing • Swimming • Skiing Sites for Tents, Travel Trailers or RVs

- · Water, Electric, Sewer
- Wooded, Grassy Campsites Beach & Boat Launch
- **Grocery Store**
- RV Parts / LP Gas
- Lighted Pavilion
- 2 Dump Stations
- Gift Shop
- Canoes / Paddle Boats
- Hiking Trails / Hay Rides

Open All Year • Seasonal Sites Available 203040 DuBay Drive, Mosinee, WI 54455

(715) 457-2484

www.dubayshores.com e-mail: camp@dubayshores.com



I-39/Hwy 51 between Wausau & Stevens Point, Exit #175 (Hwy 34), 2 mi. South on Hwy 34, left after bridge, 500 ft on **DuBay Drive**

> Try Our Canoe Float on the Wisconsin River

> > Your Hosts: The Stanek Family

Ox Creek Resort 🐷 🕅 🐔



W5303 County Rd C, Montello, 53949 | Phone: 608-589-5390

Website: www.oxcreekcampground.com | Email: Info@oxcreekcampground.com

Season: 04/15-10/15 | Owner/Manager: Mark & Pam Ditzig

Driving Directions: 5 Min. off of Rt. 39. | Quiet-shady

Sites and Services: 29 Total Sites, 12 Full Hookups, 8 Water/Elec Hookups, 12 Seasonal Sites, 8 Overnight Sites, Free showers, WIFI/Hot Spots, Wood for sale, Credit cards accepted

Additional Recreation: Pond, Outdoor movies, Bait, Boat launch, Fish cleaning house, ATV trails, Snowmobile trails, Dog Park

To Rent: Sleeping cabins, Rentals w/bathroom, Rentals w/kitchenette, Motorized watercraft, Non-motorized watercraft | Nearby: Wis Dells, Baraboo, & Princeton Restrictions: Reservations Required, Quiet Time: 9:00 AM - 9:00 PM

GPS Coordinates: Long: N43 46400 Lat: W89 25453



N1499 State Rd 22, Montello, 53949 | Phone: 608-297-2002 | Campground Fax: 608-297-2300 | Website: www.wildernesscampground.com

Email: info@wildernesscampground.com | Season: Mid-April - Mid-October |

Owner/Manager: The Weiss Family: Bob, Melanie, Ashley and Laramie Driving Directions: From Madison, take State Hwy 51 North to State Hwy 22, we are 12 miles North of Pardeeville on Hwy 22. From Princeton Hwy 23 west turn south on Hwy 22-7 miles south. From I 39 turn east onto Hwy 23 to Hwy 22, turn south 7 miles we are located on the west side of Hwy 22

2025 Rate Range: \$51.00- \$77.00 Cabins \$183

Wooded, Clean, Quiet, & Congenial

Limited Accessibility for people with disabilities. Please call for specifics.

Sites and Services: 438 Total Sites, 313 Full Hookups, 125 Water/Elec Hookups, 123 Pull Throughs, 260 Seasonal Sites, 178 Overnight Sites, Dump station, Pay showers, Offsite storage, LP gas, Groceries, Laundry, Snack bar, WIFI/Hot Spots, Wood for sale, ATM, Credit cards accepted

Additional Recreation: Pond, Ball diamond, Pavillion/rec hall, Game room, Wagon rides, Jumping pillow, Outdoor movies, Skate park, Bait, Themed weekends, Gaga ball, Basketball, Shuffle board, Mini golf, arts & crafts, 18 hole Disc golf, DJ and Karaoke, Volleyball

To Rent: Sleeping cabins Rentals w/bathroom, Rentals w/kitchenette, Rentals ADA compliant, Non-motorized watercraft, Pedal carts, Kayak's, Canoes, Paddle Boat, Disc golf discs

Nearby: Golf course, Wisconsin Dells, Amish country

Restrictions: Quiet Time: 10 PM to 8 AM Sun.-Thurs., 11 PM to 8 AM Fri. & Sat, No Smoking or pets in Rental units

GPS Coordinates: Lat.43.69356606280833 Long. -89.32611663491821

See Ad Pages 26-27

MOSINEE:



Phone: 715-457-2484 | Website: dubayshores.com Email: camp@dubayshores.com

Season: Open Year round Owner/Manager: Dennis Stanek

Driving Directions: 14 miles N of Stevens Point, 14 miles S of Wausau, Hwy 51 &

I-39, exit 175, 2 miles south on Hwy 34, left on DuBay Drive 2025 Rate Range: \$29.00 - \$60.00 | 6,700 acres of water

Sites and Services: 170 Total Sites, 24 Full Hookups, 140 Water/Elec Hookups, 10 Pull Throughs, 100 Seasonal Sites;,70 Overnight Sites, Dump station, Free showers, LP gas, Groceries, Laundry, WIFI/Hot Spots, Wood for sale, Credit cards accepted Additional Recreation: Pavillion/rec hall, Game room, Wagon rides, Bait, Boat launch, Themed weekends

To Rent: Motorized watercraft, Non-motorized watercraft, Camping Trailers Nearby: Numerous Golf courses, Mead wild life area, Nine Mile Additional Recreation area

Restrictions: Quiet Time: 11:00 PM to 8:00 AM, Visitors Must Register and pay visitor fee before entering campground - No pine, Spruce, Ash, or pallet lumber may be brought in for firewood

GPS Coordinates: Lat: N44°42.614′ Long: W89°41.779′ See ad on this page

NECEDAH:

Buckhorn Campground & RV Resort LLC 88 88410 County Road G, Necedah, 54646



Phone: (608) 565-2090 | Website: buckhorncampgroundresort.com

Email: buckhorncampresort@gmail.com Season: April - October

Owner/Manager: James & Jean Miller

Driving Directions: 194 to Exit 69, HWY 58 to HWY G

Competely encompassed by nature

Sites and Services: 238 Total Sites, 122 Full Hookups, 116 Water/Elec Hookups, 3 Pull Throughs, 215 Seasonal Sites, 23 Overnight Sites, Dump station, Pay showers, LP gas, Laundry, WIFI/Hot Spots, Wood for sale, Credit cards accepted

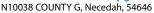
Additional Recreation: Pavillion/rec hall, Game room, ATV trails, Snowmobile

trails, Themed weekends To Rent: Pedal carts, Golf carts

Nearby: Wisconsin Dells, Castle Rock Lake, Buckhorn State Park

Restrictions: Quiet Time: 11:00 PM - 8:00 AM

Castle Rock Lake Campground 🚟 🍆 🕅 🗲



Phone: (608) 475-4466 Website: castlerocklake.org | Email: camp@castlerocklake.org

Season: April - October | Owner/Manager: Alexander Wodlarski

Waterfront, Pond, Wifi, Wooded

Sites and Services: 87 Total Sites, 87 Full Hookups, 40 Pull Throughs, 82 Seasonal Sites, 5 Overnight Sites, Free showers, Laundry, WIFI/Hot Spots, Wood for sale Additional Recreation: Swimming beach, Pond, Playground, Fishing, Boat launch, Trails, ATV trails

To Rent: Rentals w/bathroom, Rentals w/kitchenette, No cabin or camper rentals

Nearby: Lake, Hiking, Boating

Restrictions: Reservations Required, Quiet Time: 11:00 PM - 7:00 AM

Moonlite Trails Campground, LLC 👺 🗲

W4641 9th Street E, Necedah, 54646

Phone: 608-565-6936

Season: 4/15-11/30 | Owner/Manager: Richard & Wendy Crosby

Driving Directions: From Necedah, 8 miles N on Cty Road G, then 2 miles E on 9th St

2025 Rate Range: \$25.00 - \$30.00

Clean Quiet Family Camping | WACO Satisfaction Guarantee Limited Accessibility for people with disabilities. Please call for specifics.

Sites and Services: 39 Total Sites, 31 Water/Elec Hookups, Dump station, Free showers, WIFI/Hot Spots, Wood for sale

Additional Recreation: Pavillion/rec hall, ATV trails

Nearby: Fishing, hunting, ATV Trails

St. Joseph Resort 🕅



W5630 Hwy 21, Necedah, 54646

Phone: 608-565-7258

Website: http://stjosephresort.com/

Season: April - October | Owner/Manager: Tammy & Mike Istvanek

Driving Directions: 1 mile east of HWY 80 on HWY 21 between the Yellow and Wisconsin Rivers

2025 Rate Range: \$30.00 to \$40.00 day \$125.00 Week \$1200 season Quiet, Spacious, Friendly, Secure | WACO Satisfaction Guarantee

Sites and Services: 40 Total Sites, 14 Full Hookups, 26 Water/Elec Hookups, 10 Pull Throughs, 30 Seasonal Sites, 10 Overnight Sites, Dump station, Free showers, Laundry, WIFI/Hot Spots, Wood for sale, Credit cards accepted

Additional Recreation: Fish cleaning house, ATV trails

To Rent: Sleeping cabins, Rentals w/bathroom, Rentals w/kitchenette, Housekeeping rentals

Nearby: Lakes, Wildlife Refuge, Casino Restrictions: Quiet Time: 10:00 PM

Summer Hideaway RV Campground Resort 🗒 😓 📺 🐧

W4676 30th Street, Necedah, 54646 | Phone: (608) 565-3825

Website: www.summerhideawayrv.com | Email: discover9@tds.net Season: 4/15 - 10/15 | Owner/Manager: Laurie & Jim Lewis Erin & Tim Voll Driving Directions: From 190/94 to exit 69(Mauston), turn left to Hwy 58, turn right on Hwy 58 to Hwy G after the BP Station (the Hwy G that leads to Buckhorn State Park) Turn right on Hwy G. Follow Hwy G 5.5 miles past the Buckhorn Bridge to 30th Street, Turn left, Summer Hideaway is 1/2 mile down 30th St. on the right.

Seasonal & overnight family campground

Sites and Services: 269 Total Sites, 269 Full Hookups, 12 Pull Throughs, 257 Seasonal Sites, 12 Overnight Sites, Free showers, LP gas, Laundry, WIFI/Hot Spots, Wood for sale, Credit cards accepted

Additional Recreation: Pavillion/rec hall, ATV trails, Snowmobile trails, Themed weekends, Volleyball, Horseshoes, Basketball, Golf pool, Chess/checkers, Shuffle Board, 9-hole Mini Golf, Bocce Ball & State Park Activities

To Rent: Rentals w/bathroom, Rentals w/kitchenette, Park Model for rent

Nearby: Castle Rock Lake, Buckhorn State Park, WI Dells

Restrictions: Reservations Required, Quiet Time: 11:00 PM to 8:00 AM, Pets Leashed

NEKOOSA:

Lakeside Fire Campground & Waterpark 🗒 🚄 🨓 🖫 🗲 14014 County Rd Z, Nekoosa, 54457

Phone: 715-886-3871 | Website: www.lakesidefirecampground.com

Email: lakesidefirecampground@gmail.com

Season: 4/15 - 10/15 | Owner/Manager: Joseph & Kristen Ledger

Driving Directions: From Wisconsin Rapids Hwy 13 S to Hwy 73 N, left on County Road Z, South 3 miles

2025 Rate Range: \$50.00- \$150.00

Plan Your Family Escape | WACO Satisfaction Guarantee

Limited Accessibility for people with disabilities. Please call for specifics.

Sites and Services: 200 Total Sites, 180 Full Hookups, 20 Water/Elec Hookups, 35 Pull Throughs, 110 Seasonal Sites, 90 Overnight Sites, Dump station, Free showers, Groceries Laundry, Snack bar, WIFI/Hot Spots, Wood for sale, Credit cards accepted Additional Recreation: Pond, Pavillion/rec hall, Wagon rides, Jumping pillow, Outdoor movies, Themed weekends, Basketball, Horseshoes, Volleyball, Bingo, Mini Golf, Water Inflatables

To Rent: Sleeping cabins, Rentals w/bathroom, Rentals w/kitchenette, Golf carts Nearby: State Water Skiing Championship, Wisconsin River, 3 Golf Courses Restrictions: Reservations Required, Quiet Time: 11:00 PM - 7:00 AM, No Smoking in Rentals | GPS Coordinates: N44.16'14.28 W89.52'33.82

WTA Campground

1312 Akron Drive, Nekoosa, 54457 | **Phone:** (888) 704-6588 | **Website:** www. witrapshooters.com | **Season:** 5/15 - 10/15 | **Owner/Manager:** Amy Jenkins **Driving Directions:** Off Hwy 13 - 10 miles south of Wisconsin Rapids

2025 Rate Range: \$30.00 - \$45.00

WTA Campground Click on RESERVE NOW!

Sites and Services: 129 Total Sites, 129 Full Hookups, 104 Pull Throughs, Dump station, Free showers, Laundry, Wood for sale, Credit cards accepted

Additional Recreation: ATV trails, Snowmobile trails, Trap Shooting

Nearby: WTA Trap Shooting Range, Lake Arrowhead and Sand Valley golf course & Petenwell Lake | Restrictions: Quiet Time: 11:00 PM - 7:00 AM

NEW LISBON:

Pine Cove Resort 🚟 😓 🗒



W5151 38th St, New Lisbon, 53950 | Phone: (608) 562-2110

Website: pinecovecastlerock.com | Email: cuyler.ventures@gmail.com

Season: April to October

Driving Directions: 10 miles north of Mauston (exit 69), Take Hwy 58 north towards Necedah, Right on 38th St across from Hwy A just after V2 Marine, Follow 38th street all the way to the lake.

2025 Rate Range: Starting at: \$50 to \$4500

Seasonals, Cabins, Bar, Beaches | WACO Satisfaction Guarantee

Sites and Services: 82 Total Sites, 81 Full Hookups, 1 Water/Elec Hookups, 80 Seasonal Sites, 2 Overnight Sites, Dump station, Restaurant/bar, WIFI/Hot Spots, ATM, Credit cards accepted

Additional Recreation: Boat launch, Themed weekends

To Rent: Sleeping cabins, Rentals w/bathroom, Rentals w/kitchenette, Housekeeping rentals

Nearby: Castle Rock Lake, Wisconsin Dells, Atv Trails

Restrictions: Reservations Required, Quiet Time: Midnight, Pets allowed in seasonal area only.

Winding River Campground 🟯 👺 🐧 📹

N7989 State Rd 80, New Lisbon, 53950 | Phone: (608) 562-5355

Website: windingriverwi.com | Email: windingrivercamping@aol.com Season: May 1 - Oct 15 | Owner/Manager: Randy & Lila Watson

Driving Directions: From 190/94, exit 61 (New Lisbon), go 4 miles north on State Road 80 | 2025 Rate Range: \$22.50 - \$40.00 | Wooded, pond, quiet, clean Sites and Services: 68 Total Sites, 68 Water/Elec Hookups, 3 Pull Throughs, 60

Seasonal Sites, 8 Overnight Sites, Dump station, Free showers, Groceries, WIFI/Hot Spots, Wood for sale, Credit cards accepted

Additional Recreation: Pond, Pavillion/rec hall, ATV trails, Snowmobile trails, Swim Floaties, Kid Kayaks, Sand Volleyball Court

To Rent: Non-motorized watercraft, Hammock Grove | Nearby: Castle Rock Lake, Buckhorn State Park, Wisconsin River

Restrictions: Quiet Time: 11:00 PM - 8:00 AM Quiet no loud music, Dogs on leash, No unattended barking dogs

OXFORD:



Deep Lake Campground 348 Fish Lane, Oxford, 53952 | **Phone:** (608) 535-8531

Website: deeplakecampground.com | Season: 4/15 - 10/15 | Owner/Manager: Clayton Dowling, Manager | Driving Directions: 139 N from Portage to exit 106 (Oxford/Montello), West on 82 about 8 1/2 miles, Turn N on 3rd Dr.

2025 Rate Range: \$2700.00 - \$2800.00

Near famous Wisconsin Dells | WACO Satisfaction Guarantee

Sites and Services: 62 Total Sites, 62 Full Hookups, 2 Pull Throughs, 58 Seasonal Sites, 4 Overnight Sites, Dump station, Free showers, LP gas, Laundry, WIFI/Hot Spots, Wood for sale, Credit cards accepted

Additional Recreation: Game room, Bait | To Rent: Non-motorized watercraft, 5 -Primitive Tent Sites | Nearby: Restaurant, bait, Tourist Attractions

Restrictions: Quiet Time: 10:00 PM to 8:00 AM, No Fireworks





Website: www.emricklakecampground.com |

Email: stay@emricklakecampground.com | Season: 4/15 - 10/15 Owner/Manager: Tom McDermott, Director Ops-Jeff O'Rourke, Manager

Driving Directions: From Madison WI I-39 North,45 miles To Exit 106, West 6 miles on State Hwy 82, North on Co Rd A North 2 miles to Fawn Dr, West 3/4 miles to

entrance | 2025 Rate Range: Free-\$150/night

Nature with every amenity | WACO Satisfaction Guarantee Limited Accessibility for people with disabilities. Please call for specifics.

Sites and Services: 417 Total Sites 417, Full Hookups 84, Pull Throughs, 260 Seasonal Sites, 157 Overnight Sites, Free showers, Offsite storage, LP gas, Groceries, Restaurant/bar, Snack bar, WIFI/Hot Spots, Worship service, Wood for sale, ATM, Credit cards accepted

Additional Recreation: Pond, Pavillion/rec hall, Game room, Wagon rides, Jumping pillow, Outdoor movies, ATV trails, Snowmobile trails, Themed weekends, Aquapark, Swim-up bar, Dog Parks, Private Lake over 15,000 sq ft, Activity Center To Rent: Rentals w/bathroom, Rentals w/kitchenette, Non-motorized watercraft,

Tubes, Pedal carts, Golf carts, Electric Bikes and More Nearby: Wisconsin Dells, Castle Rock Lake, ATV/UTV trails/roads

Restrictions: Quiet Time: 11pm - 7am GPS Coordinates: 43.810306 N 89.599083 W

PARDEVILLE:

Duck Creek Campground 🟯 🤛 🛅 🌠



W6560 Cty Hwy G, Pardeeville, 53954 Phone: 608-429-2425 | Website: www.duckcreekcampground.com

Email: camp@duckcreekcampground.com

Season: April - October | Owner/Manager: Denny Endres & Kristi Mlodzik

Driving Directions: From Wyocena, 1 mile West of Rt 22 on Cty G,

Shaded and Open sites | WACO Satisfaction Guarantee

Limited Accessibility for people with disabilities. Please call for specifics.

Sites and Services: 136 Total Sites, 12 Full Hookups, 34 Water/Elec Hookups, 2 Pull Throughs, 78 Seasonal Sites, 56 Overnight Site,s Dump station, Pay showers, LP gas, Groceries, Laundry, Restaurant/bar, WIFI/Hot Spots, Wood for sale, ATM, Credit cards accepted

Additional Recreation: Pond, Pavillion/rec hall, Game room, Wagon rides, Outdoor movies, Bait, Trails, Themed weekends, Volleyball, Basketball, Gaga Ball, Dog Park To Rent: Sleeping cabins, Rentals w/bathroom, Rentals w/kitchenette, 4 Rustic Cabins & 4 Rental Trailers

Nearby: Golf courses, Casinos, Amish Shops, On Bike Route

Restrictions: Reservations Required, Quiet Time: 11:00 PM- 8:00 AM, limit 2 pets per site See Ad Page23.

Indian Trails Campground 🗵 🛃 🌭 🕮 🥻 🗲

W6445 Haynes Rd, Pardeeville, 53954 | Phone: 608-429-3244

Website: www.indiantrailscampground.com Email: itcinfo@indiantrailscampground.com

Season: 4/15 - 10/15 | Owner/Manager: Tiffany & Matt Pargman

Driving Directions: From Pardeeville, 1 mile N on Hwy 22, then 1 mile West on

Haynes Rd | 2025 Rate Range: \$54.00 - \$135.00

Your Family Destination Campground | WACO Satisfaction Guarantee Limited Accessibility for people with disabilities. Please call for specifics.

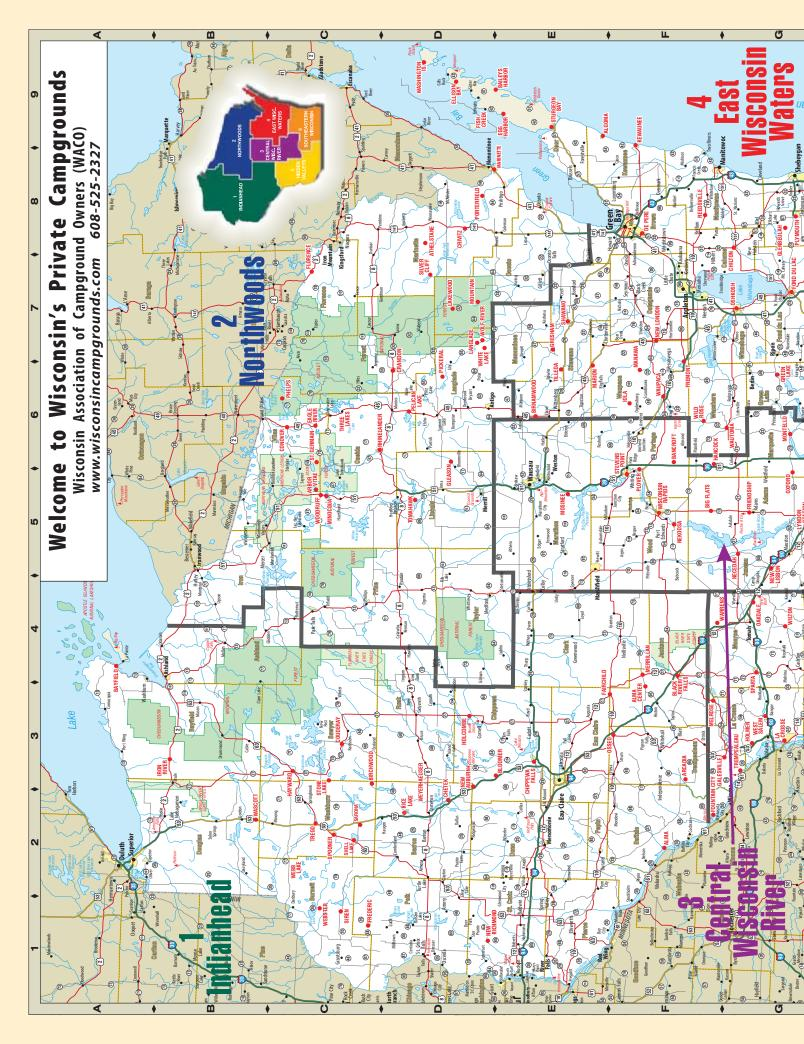
Sites and Services: 333 Total Sites, 173 Full Hookups, 333 Water/Elec Hookups, 34 Pull Throughs, 136 Seasonal Sites, 180 Overnight Sites, Dump station, Free showers, LP gas, Groceries, Laundry, Restaurant/bar, Snack bar, WIFI/Hot Spots, Wood for sale, ATM, Credit cards accepted

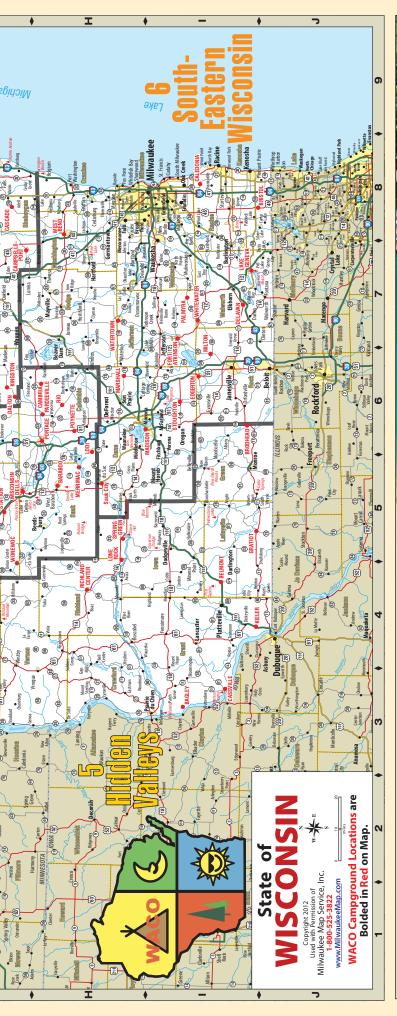
Additional Recreation: Indoor pool, Pond, Ball diamond, Pavillion/rec hall, Game room, Outdoor movies, Bait, Themed weekends, Teardrop Rental, 2 outdoor heated pools, pickleball court

To Rent: Sleeping cabins, Rentals w/bathroom, Rentals ADA compliant, Nonmotorized watercraft, Teardrop Rental

Nearby: Wisconsin Dells, Devils Lake, Amish Community

Restrictions: Reservations Required, Quiet Time: 10:00 PM SUN-THURS; 11:00 PM FRI/SAT, NO CARRY IN FIREWOOD See Ad Page 24.







www.smokeyhollowcampground.com



FULL SERVICE & SALES MARINA

SEASONAL SITES & RV'S FOR SALE

HOLIDAY-SHORES.COM

3901 RIVER RD, WIS DELLS WI (608)254-2717









Your hosts: Eric & Barbara Anderson See our complete listing under "Portage"

N5740 Sky High Dr. • Portage, WI 53901

608.742.2572

Pickleball court, cabins and covered wagon rental!

Weekend Activities, Free Showers, Modern Restrooms, Magnificient View, Heated Pool, Wading Pool, Swimming Pond, Dog Pond, Sand Volleyball, Kids Crafts, Ourdoor Movies, Hayrides, Terrianables, Pedal Kart Rentals, Laundromat, Game Room, Mini Golf, Basketball Court, Rental Cabins, Camp Store/Bar with Deck Seating, Spacious Full Hookup, Pull Thru Sites, Overnight Camping - Tents to RVs, Big Rigs are Welcome, Seasonal Sites, WI-FI through the park.

Cabins Available All Year!

Discounted camping weekdays check our availability and rates on our website. "make a reservation"

> Open Year Round! With winter water, electric and sewer available!

Only minutes from Cascade Mountain Ski and Snowboard area, Devil's Lake and the Wisconsin Dells!





For Reservations: **608-742-2572** www.skyhighcampingresort.com













Pride of America Camping Resort 🗒 🚨 🌭 🐻 🗲

W7520 W Bush Rd, Pardeeville, 53954

Phone: (800) 236-6395

Website: www.camppoa.com | Email: info@camppoa.com Season: 4/13 - 10/21 | Owner/Manager: Pete Hagen

Driving Directions: From Portage 2 miles SE on 16/51, go left on Cty Trk P for 1.6 miles, go right on Cty Trk G for 6 mile, go left on West Bush Rd, driveway on left

2025 Rate Range: \$60 - \$110 | Paved Roads | WACO Satisfaction Guarantee Sites and Services: 439 Total Sites, 47 Pull Throughs, 276 Seasonal Sites, 136 Overnight Sites, Dump station, Free showers, LP gas, Groceries, Laundry, Restaurant/bar, Snack bar, WIFI/Hot Spots, Wood for sale, ATM, Credit cards accepted

Additional Recreation: Pond, Pavillion/rec hall, Wagon rides, Jumping pillow, Bait,

Themed weekends, Spray ground, Gem mining, Laser Tag, Gaga Ball To Rent: Sleeping cabins, Rentals w/bathroom, Rentals w/kitchenette,

Housekeeping rentals, Non-motorized watercraft, Pedal carts, Golf carts, Stand Up Paddle Boards, Bikes

Nearby: Wisconsin Dells, Ice Age Trail, Golf Restrictions: Quiet Time: 11:00 PM **GPS Coordinates:** N 43 31.36, W 89 22.54

PLOVER:

Ridgewood On The River

4800 River Ridge Rd, Plover, 54467

Phone: (715) 344-8750 | Email: contact@ridgewoodontheriver.us

Owner/Manager: Michael & Kathleen Langlois

Driving Directions: From US 39 take Hwy 54/B, exit travel W on Hwy 54 - 7 miles. Campground on River Ridge Road exit and located directly on the Wisconsin River **RV Camping Resort**

Sites and Services: 111 Total Sites, 111 Water/Elec Hookups, 111 Seasonal Sites,

Free showers, Offsite storage, Laundry, Cable/tv/hookup

Additional Recreation: Pond, Boat launch, ATV trails, Snowmobile trails, Private boat slips and private boat landing, Beach on spring-fed lake, River access to two waterfront restaurants, Clean resort style bath-house with laundry.

To Rent: Seasonal Sites only, campground with riverfront and lakefront

Nearby: Golden Sands Speedway, Sentry World Class Golf Course, Farming For The

Restrictions: Quiet Time: 10:30 PM - 10:00 AM

PORTAGE:

Sky High Camping Resort 🗒 خ 🐷 🐧

N5740 Sky High Dr, Portage, 53901

Phone: 608-742-2572 | Website: www.skyhighcampingresort.com

Email: info@skyhighcampingresort.com

Season: Year Round | Owner/Manager: Barb & Eric Anderson

Driving Directions: from I-90/94, exit 106, Hwy 33, W 1/2 mile to Cty W, left 1 1/2

miles to Rowley Road, left 1 1/2 miles to Sky High Drive 2025 Rate Range: \$30.00 - \$52.00 | Tenting to Large RV's

Sites and Services: 281 Total Sites, 144 Full Hookups, 89 Water/Elec Hookups, 26 Pull Throughs, 112 Seasonal Sites, 121 Overnight Sites, Dump station, Free showers, Offsite storage, LP gas, Groceries, Laundry, Public phone, Restaurant/bar, Snack bar, WIFI/Hot Spots, Wood for sale, ATM, Credit cards accepted

Additional Recreation: Pond, Ball diamond, Pavillion/rec hall, Game room, Wagon rides, Outdoor movies, Themed weekends, 9 Holes Big Ball Golf, 9 Holes Mini-Golf, Pickleball Court, Sand Volleyball

To Rent: Sleeping cabins, Rentals w/bathroom, Rentals w/kitchenette, Rentals ADA compliant, Pedal carts, Golf carts

Nearby: Wisconsin Dells, Devil's Lake, Lake Wisconsin Restrictions: Quiet Time: 11:00 PM to 8:00 AM

GPS Coordinates: Lat 43°48799 Long 89°51207 See Ad Page 36.

POYNETTE:

Lake Wisconsin Campground 👺 🗲



N3204 Cty Rd V, Poynette, 53955

Phone: (608) 469-6677 | Website: www.LakeWisconsinCampground.com

Email: in fo@LakeWisconsinCampground.com

Season: 4/15 - 10/15 | Owner/Manager: Blake R. Young/ Julie Sabatke Driving Directions: From 190/W39 to Exit 115, toward Lake Wisconsin/Poynette, Head West 5 miles to Cty Rd. V, Turn right, Campground is on the right.

2025 Rate Range: \$3300.00-\$4500.00 seasonal

Fishing, Boating

Sites and Services: 164 Total Sites, 54 Full Hookups, 106 Water/Elec Hookups, 6 Pull Throughs, 164 Seasonal Sites, 9 Overnight Sites, Dump station, Free showers, Cable/tv/hookup, WIFI/Hot Spots, Wood for sale, Credit cards accepted

Additional Recreation: Pavillion/rec hall, Game room, Boat launch, Horseshoe and Volleyball Pits, Basketball Court, Shuffle Board, Boat and Trailer Parking, Pier Slips (for smaller fishing boats), Adjacent Public Boat Landing.

To Rent: Boat Slip rental is \$12.50 per day.

Nearby: Cascade Mountain, Devil's Lake State Park, Wollersheim Winery & Distillery Restrictions: Quiet Time: 11:00 PM - 7:00 AM, Open Year Round, Dogs Welcome

RIO:



Website: www.silverspringscamp.com | Email: becky.sscamprio@gmail.com Season: 4/15 - 9/30 | Owner/Manager: Michael & Rebecca Henry

Driving Directions: North of Rio about 4 miles off of Hwy 16 2025 Rate Range: \$48.00 - \$69.00 | Family and group camping

WACO Satisfaction Guarantee

Limited Accessibility for people with disabilities. Please call for specifics. Sites and Services: 285 Total Sites, 5 Full Hookups, 140 Water/Elec Hookups, 140

Seasonal Sites, 145 Overnight Sites, Dump station, Pay showers, LP gas, Groceries, Laundry, Snack bar, WIFI/Hot Spots, Wood for sale, ATM, Credit cards accepted Additional Recreation: Pond, Pavillion/rec hall, Game room, Jumping pillow, Bait,

Themed weekends, Friday Night Indoor Movies, DJ/Band Most Weekends To Rent: Sleeping cabins, Rentals w/bathroom, Rentals w/kitchenette, Non-

motorized watercraft, Golf carts Nearby: Wisconsin Dells - 45mins

Restrictions: Quiet Time: 11:00 PM - 8:00 AM GPS Coordinates: N43°28.082 W89°10.334









Sleepy Dragon Campground 🗵 🏯 を 🗟 🐧 N4003 Traut Road, Rio, 53960 | Phone: 920-992-5157 Website: www.sleepydragoncampground.com

Email: camp@sleepydragoncampground.com Season: 04/20 - 10/15 | Owner/Manager: Victor Chacon Jr.

Driving Directions: From Jct of US 16 & CR-B, W 3 miles on CR-B to Traut Rd S 1 1/4

miles | 2025 Rate Range: \$30.00 - \$60.00 | Wooded 90 acres 135 sites Sites and Services: 135 Total Sites, 81 Full Hookups, 50 Water/Elec Hookups, 2 Elec Only Hookups, 2 Water Only Hookups, 8 Pull Throughs, 70 Seasonal Sites, 65 Overnight Sites, Dump station, Pay showers, Offsite storage, LP gas, Groceries, Snack bar, WIFI/Hot Spots, Wood for sale, Credit cards accepted

Additional Recreation: Pond, Pavillion/rec hall, Game room, Wagon rides, Jumping pillow, Outdoor movies, Amusement rides, Space ball, Horseshoes, volleyball, basketball, tetherball, BINGO, Disc Golf

To Rent: Rentals w/bathroom, Pedal carts, Bikes

Nearby: Madison, Poynette, Mud Lake

Restrictions: Reservations Required, Quiet Time: 10:00 PM - 8:00 AM GPS Coordinates: Latitude. 43°422680 Longitude. 89°304420

STEVENS POINT:

Oasis Campground & Waterpark 🗒 基 😓 ங



N4398 Elizabeth Lane, Hancock, 54943 | Phone: (715) 249-3322 Website: oasishancock.com | Email: oasishancock@yahoo.com

Season: 5/1 - 10/1 | Owner/Manager: Ryan Davis, Troy Clendenning, Laura Bliven Driving Directions: From Exit 131 off I-39/Hwy 51 (Hancock Exit) on County Rd V,

1/8 mile west, first right turn to the right 2025 Rate Range: \$45.00 - \$180.00

Love Your Getaway! | WACO Satisfaction Guarantee

Sites and Services: 166 Total Sites, 147 Full Hookups, 9 Water/Elec Hookups, 98 Pull Throughs, 65 Seasonal Sites, Dump station, Pay showers, LP gas, Groceries, Laundry, Restaurant/bar, Snack bar, WIFI/Hot Spots, Wood for sale, ATM, Credit cards accepted

Additional Recreation: Pond, Pavillion/rec hall, Jumping pillow, Outdoor movies, Themed weekends, Wibit Inflatable, Water Park, Dog Park, Gaga Ball, Foot Golf, Horseshoe pits, ATV Trail Access, Basketball & Shuffleboard

To Rent: Sleeping cabins, Rentals w/bathroom, Rentals w/kitchenette, Golf carts, Day Pass

Nearby: Green Circle, Bike/Hiking Trail, Rock Formations, the Annual EAA Fly

Restrictions: Quiet Time: 11:00 PM - 8:00 AM **Additional Reference Listing in Wautoma Secondary Full Listing Town in Stevens Point** GPS Coordinates: N44.136176, W89.535963

River's Edge Campground 🗒 🟯 😓 🗟 🧲





3266 Campsite Dr, Stevens Point, 54482 | Phone: (715) 344-8058 Fax: 715-341-1054 | Website: www.riversedgewisconsin.com Owner/Manager: Ryan Davis, Troy Clendenning/Katie Mattice

Driving Directions: Coming Hwy 51 North, exit 163, right on Casimir RD, left on North 2nd St, first stop sign, go straight 2.2 miles on Sunset, left on Maple Dr, right on Campsite Dr

2025 Rate Range: \$60.00 - \$120.00

Family Friendly, Bar, Pool | WACO Satisfaction Guarantee

Sites and Services: 265 Total Sites, 80 Full Hookups, 185 Water/Elec Hookups, 145 Seasonal Sites, 125 Overnight Sites, Dump station, Pay showers, LP gas, Groceries, Laundry, Restaurant/bar, Snack bar, WIFI/Hot Spots, Wood for sale, ATM, Credit cards accepted

Additional Recreation: Pond, Pavillion/rec hall, Game room, Jumping pillow, Outdoor movies, Boat launch, Themed weekends, Foot Golf, Horseshoe pits, Laser Tag, Ax Throwing, Live Music, Large Events, Firetruck rides. To Rent: Rentals w/bathroom, Rentals w/kitchenette, Rentals ADA compliant, Golf

carts | Nearby: UWSP, Stevens Point Sculpture Park, Rib Mountain Restrictions: Reservations Required, Quiet Time: 11:00 PM to 8:00 AM Vista Royalle Campground - additional reference to page of full listing/ad

here



WISCONSIN DELLS:

Al's Fox Hill RV Resort and Campground 🗒 🟯 🌭 🗓 🐧 🗲

E11371 N Reedsburg Rd, Baraboo, 53913

Phone: (608) 356-5890 | Website: www.foxhillrvpark.com

Email: foxhill@foxhillrvpark.com

Season: 4/18-10/13 | Owner/Manager: Aaron & Hailey Eickhorst

Driving Directions: Fox Hill RV Park & Campground is located less than 5 minutes from I-90/I-94. From I-90/94, exit #92,(Route 12) East towards Baraboo, Proceed 2 miles on Route 12 to exit 214 (N. Reedsburg Rd.) At the bottom of the exit, proceed 3/4 way around the turn circle and head east on N Reedsburg Rd. about 1.5 miles, The camp entrance is on the right side of the road just after Fox Hill Rd.

2025 Rate Range: Campsites \$46.00 - \$70.00, Rentals \$95.00 -\$195.00

Quiet wooded oasis | WACO Satisfaction Guarantee

Limited Accessibility for people with disabilities. Please call for specifics.

Sites and Services: 165 Total Sites, 80 Full Hookups, 24 Water/Elec Hookups, 35 Pull Throughs, 13 Seasonal Sites, 37 Overnight Sites, Dump station, Free showers, LP gas, Groceries, Laundry, Public phone, Restaurant/bar, Snack bar, WIFI/Hot Spots, Wood for sale, ATM, Credit cards accepted

Additional Recreation: Pond, Pavillion/rec hall, Game room, Wagon rides, Outdoor movies, Themed weekends, Disc Golf Course, Pet Playground, Giant Chess/ Checkers, Nature Trails

To Rent: Sleeping cabins, Rentals w/bathroom, Rentals w/kitchenette, Tubes, Pedal carts. Golf Course next door

Nearby: Ho-Chunk Casino, Devils Lake State Park, Wisconsin Dells Attractions Restrictions: Quiet Time: 11:00 PM - 7:00 AM No pets in cabins

Arrowhead RV Campground 🗒 🤛 📆 W1530 Arrowhead Rd, Wisconsin Dells, 53965

Phone: 608-254-7344 | Fax: 608.253.7315 Website: www.rvonthego.com/wisconsin/arrowhead-rv-campground

Email: arrowheadresort@equitylifestyle.com

Season: 4/15 to 10/13 | Owner/Manager: Pam Riehl Szakal

Driving Directions: From I-90/94, exit 85, 1 mile W on Hwy 12-16, then 1 mile S on

2025 Rate Range: Campsite Prices Vary |

Large, wooded, quiet sites | WACO Satisfaction Guarantee

Limited Accessibility for people with disabilities. Please call for specifics. Sites and Services: 358 Total Sites, 30 Full Hookups, 60 Water/Elec Hookups, 7 Pull Throughs, 203 Seasonal Sites, Dump station, Free showers, LP gas, Groceries, Laundry, Snack bar, WIFI/Hot Spots, Wood for sale, ATM, Credit cards accepted

Additional Recreation: Pavillion/rec hall, Game room, Wagon rides, Jumping pillow, Outdoor movies, Themed weekends, Tennis, Basketball, Horseshoes, Volleyball, Mini Golf, Soccer Field

To Rent: Sleeping cabins, Rentals w/bathroom, Rentals w/kitchenette, Housekeeping rentals, Golf carts

Nearby: Wisconsin Dells, 400 State Bike Trail, Devils Lake & Mirror Lake S.P. Restrictions: Quiet Time: 11:00 PM to 8:00 AM



Full refund to any camper requesting a refund on campsite fees and leaving within one hour of check-in. Guarantee applies to campsite fees only and is not valid on holidays or holiday weekend

Blue Lake Community Seasonal Campground

3531 County Road G, Wisconsin Dells, 53965

Phone: (608) 617-9275

Website: www.bluelakecampground.com Email: rogers66charger@gmail.com

Season: 4/15 - 10/15

Owner/Manager: Roger Hilliard

Driving Directions: From Wisconsin Dells: WI-23W about 7miles, Left on HWY G for 6.5 miles. From Interstate 39-Exit 106 West on HWY 82 towards Oxford, 9 miles -turn left going South on Cty HWY G, 2.5 miles.

Wisconsin Dells, Jordan Lake, Parker Lake

Sites and Services: 50 Total Sites, 25 Full Hookups, 25 Water/Elec Hookups, 50 Seasonal Sites, 3 Overnight Sites, Dump station, Free showers, Offsite storage, Laundry, WIFI/Hot Spots, wood for sale

Additional Recreation: Pond, Pavillion/rec hall, Game room, kayaking on Blue Lake

To Rent: Sleeping cabins, overnight camper rental

Nearby: Wisconsin Dells

Restrictions: Quiet Time: 11:00 PM

Bonanza Camping Resort 🗒 🖷



1770 Wisconsin Dells Pkwy, Wisconsin Dells, 53965

Phone: (608) 254-8124

Website: www.bonanzacamping.com Email: info@bonanzacamping.com Season: April 1st - Sept 30th

Owner/Manager: Greg and Susan Fuller

Driving Directions: From 90/94 exit 92, follow 12 West 3 miles

Walk to waterparks

Sites and Services: 156 Total Sites, 31 Full Hookups, 71 Water/Elec Hookups, 48 Seasonal Sites, 6 Overnight Sites, Dump station, Free showers, Groceries, Laundry,

Snack bar, WIFI/Hot Spots, Wood for sale, Credit cards accepted

Additional Recreation: Playground, Pavillion/rec hall, Jumping pillow, Outdoor movies, Space ball, Gaga Pit, Jumpshot, Mini Golf

To Rent: Sleeping cabins, Rentals w/bathroom, Rentals w/kitchenette, Golf carts,

RV Rentals - no pets

Nearby: Noah's Ark, Mt. Olympus, Downtown Wisc. Dells

Restrictions: Quiet Time: 10:00 PM - 8:00 AM

Dells Camping Resort 🗒 基 🤛 📺 🧲







1130 Freedom Court, Wisconsin Dells, 53965

Phone: (608) 305-8404

Website: http://www.campthedells.com/

Email: info@campthedells.com Season: 04/17 - 10/18 Owner/Manager: Bert Davis

Driving Directions: 10 miles N down town WI Dells

2025 Rate Range: \$43.50 - \$246.25 | Large wooded campsites

Sites and Services: 186 Total Sites, 94 Full Hookups,, 106 Water/Elec Hookups 36 Pull Throughs, 140 Seasonal Sites, 46 Overnight Sites, Dump station, Free showers, Laundry, Public phone, Restaurant/bar, WIFI/Hot Spots, Wood for sale, ATM, Credit cards accepted

Additional Recreation: Pond, Pavillion/rec hall, Wagon rides, Jumping pillow, Bait, Themed weekends

To Rent: Sleeping cabins, Rentals w/bathroom, Rentals w/kitchenette, Golf carts

Nearby: 2 miles from WI River

Restrictions: Quiet Time: 11:00 PM - 8:00 AM See Ad Page 39.

Edge 'O Dells Camping & RV Resort

N555 US Hwy 12 & 16, Wisconsin Dells, 53965 | **Phone:** (608) 253-4275

Fax: (608)253-5959 | Website: www.edgeodells.com Email: camping@edgeodells.com | Season: 4/1 - 10/15

Owner/Manager: Ken Roberts & Terri Erickson - Manager Noah Tiber

Driving Directions: Exit #85 off 190/94, travel West on US Hwy 12 & 16 1/2 mile. Located on left side of road.

2025 Rate Range: \$34.00 - \$119.00 | West of Wisconsin Dells on Hwy 12 & 16 Sites and Services: 78 Total Sites, 24 Full Hookups, 54 Water/Elec Hookups, 57 Pull Throughs, 16 Seasonal Sites, 62 Overnight Sites, Dump station, Free showers, Laundry, Restaurant/bar, WIFI/Hot Spots, Wood for sale, ATM, Credit cards accepted Additional Recreation: ATV trails, Snowmobile trails, Live Music Thurs - Sun, Sand Volleyball Courts, Horseshoe Pits, Hot Tub

To Rent: Sleeping cabins, Rentals w/bathroom, Rentals w/kitchenette Restrictions: Quiet Time: 12:00 AM - 7:00 AM, Walkins Welcome, 21 years old + older ONLY, April thru October

Holiday Shores Campground & Resort, Inc 🗒 🌌 😓 🖫 🗲 3900 River Rd, Wisconsin Dells, 53965

Phone: 608-254-2717 | Fax: 608-253-3050 | Website: www.holiday-shores.com Season: May - October | Owner/Manager: The Ward Family

Driving Directions: From downtown Dells, 4 miles N on Hwy 13 or River Rd

2025 Rate Range: \$32.00 - \$52.00 | 2200 ft shore frontage

Limited Accessibility for people with disabilities. Please call for specifics. Sites and Services: 600 Total Sites, 20 Full Hookups, 123 Water/Elec Hookups, 57 Pull Throughs, 350 Seasonal Sites, 150 Overnight Sites, Dump station, Free showers, Offsite storage, LP gas, Groceries, Laundry, Snack bar, WIFI/Hot Spots, Worship service, Wood for sale, ATM, Credit cards accepted

Additional Recreation: Pavillion/rec hall, Game room, Outdoor movies, Bait, Boat launch, Themed weekends, Fire Truck rides, 2 pools, Club 21

To Rent: Sleeping cabins, Rentals w/bathroom, Rentals w/kitchenette, Motorized watercraft, Non-motorized watercraft, Golf carts, Motel Units, Parasailing Nearby: Chula Vista Water Park & other Wisconsin Dells Attractions

Restrictions: Reservations Required, Quiet Time: 10:30pm-8:00am, No pets in Rental Units, No wood brought in See Ad Page 34.

Nature's Touch Campground RV Park E10096 Trout Rd,Wisconsin Dells, 53965 | Phone: (608) 253-3122

Website: naturestouchcampground.com Email: naturestouchcampground@gmail.com

Season: Spring, Summer, Fall | Owner/Manager: Jess Greco

Driving Directions: From 190/194N take exit 89 for WI-23S. L on 23S, R on County

Rd P. R on birchwood Rd, Sharp Right on Trout Rd

Family Fun - Nature - Adventure

Limited Accessibility for people with disabilities. Please call for specifics. Sites and Services: 111 Total Sites, 15 Full Hookups, 24 Water/Elec Hookups, 4 Pull Throughs, 20 Seasonal Sites, 27 Overnight Sites, Dump station, Free showers, Laundry, WIFI/Hot Spots, Wood for sale

Additional Recreation: Game room, Outdoor movies, Themed weekends To Rent: Sleeping cabins, Rentals w/bathroom, Rentals w/kitchenette Nearby: Downtown Dells, Noah Ark, Duck Tours

Sherwood Forest Camping & R.V. Park 🗒 👺 🖷 🏌

2852 Wisconsin Dells Parkway, Wisconsin Dells, 53965 | Phone: 608-254-7080

Fax: 608-254-7234 | Website: www.sherwoodforestcamping.com

Email: info@sherwoodforestcamping.com

Season: 5/1 - 10/15 | Owner/Manager: Bradley & Becky Gussel

Driving Directions: From 190/94 exit 87, East to Hwy's 12 & 16, Northwest 3 blocks 2025 Rate Range: \$30.00 -\$57.00

Near all area attractions | WACO Satisfaction Guarantee

Limited Accessibility for people with disabilities. Please call for specifics. Sites and Services: 185 Total Sites, 46 Full Hookups, 133 Water/Elec Hookups, 25 Pull Throughs, 36 Seasonal Sites, 181 Overnight Sites, Dump station, Free showers, Offsite storage, LP gas, Groceries, Laundry, Public phone, Snack bar, WIFI/Hot Spots, Wood for sale, ATM, Credit cards accepted

Additional Recreation: Pavillion/rec hall, Game room, Wagon rides, Jumping pillow, Outdoor movies, Space ball, Themed weekends, Splash Pad

To Rent: Sleeping cabins, Rentals w/bathroom

Nearby: Boat & Duck Tours, water parks, mini-golf parks

Restrictions: Quiet Time: 10:00 PM - 7:00 AM

Western Woods Campground 💹 🤡 🖷 W864 County Road J, Wisconsin Dells, 53965

Phone: (608) 501-7140 | Fax: 608.868.4703

Website: campwesternwoods.com | Email: info@campwesternwoods.com Season: May 1st - October 15th | Owner/Manager: Erik & Lexi Samuelsen Driving Directions: 190/94 to Exit 85 Highway 12, West on Highway 12 1/4 Mile to County Road J, Right on County J to park entrance in 1/4 Mile.

Western Themed Family Campground

Sites and Services: 110 Total Sites, 100 Water/Elec Hookups, 20 Pull Throughs, 70 Seasonal Sites, 40 Overnight Sites, Dump station, Free showers, LP gas, Groceries, Laundry, Snack bar, WIFI/Hot Spots, Wood for sale, Credit cards accepted Additional Recreation: Pavillion/rec hall, Wagon rides, Themed weekends To Rent: Sleeping cabins, Rentals w/bathroom, Rentals w/kitchenette Nearby: Downtown WI Dells, Dells Waterpark, Ho-Chunk Casino



Yogi Bear Jellystone Park 🗒 🟯 🌭 🕮 🐧 🗲









S1915 Ishnala Rd, Wisconsin Dells, 53965 | Phone: (608) 254-2568 | Fax: 608-254-8071 Website: www.dellsjellystone.com | Email: reservations@dellsjellystone.com Season: 05/10 -9/15 | Owner/Manager: Brent Gasser

Driving Directions: From I-90/94 take exits #92 or #89 and follow the Yogi Bear TM signs | **2025 Rate Range:** \$69.00 - \$619.00

Best Value in Dells/Near all area Attractions | WACO Satisfaction Guarantee Limited Accessibility for people with disabilities. Please call for specifics. Sites and Services: 245 Total Sites, 45 Full Hookups, 150 Water/Elec Hookups, 8 Pull Throughs, 245 Overnight Sites, Dump station, Free showers, LP gas, Groceries, Laundry, Restaurant/bar, Snack bar, WIFI/Hot Spots, Wood for sale, ATM, Credit cards accepted | Additional Recreation: Pavillion/rec hall, Game room, Wagon rides, Outdoor movies, Themed weekends, Whirlpool, Activity pool, Water Playground, New 2024: Exciting improvements for our guest enjoyment To Rent: Sleeping cabins, Rentals w/bathroom, Rentals w/kitchenette, Rentals ADA compliant, Housekeeping rentals, Non-motorized watercraft, Golf carts, Mini Golf, Kayaks, Rafts | Nearby: Noah's Ark, MT Olympus, Kalahari Indoor Waterpark & Tom Foolerys | Restrictions: Quiet Time: 10:00 PM

WONEWOC:







Chapparal Campground LLC 🗒 🟯 😓 🗟 🕅 😭 S316 Dreamland Dr., Wonewoc, 53968 | Phone: 608-464-3200

 $\textbf{Website:} \ www.chapparal.com \ | \ \textbf{Email:} \ chapparal.campground@gmail.com$ Season: 4/15 - 10/15 | Owner/Manager: Dennis & Diane Plantenberg **Driving Directions:** From State Hwy 12 South to State Hwy 33 West, 18 miles. 2025 Rate Range: \$40.00-\$61.00

Mostly wooded, Large sites. | WACO Satisfaction Guarantee Limited Accessibility for people with disabilities. Please call for specifics. Sites and Services: 189 Total Sites, 75 Full Hookups, 92 Water/Elec Hookups, 38 Pull Throughs, 76 Seasonal Sites, 113 Overnight Sites, Dump station, Pay showers, Laundry, Restaurant/bar, Snack bar, WIFI/Hot Spots, Wood for sale, Credit cards accepted | Additional Recreation: Pond, Pavillion/rec hall, Outdoor movies, ATV trails, Themed weekends, Splash Waterpark | To Rent: Sleeping cabins, Rentals w/ bathroom, Rentals w/kitchenette, Non-motorized watercraft, Golf carts Nearby: Wisconsin Dells, Lake Redstone, Ho Chunk Casino

Restrictions: Reservations Required, Quiet Time: 10:00 PM, No outside wood

WANTED - ATV LOVERS

HOLLY WOOD HILL CAMPGROUND & RV www.hollywoodhillcampgroundrv.com

ROCK LAKE LODGE & CAMPGROUND www.rocklakecampground.com

| Melcome to | | | |
|--|---------|----------------|----------------|
| EAST WISC | | 81 | \Box |
| WATERS | Listing | Total Sites | See Ad Page |
| Annie Greek Communicated De Dove | Page | | Page |
| Apple Creek Campground, De Pere | 41 | 158 | |
| Baileys Grove Travel Park & Campground, Baileys Harbor | 40 | 115 | |
| Baileys Woods Campground, Baileys Harbor | 40 | 76 | |
| Beach Harbor Resort and Campground, Sturgeon Bay | 46 | 12 | |
| Beantown Campground, Baileys Harbor | 40 | 78 | |
| Bear Lake Campground, Manawa | 45 | 200 | 44 |
| Benson's Century Camping Resort, Campbellsport | 40 | 250 | 41 |
| Blue Top Resort, Fremont | 42 | 60 | |
| Breezy Hill Campground Fond Du Lac/Eden, Fond Du Lac | 42 | 180 | |
| Camp 10 Campground, Reedsville | 46 | 89 | |
| Cedar Springs Golf Course & Campground, Manawa | 45 | 30 | |
| Deerhaven Campground, Waupaca | 49 | 83 | |
| Evergreen Campsites, Wild Rose | 50 | 324 | 3 |
| Fish Creek Campground, Fish Creek | 42 | 84 | |
| Fond Du Lac East/Kettle Moraine KOA, Glenbrulah | 43 | 322 | |
| Fremont RV Campground, Fremont | 43 | 283 | |
| Frontier Wilderness Campground, Egg Harbor | 41 | 240 | |
| Geitner Homestead Equine Campground, Sturgeon Bay | 46 | 29 | |
| Grand Valley Campground, Kingston | 43 | 221 | 42 |
| Green Lake Campground, Green Lake | 43 | 388 | |
| Guth's Resort, Weyauwega | 50 | 60 | |
| Harbour Village Resort, Sturgeon Bay | 46 | 200 | |
| Hickory Oaks, Oshkosh | 45 | 77 | |
| Hoeft's Resort & Campground, Inc., Cascade | 41 | 173 | |
| HTR Door County Campground & RV Resort, Egg Harbor | 41 | 160 | |
| Hucklberry Acres Campgrounds, New London | 45 | 206 | |
| Hy-Land Court, Ellison Bay | 42 | 41 | |
| lola Pines Campground, Inc., Iola | 43 | 85 | |
| Kalbus Country Harbor, Inc., Oshkosh | 45 | 83 | |
| Kewaunee RV & Campground, LLC, Kewaunee | 43 | 74 | |
| | 45 | 602 | 44 |
| Kinney Lake Campground, Marion | | | |
| Lakeview RV Park & Cabins, Chilton | 41 | 179 | 47 |
| Maple View Campground, Kewaunee | 43 | 100 | |
| Oakwood Campsites, Wild Rose | 50 | 167 | |
| Oasis Campground & Waterpark, Hancock | 49 | 283 | 44 |
| On The Rocks Family Kampground, Gresham | 43 | 205 | |
| Paradise Pines, Neshkoro | 45 | 85 | |
| Pine Grove Campground, LLC, Shawano | 46 | 278 | |
| Plymouth Rock Camping Resort, Plymouth | 46 | 670 | |
| Rock Rips Campground, LLC, Wolf River | 50 | | |
| Rose's Enchanted Forest Campground, LLC, Wild Rose | 50 | 78 | |
| Royal Oaks Legendary Lodging, Waupaca | 49 | 22 | |
| Rustic Timbers Door County Camping, Egg Harbor | 41 | 248 | |
| Rustic Woods, Waupaca | 49 | 168 | |
| Sleepy Hollow Farm Campground, Oshkosh | 45 | 199 | |
| The R Campground, Oshkosh | 46 | 125 | |
| Tilleda Falls Campground, Tilleda | 49 | 46 | |
| Timber Trail Campground, LLC, Algoma | 40 | 70 | |
| Tranquil Timbers Camping Resort, Sturgeon Bay | 46 | 276 | |
| Wagon Trail Campground LTD, Ellison Bay | 42 | 145 | |
| Washington Island Campground, Washington Island | 46 | 106 | |
| Waupaca S'more Fun Campground, Waupaca | 49 | 115 | 49 |
| Wilson Lake Campground and Resort, Wild Rose | 50 | 220 | |
| Wolf River Campground, New London | 45 | 232 | 50 |
| with river campground, new conduit | 40 | 232 | 50 |



Playground

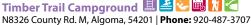




Fishing

ALGOMA

Timber Trail Campground 📕 遙 🌭 礍 🥻 🗲



Website: timbertrailcampgrounds.com | Email: timbertrailcampgrounds@gmail.com

Season: Mid April to Mid Oct | Owner/Manager: Eddie & Jen Owen

Driving Directions: From Green Bay, Hwy 54 E 20 miles, left on Co D, 1.5 miles right on CoS 3 miles, left on CoM 1.5 miles to campground

Minutes from Door County | WACO Satisfaction Guarantee

Sites and Services: 70 Total Sites, 67 Water/Elec Hookups, 4 Pull Throughs, Dump station, Pay showers, Offsite storage, LP gas,, Laundry WIFI/Hot Spots, Wood for sale, ATM, Credit cards accepted

Additional Recreation: Pond, Pavillion/rec hall, Game room, Jumping pillow, Outdoor movies, Themed weekends, River Fishing, Lake Michigan Fishing, hiking trails, River Kayaking & Canoeing, Horse Trail, Off Leash Dog Area, Petting Zoo

To Rent: Sleeping cabins, Rentals w/bathroom, Rentals w/kitchenette, Housekeeping rentals, Non-motorized watercraft, Bikes, Camper rentals

Nearby: Lake Michigan fishing, beach, Ice Age biking/hiking trail

Restrictions: Quiet Time: 11:00 PM - 9:00 AM no pets in cabin rental, 3 night min on holiday weekends..

BAILEYS HARBOR

Baileys Grove Travel Park & Campground

2552 Cty Rd, F & EE, Baileys Harbo, 54202

Phone: 920-839-2559 | Website: http://www.baileysgrovecampground.com/ Season: Y | Owner/Manager: Tom & Kim Goelz /RV Resort Management LLC Sites and Services: 115 Total Sites

Baileys Woods Campground

2701 County Hwy EE, Baileys Harbor' 54202

Phone: (262) 470-7091 | Website: www.baileyswoodscampground.com Season: May 11 - Oct 20 | Owner/Manager: Chuck & Ginny Terpstra

Driving Directions: Hwy 57 North to Baileys Harbor, West on Hwy F, 1/2 mile on

Hwy EE | 2025 Rate Range: \$42.00 - \$62.00

Sites and Services: 76 Total Sites, Dump station, Free showers, Laundry, WIFI/Hot Spots, Credit cards accepted | Additional Recreation: Indoor/Outdoor Games Nearby: Beaches, Boat launch, Farm Markets, Wineries, Beer, Dining, Biking, Golf, Shopping

Restrictions: Quiet Time: 10:00 PM - 7:00 AM, Pets on leash

Beantown Campground 💹 🤡

8400 Cty Rd F, PO Box 433, Baileys Harbor, 54202 | Phone: (920) 839-1439

Fax: 920-839-9251 | Website: www.beantowncampground.com Email: jbench1962@yahoo.com | Owner/Manager: John Anderson Driving Directions: From 8398 Hwy F, 1 mile West off 57 Baileys Harbor 2025 Rate Range: \$25.00 - \$98.00 | WACO Satisfaction Guarantee

Sites and Services: 78 Total Sites, 60 Full Hookups, 12 Water/Elec Hookups, 47 Pull Throughs, 15 Seasonal Sites, 63 Overnight Sites, Dump station, Free showers, Groceries, Laundry, Cable/tv/hookup, Snack bar, WIFI/Hot Spots, Wood for sale, Credit

Additional Recreation: Pavillion/rec hall, Game room, Snowmobile trails, Horseshoes, Bocce Ball | To Rent: Sleeping cabins, Rentals w/bathroom, Rentals w/ kitchenette, Housekeeping rentals

Nearby: Wineries, Micro Brews, Farm Markets

CAMPBELLSPORT

Benson's Century Camping Resort 🟯 🤡 🐻 🗲



N3845 State Road 67, Campbellsport, 53010

Phone: 920-533-8597 | Website: www.bensonscampground.com

Season: Mid May-10/15 | Owner/Manager: Nancy Benson

Driving Directions: From Milwaukee, 45 North to hwy 67, 2 miles North of Dundee 2025 Rate Range: \$25.00 - \$75.00 per night 2 Adults | Shaded and open sites Limited Accessibility for people with disabilities. Please call for specifics. Sites and Services: 250 Total Sites, Dump station, Pay showers, LP gas, Groceries, Wood for sale, ATM

Additional Recreation: Game room, Outdoor movies, Boat launch

To Rent: Boats & Canoes & Kayaks | Nearby: Road America, EAA Fly In, Wade House Restrictions: Quiet Time: 11:00 PM, Tents & Pets Welcome (Must be kept on leash) See Ad Page 41.



275

46

CASCADE

Hoeft's Resort & Campground, Inc. 🟯 🌭 🐧 🗲



W9070 Crooked Lake Dr, Cascade, 53011 | Phone: 262-626-2221 Website: www.hoeftsresort.com | Email: hoeftsresort@aol.com

Season: 5/1 - 10/15 | Owner/Manager: Paul Hoeft

Driving Directions: 12 miles from Kewaskum on 45, N to 67, right 1/2 mile on SS and follow signs | 2025 Rate Range: \$36 - \$50

Northern Kettle Moraine Area | WACO Satisfaction Guarantee Limited Accessibility for people with disabilities. Please call for specifics.

Sites and Services: 173 Total Sites, 120 Seasonal Sites, 53 Overnight Sites, Dump station, Pay showers, Groceries, Laundry, Restaurant/bar, Snack bar, WIFI/Hot Spots, Wood for sale, ATM, Credit cards accepted

Additional Recreation: Game room, Bait, Boat launch, Basketball Court To Rent: Housekeeping rentals, Non-motorized watercraft, Basketball Court

Nearby: Road America, Golfing, EAA

Restrictions: Quiet Time: 10:00 PM - 8:00 AM, 71/2 hp limit on lake

CHILTON



Lakeview RV Park and Cabins N4475 Ledge Road P.O. Box 83, Chilton, 53014

Phone: (920) 439-1495 | Website: www.LakeViewRVParkandCabins.com

Email: lakeviewspecialevents@gmail.com

Season: 4/1 - 10/31 | Owner/Manager: Mike Hooker & Carol Letner

Driving Directions: 1 1/2 miles South of the town of Stockbridge, Just 25 minutes from Appleton, 20 minutes Fond Du Lac, and Manitowoc East side of Lake Win-

nebago | **2025 Rate Range:** \$26.00 - \$43.00

Over Looking Lake Winnebago, WACO Satisfaction Guarantee

Sites and Services: 179 Total Sites, 168 Water/Elec Hookups, 5 Elec Only Hookups, 60 Seasonal Sites, 108 Overnight Sites, Dump station, Pay showers, Offsite storage, Groceries, Laundry, Restaurant/bar, Snack bar, WIFI/Hot Spots, Wood for sale, ATM, Credit cards accepted

Additional Recreation: Pavillion/rec hall, Game room, Jumping pillow, Snowmobile trails, Themed weekends, Disc & Mini - Golf, Shuffleboard, Basketball, Volleyball, Dog Exercise-Park, Nearby Lake Access, Gaga ball

To Rent: Sleeping cabins, Golf carts, 10 Wonderful Log Cabins Nearby: Boat Launch, Golf, Hiking Trail, State Park, Caves

Restrictions: Quiet Time: 11:00 PM

GPS Coordinates: 44.09878 by -88,28467 See Ad Page 47.

DE PERE

Apple Creek Campground 🗒 🤡 🚾

N3831 County Rd U, De Pere, 54115 | Phone: 920-532-4386 | Fax: 920-532-0133 Website: www.applecreekcamping.com | Email: mail@applecreekcamping.com

Season: April to Nov | Owner/Manager: Pam Packee

Driving Directions: From Green Bay/Appleton, Hwy 41 to exit 154 (County Road U), NW 1/4 mile | 2025 Rate Range: \$45.00 - \$55.00

Shaded and Open Sites | WACO Satisfaction Guarantee

Sites and Services: 158 Total Sites, 155 Water/Elec Hookups, 10 Pull Throughs, 20 Seasonal Sites, 135 Overnight Sites, Dump station, Pay showers, Offsite storage, LP gas, Groceries, Laundry, Snack bar, WIFI/Hot Spots, Wood for sale, ATM, Credit cards

Additional Recreation: Pond, Pavillion/rec hall, Game room, Wagon rides, Heated swimming pool, Adjoining Golf Course, Lambeau Field | To Rent: Sleeping cabins

Nearby: Lambeau Field, Golf Course, Oneida Casino

Restrictions: Quiet Time: 10:30 PM - 7:30 AM, must be 21 yrs. to rent site

GPS Coordinates: 44°356414-88°189934

EGG HARBOR

Frontier Wilderness Campground 🗒 🤡 🐻



4375 Hillside Road, Egg Harbor, 54209

Phone: 920-868-3349 | Fax: 920-868-9601 | Website: www.frontierwildernesscampground.com | Email: frontierwildernesscampground@yahoo.com

Season: 5/1 - 10/31 | Owner/Manager: Todd Rasmussen

Driving Directions: From Sturgeon Bay 11 miles N on 42, turn right after Frontier Wilderness sign

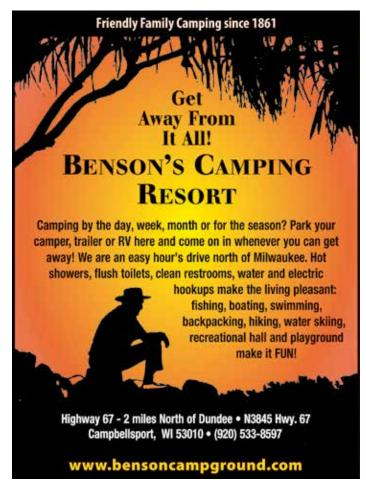
Beautiful family oriented campground | WACO Satisfaction Guarantee Limited Accessibility for people with disabilities. Please call for specifics.

Sites and Services: 240 Total Sites, 5 Pull Throughs, 183 Seasonal Sites, 49 Overnight Sites, Dump station, Pay showers, LP gas, Groceries, Laundry, WIFI/Hot Spots, Wood for sale, ATM, Credit cards accepted

Additional Recreation: Pavillion/rec hall, Game room, Heated Indoor Swimming pool, Bounce House

To Rent: Sleeping cabins, Golf carts Nearby: Beaches, shopping, golf

Restrictions: Quiet Time: 10:00 PM - 8:00 AM



HTR Door County Campground & RV Resort 🗒 😓



8164 Egg Harbor Rd, Egg Harbor, 54209

Phone: (920) 868-3278 | Website: htrdoorcounty.com | Email: info-dcc@htrresorts. com | Season: Mid May - Mid October | Owner/Manager: Becky Lemons (Office Mang.) | Driving Directions: 1 mile N of Egg Harbor on Hwy 42 (Egg Harbor Rd) 2025 Rate Range: \$42 - \$95

Wooded - Big Rig Friendly | WACO Satisfaction Guarantee

Sites and Services: 160 Total Sites, 145 Full Hookups, 30 Pull Throughs, 30 Seasonal Sites, 130 Overnight Sites, Dump station, Free showers, Groceries, Laundry, WIFI/Hot Spots, Wood for sale, Credit cards accepted

Additional Recreation: Pavillion/rec hall, Game room

To Rent: Sleeping cabins, A-Frames/Cabins Nearby: Beaches, Shopping, Dining

Restrictions: Quiet Time: 10:00 PM, Must be 21+ to rent site..

Rustic Timbers Door County Camping 🗒 🤡 🐻



4906 Court Road, Egg Harbor' 54209

Phone: 920-868-3151 | Fax: 920-868-9861 | Website: rustictimbersdoorcountycamping.com | Email: rustictimbersdcc@gmail.com

Season: May 15th - Oct 31st | Owner/Manager: Sherrie & Brian Patten Driving Directions: N on Hwy 42 from Green Bay to Sunny Point Road, Right to Court Road, then Left to campground

2025 Rate Range: Prices Vary | Quiet, Clean, Large, RV Sites

Sites and Services: 248 Total Sites, 78 Full Hookups, 44 Water/Elec Hookups, 38 Pull Throughs, 128 Seasonal Sites, 5 Overnight Sites, Dump station, Free showers, Offsite storage, LP gas, Groceries, Laundry, Restaurant/bar, Snack bar, WIFI/Hot Spots, Wood for sale, ATM, Credit cards accepted

Additional Recreation: Pavillion/rec hall, Wagon rides, Jumping pillow, Bands, Pickleball, Horseshoes, Gaga Pit, Trampoline Basketball, Heated Pool

To Rent: Sleeping cabins, Rentals w/bathroom, Rentals w/kitchenette

Nearby: Shopping, Golfing, Dining

Restrictions: Quiet Time: 11:00 PM - 7:00 AM, NO ATV/UTV.

Additional Reference Listing in Door County

Visit Our Website & Enter for a Chance to Win Free Camping! Check out our Promotions & Events pages for more information! www.wisconsincampgrounds.com



ELLISON BAY

Hv-Land Court

11503 HWY 42, Ellison Bay, 54210

Phone: (920) 854-4850 | Website: www.hylandcourt.com | Email: camp@hyland-

Season: 5/1 - 11/1 | Owner/Manager: Cameron Hilander

Driving Directions: Located on Hwy 42, 2 miles North of Sister Bay

2025 Rate Range: \$50.00 - \$65.00

Quiet, Wooded, Landscaped, Spacious Sites | WACO Satisfaction Guarantee Sites and Services: 41 Total Sites, 31 Full Hookups, 10 Water/Elec Hookups, Dump station, Free showers, Laundry, Cable/tv/hookup, WIFI/Hot Spots, Wood for sale, Credit cards accepted

Additional Recreation: Parkwide-WI-FI, fire-rings, Ice, picnic tables. Nearby beaches & parks

Nearby: Water Activities, Town and County/State Parks, Shopping Restrictions: Quiet Time: 10:00 PM, Reservations preferred GPS Coordinates: Long: N45°10.864' Lat: W087°07.625'

Wagon Trail 👺 🕅

1190 County Rd ZZ, Ellison Bay, 54210

Phone: 920-854-4818 | Website: www.wagontrailcampground.com

Email: wtc@wagontrailcampground.com

Season: Mid May - Mid Oct | Owner/Manager: Tim & Kathy Guckenberg

Driving Directions: From Sister Bay, 6 miles NE on Cty Rd ZZ

2025 Rate Range: \$45 - \$170 | Wooded, by Lake Michigan | WACO Satisfaction

Sites and Services: 145 Total Sites, 12 Full Hookups, 123 Water/Elec Hookups, 9 Pull Throughs, 60 Seasonal Sites, 85 Overnight Sites, Dump station, Free showers, LP gas,

Groceries, Laundry, WIFI/Hot Spots, Wood for sale, Credit cards accepted Additional Recreation: Game room, Bait, Fish cleaning house, Horseshoes, Volleyball, Hiking trails, beach nearby

To Rent: Sleeping cabins, Rentals w/bathroom, Rentals w/kitchenette, yurts, sitting

Nearby: Swimming beach, boat launch

Restrictions: Quiet Time: 10:00 PM to 8:00 AM, 21 yrs to rent site..

FISH CREEK

Fish Creek Campground & RV LLC 👺 ங

3709 Cty Rd F, Fish Creek, 54212

Phone: (920) 495-2267 | Website: www.fishcreekcampground.com

Email: fishcreekcampgroundwi@gmail.com

Season: May – October | Owner/Manager: Cary Lauritzen & Cheri Lauritzen Driving Directions: From Hwy 42 to Fish Creek. Right on Cty. Rd. F, 3/4 mile ahead on right

2025 Rate Range: \$50.00 - \$110.00/ night | Quiet Family Campground **WACO Satisfaction Guarantee**

Sites and Services: 84 Total Sites, 84 Water/Elec Hookups, 23 Pull Throughs, 35 Seasonal Sites, 49 Overnight Sites, Dump station, Free showers, Groceries, Laundry, WIFI/Hot Spots, Wood for sale, Credit cards accepted

Additional Recreation: Pavillion/rec hall, Game room, Fish cleaning house, Basketball, Pickleball, Gaga ball, Community bonfires, Volleyball, Game room

To Rent: Sleeping cabins, Pet Friendly

Nearby: Fish Creek, Peninsula State Park, Northern Sky Theater Restrictions: Quiet Time: 10:00 PM to 8:00 AM, strict 5mph speed limit

FOND DU LAC

Breezy Hill Campground Fond Du Lac/Eden 🖺 基 🌭 📾 🚄



N4177 Cearns Lane, Fond Du Lac, 54937 | Phone: 920-477-2300

Website: www.breezyhillcamp.com | Email: breezyhillcampground@gmail.com Season: Year Round | Owner/Manager: Sara Wiltzius (Mang.) (Jon Wiltziuis Owner) Driving Directions: Take HWY 41 to Exit 92, Drive 1 1/2 miles East on CR B, Turn North on Cearns Lane by Breezy Hill Campground Sign

Heated Pool, Jumping Pillow, 2 Catch & Release fishing ponds, Swimming Pond **WACO Satisfaction Guarantee**

Limited Accessibility for people with disabilities. Please call for specifics.

Sites and Services: 180 Total Sites, 85 Full Hookups, 53 Water/Elec Hookups, 55 Pull Throughs, 80 Seasonal Sites, Dump station, Free showers, Offsite storage, LP gas, Groceries, Laundry, Snack bar, WIFI/Hot Spots, Wood for sale, ATM, Credit cards

Additional Recreation: Pond, Pavillion/rec hall, Game room, Wagon rides, Jumping pillow, Outdoor movies, Bait, Snowmobile trails, Themed weekends, Catch & Release Fishing/Ponds - 2, gaga ball pit

To Rent: Sleeping cabins, Rentals w/bathroom, Pedal carts

Nearby: EAA Air Venture, Lakeside Park (Walleye Weekend), Kettle Moraine

Restrictions: Quiet Time: 10:00 PM - 8:00 AM, Pets on leash **GPS Coordinates:** Lat: 43°689265 Long 88°411578

FREMONT

Blue Top Resort 🟯 😓 🥊

1460 Wolf River Drive, Fremont, 54940

Phone: (920)446-3343: Website: bluetopresort.com | Email: bluetopresort@gmail.

com | Season: 4/15 - 10/31 | Owner/Manager: Reid & Alecia Raschke

Driving Directions: Hwy 41 North to Hwy 45 North, on Hwy 10 West to Hwy 110

West, 11/2 miles past Fremont Bridge

2025 Rate Range: \$24.00 - \$145.00 | Grassy, Shady, Lake side, clean

WACO Satisfaction Guarantee

Sites and Services: 60 Total Sites, 8 Water/Elec Hookups, 16 Elec Only Hookups, 4 Pull Throughs, 34 Seasonal Sites, 26 Overnight Sites, Dump station, Free showers, Offsite storage, Laundry, WIFI/Hot Spots, Wood for sale

Additional Recreation: Pond, Bait, Boat launch, Fish cleaning house, Horseshoes, Basketball, Sand Volleyball

To Rent: Housekeeping rentals, Motorized watercraft, 5 Cottages (Sleep 2-7)

Nearby: Golf Course, Tubing, Petting Zoo Restrictions: Quiet Time: 11PM - 8AM



Fremont RV Campground 🗒 🌭 🗓 🐧 🗲

E6506 Hwy 110, PO Box 497, Fremont, 54940 **Phone:** (920) 284-6343 | **Fax:** 920-446-3450

Website: https://thousandtrails.com/wisconsin/fremont-rv-campground

Email: fremontrv@equitylifestyle.com Season: Mid April - Mid October Owner/Manager: Beth Wohlrabe

Driving Directions: From Appleton, go 22 miles West on US Hwy 10 On beautiful Partridge Lake | WACO Satisfaction Guarantee

Limited Accessibility for people with disabilities. Please call for specifics.

Sites and Services: 283 Total Sites, 92 Full Hookups, 127 Water/Elec Hookups, 33 Pull Throughs, 135 Seasonal Sites, 148 Overnight Sites, Dump station, Free showers, LP gas, Groceries, Laundry, Snack bar, WIFI/Hot Spots, Wood for sale, Credit cards

Additional Recreation: Pond, Pavillion/rec hall, Game room, Wagon rides, Jumping pillow, Outdoor movies, Themed weekends

To Rent: Sleeping cabins, Rentals w/bathroom, Rentals w/kitchenette, Rentals ADA compliant, Motorized watercraft, Non-motorized watercraft, Golf carts, Housekeeping cottages with full bathroom, Pontoons

Nearby: Wolf River, Tubing, Golf courses, Canoe trips

Restrictions: Reservations Required, Quiet Time: 11:00 PM to 8:00 AM, 2 night

minimum-Holiday 3 night

GLENBEULAH

Fond du Lac East/Kettle Moraine KOA 🗒 🌭 📾 🐧

N5456 Division Rd, Glenbeulah, 53023

Phone: (800) 562-0843 | Website: koa.com/campgrounds/kettle-moraine/

Email: kettlemoraineKOA@suncommunities.com

Season: Mid April - Mid Oct | Owner/Manager: Jenny Fenske

Driving Directions: From Fond du Lac, 18 miles E on Hwy 23, S on Cty G, East on

Cabins, VIP, Rustic | WACO Satisfaction Guarantee

Limited Accessibility for people with disabilities. Please call for specifics.

Sites and Services: 322 Total Sites, 12 Full Hookups, 99 Water/Elec Hookups, 3 Pull Throughs, 200 Seasonal Sites, 110 Overnight Sites, Dump station, Free showers, LP gas, Groceries, Laundry, Public phone, Snack bar, Worship service, Wood for sale, ATM, Credit cards accepted

Additional Recreation: Pavillion/rec hall, Game room, Outdoor movies, Themed weekends, Petting Farm, Saturday entertainment, Miniature Golf

To Rent: Sleeping cabins, Rentals w/bathroom, Rentals w/kitchenette, Golf carts,

Nearby: Wade House, EAA, Ice Age Museum

Restrictions: Quiet Time: 11:00 PM - 8:00 AM, No pets in VIP Rentals

GREEN LAKE

Green Lake Campground 🗵 遙 🌭 礍 🥻 🗲

W2360 State Road 23, Green Lake, 54941

Phone: 920-294-3543 | Website: www.greenlakecampground.com

Season: 04/15 - 10/15

Owner/Manager: Rick & Greg Pierce

Driving Directions: One mile West of Green Lake on State Road 23

2025 Rate Range: \$71.00 - \$89.00

Nine Hole Golf Course | WACO Satisfaction Guarantee

Sites and Services: 388 Total Sites, 46 Full Hookups, 101 Water/Elec Hookups, 15 Pull Throughs, 241 Seasonal Sites, 147 Overnight Sites, Dump station, Free showers, LP gas, Groceries, Laundry, Snack bar, WIFI/Hot Spots, Wood for sale, Credit cards

Additional Recreation: Pond, Pavillion/rec hall, Outdoor movies, Bait, Themed weekends, Nine-Hole Golf Course, Pickleball, Mini Golf

To Rent: Sleeping cabins, Rentals w/bathroom, Rentals w/kitchenette, Paddle Boards, Kavaks

Restrictions: Reservations Required, Quiet Time: 11:00 PM

On The Rocks Family Kampground 🟯 🗓 🐧 🗲

W12505 Roosevelt Rd, Gresham, 54128

Phone: (715) 787-3632 | Website: ontherocksfk.com

Email: ontherocksfk@gmail.com

Season: year round | Owner/Manager: Joe & Angie Luebke

Driving Directions: Located midway between Green Bay & Wausau, 4 miles north of hwy 29, between Shawano & Wittenburg.

2025 Rate Range: \$25 - \$110 Seasonal \$2500 - \$4000

Large, Family Owned Campground | WACO Satisfaction Guarantee Limited Accessibility for people with disabilities. Please call for specifics.

Sites and Services: 205 Total Sites, 204 Water/Elec Hookups, 16 Pull Throughs, 149 Seasonal Sites, Dump station, Free showers, Groceries, Laundry, Restaurant/bar, Snack bar, WIFI/Hot Spots, Wood for sale, ATM, Credit cards accepted

Additional Recreation: Pond, Game room, Jumping pillow, Themed weekends To Rent: Sleeping cabins, Rentals w/bathroom, Rentals w/kitchenette, Non-motorized watercraft, Golf carts

Nearby: North Star Casino

Restrictions: Reservations Required, Quiet Time: 11PM

GPS Coordinates: 44.83968 88.87993

IOLA

Iola Pines Campground, Inc. 🗒 😓 ங



100 Fairway Dr., Iola, 54945

Phone: 715-445-3489 | Website: www.iolapines.com Season: 5/1 - 11/30 | Owner/Manager: Eugene & Kristie Corazalla

Driving Directions: From Iola, County G & J, East 1/2 miles

2025 Rate Range: \$20.00 - \$37.00 | Shaded and open sites | WACO Satisfaction Guarantee

Sites and Services: 85 Total Sites, 16 Full Hookups, 78 Water/Elec Hookups, 3 Pull Throughs, 45 Seasonal Sites, 40 Overnight Sites, Dump station, Free showers, Groceries, WIFI/Hot Spots, Wood for sale, Credit cards accepted

Additional Recreation: Pavillion/rec hall, Game room, Outdoor movies, Snowmobile trails, Themed weekends

Nearby: Fishing, golf, dining Restrictions: Quiet Time: 11:00 PM

KEWAUNEE

Kewaunee RV & Campground 333 Terragua Drive, Kewaunee, 54216



Phone: 920-388-4851 | Website: www.kewauneerv.com

Season: 4/26 to 10/13 | Owner/Manager: Pat and Dee Biwer Driving Directions: From Kewaunee, N on Hwy 42 1.2 miles, left side (W)

2025 Rate Range: 30.00-60.00

Large Pull Thru Sites | WACO Satisfaction Guarantee

Sites and Services: 74 Total Sites, 50 Full Hookups, 24 Water/Elec Hookups, 64 Pull Throughs, 24 Seasonal Sites, 50 Overnight Sites, Dump station, Free showers, Offsite

storage, LP gas, Laundry, WIFI/Hot Spots, Wood for sale Additional Recreation: Game room, Barrel Train Rides, Gaga Ball Pit

To Rent: Sleeping cabins, 4 Sleeping Cabins

Nearby: Green Bay, Door County, Manitowoc/Two Rivers

Restrictions: Quiet Time: 11:00 PM - 7:00 AM Maple View Campground

N1267 Norman Road, Kewaunee, 54216

Phone: 920-776-1588 | Fax: 920-776-1009 | Website: www.mapleviewcampground.

Season: 5/1 - 10/15 | Owner/Manager: Stan & Joyce LaCrosse

Driving Directions: From Kewaunee, 5 miles S on Hwy 42, then 3 miles W on Hwy G

to Norman, left 500'S on Norman Rd

2025 Rate Range: \$30.00 - \$70.00 | WACO Satisfaction Guarantee Limited Accessibility for people with disabilities. Please call for specifics.

Sites and Services: 100 Total Sites, 25 Full Hookups, 65 Water/Elec Hookups, 5 Pull Throughs, 50 Seasonal Sites, 45 Overnight Sites, Dump station, Free showers, Offsite storage Laundry, Wood for sale

Additional Recreation: Pond, Pavillion/rec hall, Special events throughout the season see website

To Rent: Sleeping cabins, Non-motorized watercraft, Pedal carts Nearby: Lake Michigan boat launch & fishing, Green Bay, Door County Restrictions: Quiet Time: 11:00 PM

Grand Valley Campground 🗒 🚄 🌭 🐻 🗲

W5855 County Rd Bh, Dalton, 53926 Phone: 920-394-3643 | Website: www.grandvalleycampground.com

Email: info@grandvalleycampground.com

Season: 4/1 - 11/30 | Owner/Manager: The Stefan Family

Driving Directions: 2 1/2 miles W of Kingston on Cty B, or 5 miles S of Montello on Hwy 22, then 7 1/2 miles E on Cty B

2025 Rate Range: \$60.00-\$65.00 | Fun Family Campground | WACO Satisfaction Guarantee

Sites and Services: 221 Total Sites, 152 Seasonal Sites, 69 Overnight Sites, Dump station, Free showers, LP gas, Groceries, Laundry, Snack bar, WIFI/Hot Spots, Wood for sale, ATM, Credit cards accepted

Additional Recreation: Pond, Playground, Pavillion/rec hall, Game room, Wagon rides, Themed weekends, Heated Swimming Pool, Mini Golf, Horseshoes, Volleyball, Basketball, Shuffleboard, Gaga Ball, Rec field, Dog park To Rent: Rentals w/bathroom, Rentals w/kitchenette, Pedal carts, 221 total sites,69

overnight sites, 152 seasonal sites.

Nearby: Grand River Marsh Wildlife Refuge, Princeton flea market, Green Lake, **Amish Community**

Restrictions: Quiet Time: 10:30 PM to 8:00 AM, No Fireworks... Secondary Full Listing Town in Kingston See Ad Page 42.



Full refund to any camper requesting a refund on campsite fees and leaving within one hour of check-in. Guarantee applies to campsite fees only and is not valid on holidays or holiday weekends.



















Hancock

Stevens Point

Amenities

- ✓ Water and Electric Sites
- ✓ Full Hook up Sites
- ✓ Rental Cabins
- ✓ Swimming
- ✓ Themed Weekends

Big Rig Friendly

Bar and Restaurant On Site

Aquaparks and Pools at Each Location

More Information

www.cdhospitalitywisconsin.com

MANAWA

Bear Lake Campground & Resort 🟯 🤛 📠 🍆



N4715 Hwy 22-110, Manawa, 54949

Phone: 920-596-3308 | Website: www.bearlakecampground.com

Email: kampkbearlake@gmail.com | Owner/Manager: Bob & Sarah Kahlscheuer

Driving Directions: 10 miles E of Waupaca on Hwy 22-110

2025 Rate Range: \$50.00 - \$63.00 | Lakeside, **85% shaded | WACO Satisfaction**

Guarantee

Sites and Services: 200 Total Sites, 56 Full Hookups, 106 Seasonal Sites, 94 Overnight Sites, Dump station, Pay showers, Offsite storage, Groceries, Laundry, Restaurant/bar, Snack bar, WIFI/Hot Spots, Wood for sale, ATM, Credit cards accepted Additional Recreation: Ball diamond, Game room, Themed weekends

To Rent: Rentals w/bathroom, Rentals w/kitchenette, Non-motorized watercraft,

Paddle Boats

Nearby: Tubing-canoeing, fine dining

Restrictions: Reservations Required, Quiet Time: 11:00 PM

Cedar Springs Golf Course & Campground

E7005 Cedar Springs Rd, Manawa, 54949

Phone: (920) 596-2905 | Website: cedarspringsgolfandcamp.com

Email: cedarspringsgc@hotmail.com

Season: 04/01-11/01 | Owner/Manager: Greg Schuelke/Tim Schuelke

Driving Directions: 2 miles east of Manawa on highway O 2025 Rate Range: \$50 + | Laid-back, scenic, large sites

Sites and Services: 30 Total Sites, 20 Full Hookups, 10 Water/Elec Hookups, 20 Seasonal Sites, 10 Overnight Sites, Dump station, Restaurant/bar, Wood for sale,

ATM, Credit cards accepted

Additional Recreation: Pond, Snowmobile trails, 9 hole golf course Nearby: Waupaca (chain), Wolf River Trips, Downtown Shopping Restrictions: Quiet Time: 11:00 PM

Kinney Lake Campground 🗒 🟯 🌭 📖 🕅 🗲



N11301 Kinney Lake Road, Marion, 54950

Phone: (715) 295-0168 | Website: http://www.kinneylakecampground.com Season: May 1-December | Owner/Manager: Ryan Davis, Troy Clendenning/Sarah

Krause | 2025 Rate Range: \$60-\$120 per night

Full-service campground | WACO Satisfaction Guarantee

Limited Accessibility for people with disabilities. Please call for specifics.

Sites and Services: 602 Total Sites, 40 Full Hookups, 558 Water/Elec Hookups, 20 Pull Throughs, 350 Seasonal Sites, 258 Overnight Sites, Dump station, Pay showers, LP gas, Groceries, Laundry, Restaurant/bar, Snack bar, WIFI/Hot Spots, Wood for sale, ATM, Credit cards accepted

Recreation: Pond, Wagon Rides, Outdoor movies, Bait, Boat launch, Snowmobile, Themed weekends, Aquapark with inflatables, Free Kayaks, Boats, Bikes, Canoes,

To Rent: Sleeping cabins, Rentals w/bathroom, Rentals w/kitchenette, Non-motorized watercraft, Pedal carts, and Golf carts

Nearby: Shawano, Waupaca, Stevens Point, Wausau

Restrictions: Reservations Required, Quiet Time: 11:00 PM - 8:00 AM See Ad Page 44.

NESHKORO



W2179 Duck Creek Ave, Neshkoro, 54960

Phone: (920)293-4924 | Email: kbart6956@centurytel.net

Season: S | Owner/Manager: Kevin

Sites and Services: 85 Total Sites, 50 Full Hookups, 85 Water/Elec Hookups, 65 Seasonal Sites, 20 Overnight Sites, Dump station, Free showers, LP gas, Laundry, WIFI/ Hot Spots, Wood for sale

Additional Recreation: Pond, Pavillion/rec hall, Game room, ATV trails, Snowmobile trails. Corn

Restrictions: Reservations Required, Quiet Time: 11:00 PM

NEW LONDON

Hucklberry Acres Campground 🟯 🤡 🛅 🥻



E9005 Hucklberry Lane, New London, 54961

Phone: (920) 395-1500 | Website: www.camphuck.com | Email: info@camphuck. com | **Season:** April – October | **Owner/Manager:** Brad & Tricia Hanson Driving Directions: From Appleton-Follow US-10 W to exit 273 (US-45 N), turn left onto County Rd W to right onto Hucklberry Lane in New London WI., From Waupaca- Follow US-10 E to exit 267 (Fremont) for WI-96, follow WI 96 E to left onto County Rd W to right onto Hucklberry Lane in New London, WI.

Shaded, open & lakefront sites | WACO Satisfaction Guarantee

Sites and Services: 206 Total Sites, 176 Full Hookups, 30 Water/Elec Hookups, 130 Seasonal Sites, 76 Overnight Sites, Dump station, Free showers, Groceries, Restaurant/bar, Snack bar, WIFI/Hot Spots, Wood for sale, ATM, Credit cards accepted Additional Recreation: Pond, Pavillion/rec hall, Game room, Wagon rides, Jumping pillow, Outdoor movies, ATV trails, Snowmobile trails, Themed weekends, Frisbee Golf, Funnel Ball, Tetherball, Volleyball

To Rent: Sleeping cabins, Rentals w/bathroom, Rentals w/kitchenette, Non-motorized watercraft, Golf carts

Nearby: EAA Aviation Museum, Timber Rattlers Baseball, Lambeau Field Restrictions: Reservations Required, Quiet Time: 10:00 PM - 8:00 AM, Weekends require 2 night stay/ Holidays 3 night stay

East Wisconsin Waters • 2025

Wolf River Trips and Campground 🛎 🌭 🐧 🗲

E8041 Cty Rd X, New London, 54961 | Phone: (920) 982-2458

Website: www.wolfrivertrips.com | Season: 4/15 - 10/15

Owner/Manager: Wes Johnson

Driving Directions: From New London take Cty X to Hwy 54W, turn S at Pine Tree

Supper Club | 2025 Rate Range: \$38.00 - \$44.00

Mostly wooded, many activities, WACO Satisfaction Guarantee

Sites and Services: 232 Total Sites, 40 Pull Throughs, 48 Seasonal Sites, Dump station, Pay showers, Laundry, Restaurant/bar, Snack bar, Wood for sale, ATM, Credit cards accepted

Additional Recreation: Pond, Pavillion/rec hall, Game room, Boat launch, Tubing, Canoeing, Float trips, Kayaks | To Rent: Tubes Canoes, kayaks See Ad Page 50.

OSHKOSH

Hickory Oaks 🏯 🐧 🗲

3485 Vinland Rd, Oshkosh, 54901

Phone: 920-235-8076 | Website: www.hickoryoakscampground.com

Email: hickoryoaks@gmail.com

Season: 5/1 - 11/1 | Owner/Manager: Bob Gallinger

Driving Directions: Exit 120 Algoma south to roundabout and left on Fernau, 1

mile to Vinland St, left 1/4 mile

2025 Rate Range: \$26 - \$35 | Shaded and Open Sites | WACO Satisfaction Guarantee

Limited Accessibility for people with disabilities. Please call for specifics.

Sites and Services: 77 Total Sites, 30 Water/Elec Hookups, 2 Elec Only Hookups, 3 Pull Throughs, 4 Seasonal Sites, 73 Overnight Sites, Dump station, Free showers, Offsite storage, LP gas, Laundry, Public phone, WIFI/Hot Spots, Wood for sale, Credit cards accepted

Additional Recreation: Pond, Pavillion/rec hall

To Rent: Sleeping cabins, Rentals w/bathroom, Rentals w/kitchenette, Non-motorized watercraft. Tubes

Nearby: EAA museum, Life Fest, state bike trail

Restrictions: Quiet Time: 10:30 PM - 7 AM, No Fireworks

GPS Coordinates: N44°03′43.8″ W88°33′27.1″

Kalbus Country Harbor, Inc. 🟯 🧲

5309 Lake Rd, Oshkosh, 54902

Phone: 920-426-0062 | Website: www.kalbuscountryharbor.com

Email: Kalbuscamping@gmail.com

Season: 5/1 - 10/31 | Owner/Manager: Team SNW, LLC

Driving Directions: From: 41 - exit #113 East to end of road (south) 1.6 miles to sign

- follow signs, just off Hwy 45 2025 Rate Range: See Web Site

Lakeside, semi-wooded, grassy, gravel-sites | WACO Satisfaction Guarantee Sites and Services: 83 Total Sites, 10 Elec Only Hookups, 15 Pull Throughs, 18 Seasonal Sites, Dump station, Pay showers, Offsite storage, Laundry, WIFI/Hot Spots, Credit cards accepted

Additional Recreation: Fish cleaning house, Boating, Boat Launching/Mooring with more to come.

To Rent: Crusader 5th-wheel, boats (14" Lund w/motor & gear)

Nearby: EAA Air Museum, Lifefest, TJ's Harbor Restaurant, Ardy & Eds Drive-In

Restrictions: Quiet Time: 11:00 PM

Sleepy Hollow Farm Campground 🕌 🌭 ሽ 🧲

1679 W. Waukau Ave, Oshkosh, 54902

Phone: (920) 509-0032 | Website: www.sleepyhollowfarm.com Email: info@sleepyhollowfarm.com | Season: 04/15 - 10/15

Owner/Manager: Jeff Bartels

Driving Directions: Exit off Hwy 41 on Hwy 44, East Frontage Rd south to W. Waukau Ave

2025 Rate Range: \$40.00 - \$105.00

Sites and Services: 199 Total Sites, 80 Full Hookups, 130 Water/Elec Hookups, 26 Pull Throughs, 50 Seasonal Sites, Dump station, Pay showers, Offsite storage, Laundry, Restaurant/bar, WIFI/Hot Spots, Wood for sale, ATM, Credit cards accepted Additional Recreation: Pond, Pavillion/rec hall, Themed weekends, Wildlife Pond, Swimming Pond (NEW IN 2021)

To Rent: Sleeping cabins, Rentals w/bathroom, Rentals w/kitchenette, Farmhouse (4 bedroom, 1 bath)

Nearby: EAA Museum, Outlet Malls, Lake Winnebago

Restrictions: Quiet Time: 10pm - 7am except for special events

Looking for the ideal location to FISH, CANOE or KAYAK?

These WACO Campgrounds provide some of the finest Wisconsin has to offer!

CHAMPIONS RIVERSIDE RESORT www.championsriversideresort.com LAKE ARROWHEAD CAMPGROUND www.lakearrowheadcampground.com ROCK LAKE LODGE & CAMPGROUND www.rocklakecampground.com WILDERNESS CAMPGROUND www.wildernesscampground.com

Make your plans to visit one of us soon!

The R Campground

1183 Old Knapp R, Oshkosh, 54902

Phone: (920) 235-8909 | Website: www.circle-r-camp.com Season: 5/1 - 10/15 | Owner/Manager: Dale Eckstein

Driving Directions: Off of Hwy 41, Exit 113 Go East 1 mile on "N", turn South 1 1/4

mile on Old Knapp Rd | 2025 Rate Range: \$35.00 - \$55.00

Limited Accessibility for people with disabilities. Please call for specifics.

Sites and Services: 125 Total Sites, 40 Full Hookups, 85 Water/Elec Hookups, 30 Elec Only Hookups, 22 Pull Throughs, 40 Seasonal Sites, 85 Overnight Sites, Dump station, Free showers, Offsite storage, LP gas, Laundry, Restaurant/bar, Snack bar, WIFI/ Hot Spots, Wood for sale, ATM, Credit cards accepted

Additional Recreation: Pavillion/rec hall, Game room, ATV trails nearby, Special

Events Welcome | Nearby: E.A.A. - Nekimi Mini Mud Run

Restrictions: Quiet Time: 11:00 PM

PLYMOUTH

Plymouth Rock Camping Resort 🗒 🤡 🚾

N7271 Lando St, Plymouth, 53073

Phone: 920-892-4252 | Website: www.plymouthrock-resort.com

Email: plymouthrock@equitylifestyle.com

Season: 4/15 - 10/15 | Owner/Manager: Natasha Blankenship (Park Manager) Driving Directions: From Milwaukee I-43 N to Hwy 57 (exit 97) to Plymouth, exit 23 W to Hwy 67, N 3 miles | Wooded, clean, organized activities

Sites and Services: 670 Total Sites, 27 Full Hookups, 166 Water/Elec Hookups, 1 Water Only Hookups, 42 Pull Throughs, 434 Seasonal Sites, 236 Overnight Sites, Dump station, Free showers, Groceries, Laundry, Cable/tv/hookup, Snack bar, WIFI/

Hot Spots, Wood for sale, Credit cards accepted Additional Recreation: Ball diamond, Game room, Wagon rides, Outdoor movies, Bait, Themed weekends, Dance hall, Live entertainment- Holiday weekends

To Rent: Sleeping cabins, Rentals w/bathroom, Rentals w/kitchenette, Rentals ADA compliant, Housekeeping rentals, Non-motorized watercraft, Golf carts

Nearby: Kettle Moraine Trail, Elkhart Lake, and Road America

Restrictions: Quiet Time: 11:00 PM - 8:00 AM

REEDSVILLE

Camp 10 Campground 基 🤡 🗓 🐧

18279 Us Hwy 10, Reedsville, 54230

Phone: (920) 754-4142 | Website: camp10campgroundllc.com

Email: camp10campground@gmail.com

Season: 4/19 - 10/11 | Owner/Manager: Dan & Kristie Kalies

Driving Directions: 10 miles W of I-43 on Hwy 10 or 1.3 miles E of W on Hwy 10

2025 Rate Range: \$48.00 | Open and Grassy and Many Activities Sites and Services: 89 Total Sites, 39 Water/Elec Hookups, 50 Seasonal Sites, 39 Overnight Sites, Dump station, Pay showers, LP gas, Groceries, Laundry, WIFI/Hot

Spots, Wood for sale, ATM, Credit cards accepted Additional Recreation: Pond, Pavillion/rec hall, Game room, Amusement rides,

Themed weekends, Restricted Golf, mini golf, Dog Park, Walking Trail

To Rent: Rentals w/bathroom, Rentals w/kitchenette, Golf carts, Giant Ladder Ball

Nearby: Fishing, Casino, Ferry, Lambeau Field, and Race tracks Restrictions: Reservations Required, Quiet Time: 11:00 PM - 8:00 AM

SHAWANO

Pine Grove Campground, LLC 🖺 基 🌭 ங 🗲

N5999 Campground Rd, Shawano, 54166

Phone: 715-787-4555 | Fax: 715.787.4320 | Website: pgccamper.com

Email: pinegrovewis@frontiernet.net | Season: /12 - 10/31

Owner/Manager: Russ Zirbel & Zach Zirbel | Driving Directions: 13 miles West of

Shawano, 1/2 mile North of Hwy 29 | 2025 Rate Range: \$59 +

Family Oriented, Clean, Safe | WACO Satisfaction Guarantee

Sites and Services: 278 Total Sites, 24 Full Hookups, 91 Water/Elec Hookups, 146 Seasonal Sites, 115 Overnight Sites, Dump station, Free showers, Offsite storage, LP gas, Groceries, Laundry, Public phone, Restaurant/bar, WIFI/Hot Spots, Wood for sale, ATM, Credit cards accepted

Additional Recreation: Pond, Pavillion/rec hall, Game room, Wagon rides, Outdoor movies, Skate park, Bait, Themed weekends, Petting zoo, Tiki Hut, basketball, splash pad To Rent: Sleeping cabins, Rentals w/bathroom, Rentals w/kitchenette, Housekeeping rentals, Non-motorized watercraft, Golf carts, Mini golf, gaga pit

Nearby: 3 Large Casinos, Shawano Lake for great boating and fishing, Golfing Restrictions: Reservations Required, Quiet Time: 11:00 PM, 2 night minimum on weekends | GPS Coordinates: Long:44°8065 Lat:88°8695

STURGEON BAY

Beach Harbor Resort and Campground 🏯 🚺



3662 N Duluth Avenue, Sturgeon Bay, 54230

Phone: (920) 559-2628 | Website: waterfrontdoorcounty.com

Email: stay@beachharborresort.com | Owner/Manager: Jon & Patti Hanson

2025 Rate Range: \$49.00 - \$179.00

Sites and Services: 12 Total Sites, 12 Overnight Sites, Restaurant/bar, WIFI/Hot Spots, Wood for sale, ATM

Additional Recreation: Boat launch, Fish cleaning house

To Rent: Sleeping cabins, Motorized watercraft

Nearby: Waterfront Mary's Bar and Grill, Door County Boat Rental, Potowatomi

State Park

Geitner Homestead Equine Campground 😓 🕮 🐧

5883 Oak Rd, Sturgeon Bay, 54235

Phone: (920) 493-7669 | Website: geitnerhomestead.com

Email: geitnerhomestead@gmail.com

Season: May 1 - Nov 1

Owner/Manager: Dave & Penny Geitner

Driving Directions: Take HWY 42 North of Sturgeon Bay, Turn east on County I in

Carlsville, Turn north on Oak Road | Traditional, Equine, Events, WiFi

Sites and Services: 29 Total Sites, 29 Water/Elec Hookups, 18 Pull Throughs, 8 Seasonal Sites, 21 Overnight Sites, Dump station, Free showers, WIFI/Hot Spots, Wood for sale, Credit cards accepted

Additional Recreation: Themed weekends

Nearby: Sturgeon Bay, Egg Harbor, Wineries Restrictions: Quiet Time: 10:00 PM - 8:00 AM

Harbour Village Resort 🗒 🏯 🌭 🕮 🦍 🧲 5840 Hwy 42 North, Sturgeon Bay, 54235

Phone: 920-743-0274 | Website: www.harbourvillageresort.net

Email: camp@harbourvillageresort.net

Season: May - October

Owner/Manager: Brittany Pennington (GM)

Driving Directions: On 42, right after you enter Carlsville

2025 Rate Range: \$3400-\$3800

Beautiful Door County Resort | WACO Satisfaction Guarantee

Sites and Services: 200 Total Sites, 130 Water/Elec Hookups, 10 Pull Throughs, 120 Seasonal Sites, 100 Overnight Sites, Dump station, Free showers, Offsite storage, LP gas, Groceries, Laundry, Public phone, Snack bar, WIFI/Hot Spots, Wood for sale, ATM, Credit cards accepted

Additional Recreation: Pond, Ball diamond, Pavillion/rec hall, Game room, Wagon rides, Jumping pillow, Outdoor movies, Themed weekends, Mini golf, disc golf, ten-

nis, shuffleboard To Rent: Sleeping cabins, Rentals w/bathroom, Rentals w/kitchenette, Rentals ADA

compliant, Pedal carts, Golf carts

Nearby: Door County Winery, Door County Shops, Water Sports Restrictions: Quiet Time: 11:00 PM - 8:00 AM

Tranquil Timbers Camping Resort 🗒 🍆 🐻 🕺

3668 Grondin Rd, Sturgeon Bay, 54235

Phone: 920-743-7115 | Website: www.tranquiltimbers.com

Email: tranquiltimbers@equitylifestyle.com

Season: 5/1 - 10/31

Owner/Manager: Paula Alderson

Driving Directions: From Green Bay, 35 miles North on Hwy 57, 3 miles past 42/57 Jct, turn left on County Rd PD, go 2 miles, turn right on C to Grondin Road, turn left

2025 Rate Range: dynamic pricing - book to confirm rates
Limited wooded, many activities | WACO Satisfaction Guarantee

Limited Accessibility for people with disabilities. Please call for specifics.

Sites and Services: 276 Total Sites, 12 Full Hookups, 265 Water/Elec Hookups, 4 Pull Throughs, 195 Seasonal Sites, 70 Overnight Sites, Dump station, Free showers, Laundry, Wood for sale, Credit cards accepted

Additional Recreation: Pavillion/rec hall, Game room, Wagon rides, Themed weekends, Wading pool

To Rent: Sleeping cabins, Rentals w/bathroom, Rentals w/kitchenette, Pedal carts

Nearby: Great fishing, Potawatomi State Park, Door County

Restrictions: Quiet Time: 11 PM to 8 AM, Call about pet friendly rentals GPS Coordinates: 44°847898 N - 87°404561 W

Yogi Bear's Jellystone Park Camp-Resort Door County



3677 May Rd, Sturgeon Bay, 54235

Phone: 920-743-9001 Website: www.doorcountyjellystone.com

Email: camp@doorcountyjellystone.com

Season: 05/16 - 09/01

Owner/Manager: Jim & Jill Kavicky

Driving Directions: From North Hwy 57-42, left on MM, left Cty C, right on Cty SB to May Rd -Follow Signs

2025 Rate Range: \$56.00 - \$260.00

First Jellystone Park | WACO Satisfaction Guarantee

Limited Accessibility for people with disabilities. Please call for specifics.

Sites and Services: 275 Total Sites, 18 Full Hookups, 252 Water/Elec Hookups, 9 Pull Throughs, 100 Seasonal Sites, 175 Overnight Sites, Dump station, Free showers, Offsite storage, LP gas, Groceries, Laundry, Public phone, Snack bar, WIFI/Hot Spots, Worship service, Wood for sale, ATM, Credit cards accepted

Additional Recreation: Ball diamond, Pavillion/rec hall, Game room, Jumping pillow, Outdoor movies, Amusement rides, Themed weekends, Barrel Train Ride and DJ

To Rent: Rentals w/bathroom, Rentals w/kitchenette, Rentals ADA compliant, Pedal

Nearby: Sand beaches, boating & fishing, fish boils Restrictions: Quiet Time: 10:00 PM - 7:00 AM, Pets on Leash

GPS Coordinates: Lat:44.8480 Long:87.5000



Reservations 920-439-1495 | LakeviewRVParkandCabins.com



Pub/Restaurant | Mini Golf | Frisbee | Arcade In-Ground Heated Pool | Seasonal Sites | Cabins Spacious Group Sites | New Drive Thru Sites in 2024 Download our Free APP for 2024 Activities





N4475 Ledge Road Chilton, WI 53014

Oasis Bar and Grill open Wed. thru Sat.



To learn more about how First Mid can help you grow and sustain your campground business, contact:

Phil Whitehead CEXPTM 608.313.1357

Welcome to First Mid!

We specialize in consultation and advice-driven relationships that fit the unique needs of the campground industry.

- Customized financing terms with alternative payments plans
- Quick approval process
- Merchant services with many options to accept credit and debit cards
- Business transition and succession plans to help protect what you've worked hard to build
- Fraud prevention and more

When you work with First Mid, you'll find a true advocate and dynamic financial partner that will help create an individual business plan for your campground or RV Park. Give Phil a call today!



2525 Milton Avenue Janesville, WI firstmid.com/commercial-lending/

TILLEDA

Tilleda Falls Campground 基 🤡 🖼 🧲

W13165 County Rd D, Tilleda, 54978 | Phone: 715-787-4143 Website: www.tilledafalls.com | Email: camp@tilledafalls.com Season: 05/01-10/15 | Owner/Manager: Paul & Rachel Janda

Driving Directions: 15 miles W of Shawano on Hwy 29, then 1 mile North on Cty Rd D, mile marker 209

2025 Rate Range: \$42 - \$70.00 | Riverside, semi-wooded.

Limited Accessibility for people with disabilities. Please call for specifics.

Sites and Services: 46 Total Sites, 46 Water/Elec Hookups, 21 Seasonal Sites, 25 Overnight Sites, Dump station, Pay showers, Groceries, Restaurant/bar, Snack bar, Wood for sale, ATM, Credit cards accepted

Additional Recreation: Pond, Wagon rides, Bait, Themed weekends, Crawfish Races To Rent: Sleeping cabins, Rentals w/bathroom, Rentals w/kitchenette, Non-motorized watercraft, Pedal carts, Glamping Tent w/ Bathroom, Fishing Poles, Rental House | Nearby: Whitewater rafting, State bike trail, Casino

Restrictions: Reservations Required, Quiet Time: 11:00 PM-8:00 AM

WASHINGTON ISLAND

Washington Island Campground 🟯 🤡

745 Eastside Rd, Washington Island, 54246

Phone: 920-847-2622 | Website: www.washingtonislandcampground.com

Email: info@washingtonislandcampground.com

Season: May - Oct | Owner/Manager: Mike Stults & Kayla Stults

Driving Directions: 5 miles from ferry dock, once off the ferry take Lobdells Pt Rd

2025 Rate Range: \$26.00 - \$40.00

All sites in woods | WACO Satisfaction Guarantee

Sites and Services: 106 Total Sites, 40 Water/Elec Hookups, 1 Pull Throughs, 15 Seasonal Sites, Dump station, Free showers, Laundry, Wood for sale, ATM, Credit cards accepted

Additional Recreation: Pond, Game room, Fish cleaning house, Mini-Golf, Swim-

ming Pond w/Sand Beach & Inflatable Toys

To Rent: Sleeping cabins, Rentals w/bathroom, Rentals w/kitchenette

Nearby: Beaches, restaurants, Island location Restrictions: Quiet Time: 10:30 PM - 8:00 AM

WAUPACA

Deerhaven Campground 🛃 👺 🗓



N3185 Butts Dr., Waupaca, 54981

Phone: 715-256-1412 | Website: www.deerhavencampground.com

Email: info@deerhavencampground.com

Season: 4/1 - 10/31 | Owner/Manager: Mike & Karen Lewis

Driving Directions: 1.9 mile West on 54 from Hwy 10 interchange, turn right on

Butts Dr, 1/4 mile to park. | 2025 Rate Range: \$40 - \$70 Small quiet campground | WACO Satisfaction Guarantee

Sites and Services: 83 Total Sites, 83 Full Hookups, 10 Pull Throughs, 55 Seasonal Sites, 28 Overnight Sites, Free showers, Groceries, Snack bar, WIFI/Hot Spots, Wood for sale, ATM, Credit cards accepted

Additional Recreation: Pond | To Rent: Golf carts | Nearby: Boat landing, shopping, golfing | Restrictions: Reservations Required Quiet Time: 11:00 PM 5MPH Speed Limit Enforced

Royal Oaks Legendary Lodging 🗓 🕺



N4440 Oakland Dr., Waupaca, 54981 | Phone: (920) 750-0694

Email: rroyaloakll@gmail.com | Season: Summer

Owner/Manager: Tim & Carla | 2025 Rate Range: \$20 - \$1400

WACO Satisfaction Guarantee

Limited Accessibility for people with disabilities. Please call for specifics.

Sites and Services: 22 Total Sites, 14 Full Hookups, 8 Elec Only Hookups, 5 Pull Throughs, 14 Seasonal Sites, 22 Overnight Sites, Free showers, Snack bar, Wood for sale, Credit cards accepted

Additional Recreation: Pond, Pavillion/rec hall, Game room, 3 hole golf course & 3 hole frisby disc | To Rent: Rentals w/bathroom, Rentals w/kitchenette, Housekeeping rentals, Non-motorized watercraft

Restrictions: Quiet Time: 10:00PM - 7:00AM GPS Coordinates: LAT 44.4005xLong-89.1355 Rustic Woods Campground 🗒 🤡 🐻

E2585 Southwood Dr., Waupaca, 54981

Phone: (715) 942-2863 | Website: http://www.rusticwoodscampground.com/

Email: rusticwoodscampgroundwi@gmail.com

Season: April 15 - October 15 | Owner/Manager: Todd Fenske/Sue Breitrick **Driving Directions:** Take hwy 10 Towards Waupaca WI. Take exit 254 and turn left onto County Rd A, Turn right onto County Hwy EE, Turn left onto County Rd E, Turn left onto Southwood Dr and take the first right.

2025 Rate Range: \$45 Nightly Campsite, \$60 Cabin, \$2400.00 Seasonal

Restaurant, Seasonal Camping, Bar

Sites and Services: 168 Total Sites, 157 Seasonal Sites, 11 Overnight Sites, Dump station, Laundry, Restaurant/bar, Wood for sale, ATM, Credit cards accepted Additional Recreation: Game room, Outdoor movies, Snowmobile trails, Themed weekends

To Rent: Sleeping cabins Nearby: Chain O'Lakes

Restrictions: Reservations Required, Quiet Time: 11:00 PM - 7:00 AM

GPS Coordinates: Lat. 44.276, Long. 89.099

East Wisconsin Waters • 2025

Waupaca S'more Fun Campground

E2411 Holmes Rd., Waupaca, 54981

Phone: (715) 258-8010 | Website: www.waupacasmorefuncampground.com

Email: waupacacamp@gmail.com

Season: 5/1 - 10/7 | Owner/Manager: Craig & Tammy Meyer

Driving Directions: From Hwy 10 go South on Hwy 22, 1/4 mile to Western Ave, then right on Western 1/4 mile to Holmes Rd

2025 Rate Range: \$35 - \$99 | Rolling hills, partly wooded | WACO Satisfaction

Limited Accessibility for people with disabilities. Please call for specifics.

Sites and Services: 115 Total Sites, 12 Full Hookups, 63 Water/Elec Hookups, 3 Pull Throughs, 40 Seasonal Sites, 75 Overnight Sites, Dump station, Free showers, LP gas, Groceries, Laundry, WIFI/Hot Spots, Wood for sale, Credit cards accepted

Additional Recreation: Game room, Bike trails nearby

To Rent: Sleeping cabins, Yurt

Nearby: Chain-O-Lakes, canoeing, tubing Restrictions: Quiet Time: 11:00 PM - 7:00 AM

GPS Coordinates: lat44.343 long 89.104 See Ad This Page.

WAUTOMA

Oasis Campground & Waterpark

N4398 Elizabeth Lane, Hancock 54943

Lake of the Woods 🖺 🟯

N9070 14th. Ave., Wautoma, 54982 | **Phone:** 920-787-3601 | **Website:** Rvonthego.com

Season: April 15th-October 15th | Owner/Manager: Kim Floeter

Driving Directions: From Wautoma take Hwy 22 South 8 miles, 1 mile West on Cty JJ, 1 mile South on 14th Ave

2025 Rate Range: \$55.00 and up

Wooded campsites | WACO Satisfaction Guarantee

Limited Accessibility for people with disabilities. Please call for specifics.

Sites and Services: 283 Total Sites, 6 Full Hookups, 277 Water/Elec Hookups, 11 Pull Throughs, 183 Seasonal Sites, 100 Overnight Sites, Dump station, Free showers, LP gas, Groceries, Laundry, Restaurant/bar, Snack bar, WIFI/Hot Spots, Wood for sale, ATM, Credit cards accepted

Additional Recreation: Pond, Ball diamond, Pavillion/rec hall, Game room, Outdoor movies, Bait, Themed weekends, Live entertainment, Tennis, Shuffleboard, Basketball, Horseshoes, Volleyball, ATV Trails Nearby

To Rent: Sleeping cabins, Rentals w/bathroom, Rentals w/kitchenette, Housekeeping rentals, Golf carts, Canoes, Paddleboats

Nearby: Golf courses, horseback riding, bowling Restrictions: Quiet Time: 11:00 pm-8:00am



WEYAUWEGA

Guth's Resort

E7294 Guth Road, Weyauwega, 54983

Phone: (920) 594-2090 | Website: Guthscampground.com | Email: guths@century-

Season: March-October | Owner/Manager: Rick Seater

Driving Directions: Refer to website

On the Wolf River

Sites and Services: 60 Total Sites, 60 Water/Elec Hookups, 4 Overnight Sites, Dump station, Pay showers, Restaurant/bar, WIFI/Hot Spots, Wood for sale, ATM, Credit cards accepted

Recreation: Bait, Boat launch, ATV, trails, Snowmobile trails, Wolf River

To Rent: Sleeping cabins, Housekeeping rentals, Motorized watercraft, Non-motorized watercraft, Golf carts

Restrictions: Reservations Required, Quiet Time: 11:00 PM

WILD ROSE

Evergreen Campsites 🗒 خ 📴 🥻 📹

W5449 Archer Lane, Wild Rose, 54984 Phone: 920-622-3498 | Fax: 920-622-3598 Website: www.evergreencampsites.com Email: evergreen camp sites @gmail.com

Season: Year Round | Owner/Manager: Jim & Dawn Button - Hannah Driving Directions: From Wild Rose 5 miles East on "A", South on 24th to Archer Lane | 2025 Rate Range: \$40 - \$80 | Family Experience Destination | WACO

Satisfaction Guarantee

Limited Accessibility for people with disabilities. Please call for specifics.

Sites and Services: 324 Total Sites, 283 Full Hookups, 41 Water/Elec Hookups, 50 Pull Throughs, 142 Seasonal Sites, 161 Overnight Sites, Dump station, Pay showers, Offsite storage, LP gas, Groceries, Laundry, Restaurant/bar, Snack bar, WIFI/Hot Spots, Wood for sale, ATM, Credit cards accepted

Additional Recreation: Pond, Pavillion/rec hall, Game room, Wagon rides, Jumping pillow, Bait, Boat launch, Snowmobile trails, Themed weekends, Heated pools, Splash Park, Waterslide, Swim up pool, Train Rides

To Rent: Sleeping cabins, Rentals w/bathroom, Rentals w/kitchenette, Rentals ADA compliant, Housekeeping rentals, Motorized watercraft, Non-motorized watercraft, Pedal carts, Golf carts, Waterfront cottages, RV pop-up, bikes

Nearby: Chain O' Lakes, golfing

Restrictions: Quiet Time: 11:00 PM - 8:00 AM, Fee for golf carts brought in

GPS Coordinates: Lat:N44°10.3722 Long: WO89°10.2313

See Ad Page 3.

Oakwood Campground 🗒 🤛 🐻 🐧 🗲

N5428 24th Avenue, Wild Rose, 54984 | Phone: 920-622-4361

Website: www.oakwoodcampsites.com | Email: info@oakwoodcampsites.com Season: Year Round | Owner/Manager: Kent Knaus - Michelle Dobraff (GM) **Driving Directions:** 40 miles W of the Fox River Valley, 5 miles E of Wild Rose 2025 Rate Range: \$33.00 - \$52.00 | Seasonal, Camping, Pool, Bar/Restaurant Sites and Services: 167 Total Sites, 147 Seasonal Sites, 20 Overnight Sites, Dump station, Pay showers, LP gas, Laundry, Restaurant/bar, Snack bar, Wood for sale, ATM, Credit cards accepted

Additional Recreation: Pond, Pavillion/rec hall, Game room, Jumping pillow, Snowmobile trails, Themed weekends, Band thru the season, Fireworks, Golf, trails Nearby: Lakes, Fishing & Snowmobile Trails

Restrictions: Quiet Time: 10:00 PM, Dogs must be on leash & Under owner control..

Rose's Enchanted Forest Campground, LLC 볼 🏷 🐻 ⋖ W5695 S County Road A, Wild Rose, 54984

Phone: (920)622-3500 | Email: rosesefc@hotmail.com

Owner/Manager: Richard & Kim Rose | Located on Wilson Lake.

Sites and Services: 78 Total Sites, 78 Full Hookups, 78 Seasonal Sites, Dump station, LP gas, Credit cards accepted

Additional Recreation: Pavillion/rec hall, Outdoor movies, Snowmobile trails, Themed weekends | Nearby: Wilson Lake permits motorized watercraft and fishing.

Wilson Lake Campground and Resort 🗒 🏯 🏷 <

W5950 Archer Ln, Wild Rose, 54984 | Phone: (920) 622-3335 | Website: www.wilsonlakecampground.com | **Season:** April – October | **Owner/Manager:** Jacob Zinecker Driving Directions: Going west toward Wild Rose on CTY Highway A, Turn Left on 22nd Ave, head south to Archer, turn left go down 1/4 mile on the left (north side of the road) | Campground, Resort, Seasonal, Beach

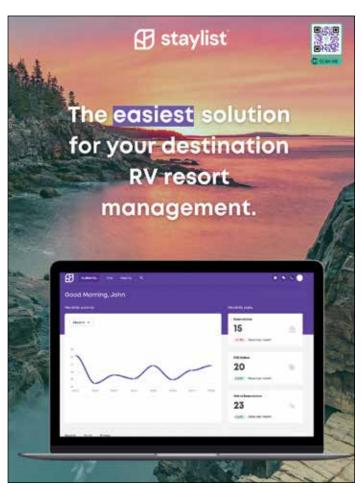
Sites and Services: 220 Total Sites, 198 Water/Elec Hookups, 2 Water Only Hookups, 6 Pull Throughs, 150 Seasonal Sites, 16 Overnight Sites, Dump station, Free showers, Public phone, Restaurant/bar, WIFI/Hot Spots, Wood for sale, ATM, Credit cards accepted | Additional Recreation: Pond, Game room, Summer 2022 Full Rec. Lake To Rent: Sleeping cabins, Rentals w/bathroom, Rentals w/kitchenette, Housekeeping rentals, Docks | Nearby: Wild Rose, Red Fox, Wilson Lake

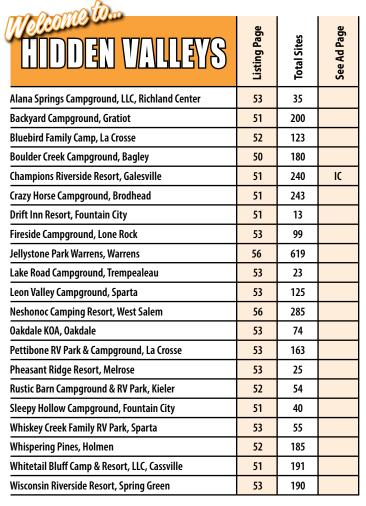
Restrictions: Quiet Time: 11:00 PM - 7:00 AM | GPS Coordinates: 44.172964,-89.1810653

WOLF RIVER

Rocky Rips Campground, LLC 🗒 🟯 📞 🗓 🦍 📹 N4327 State Hwy 55, White Lake 54491







BAGLEY

Boulder Creek Campground 🗒 👺 🕮



Website: www.bouldercreekcampground.com

Email: bouldercreekcampground11354@gmail.com

Season: April - Oct | Owner/Manager: Steve & Alicia Bodenschatz

Mgr:Roger&Maria Stovey | **Driving Directions**: 15 miles S of Prairie du Chien, and 1 mile N of Bagley on Cty X | **2025 Rate Range**: \$29.00 - \$61.00

Shaded sites - Many activities | WACO Satisfaction Guarantee Limited Accessibility for people with disabilities. Please call for specifics.

Sites and Services: 180 Total Sites, 70 Full Hookups, 100 Water/Elec Hookups, 7 Pull Throughs, 79 Seasonal Sites, 101 Overnight Sites, Dump station, Free showers, LP gas, Groceries, Laundry, Snack bar, WIFI/Hot Spots, Wood for sale, ATM, Credit cards accepted

Additional Recreation: Pavillion/rec hall, Wagon rides, Jumping pillow, ATV trails, Themed weekends, Activities Memorial Weekend to Labor Day Weekend, Volleyball, Basketball, Activity Center, Treehouse and Mini Golf.

To Rent: Sleeping cabins, Rentals w/bathroom, Rentals w/kitchenette, Golf carts Nearby: Villa Louis, Cabela's, Casino Oueen

Restrictions: Quiet Time: 10:30 PM - 8:00 AM, No Rottweiler, Pit Bulls or Dobermans **GPS Coordinates:** 42.917002-91.117213

BRODHEAD

Crazy Horse Campground 🗒 🟯 😓 🐻 🕅 🗲

N3201 Crazy Horse Lane, Brodhead, 53520 | Phone: (608) 897-2207 Website: www.crazyhorsewi.com | Email: info@crazyhorsewi.com

Season: 5/1 - 10/31 | Owner/Manager: Jim & Roxanne Hanly

Driving Directions: From Hwy 11 to Cty Road F to Crazy Horse Lane 2025 Rate Range: \$43.00 - \$330.00

Clean Riverside Family Camping | WACO Satisfaction Guarantee Limited Accessibility for people with disabilities. Please call for specifics.

Sites and Services: 243 Total Sites, 180 Full Hookups, 63 Water/Elec Hookups, 26 Pull Throughs, 90 Seasonal Sites, 153 Overnight Sites, Dump station, Free showers, LP gas, Groceries, Laundry, Snack bar, WIFI/Hot Spots, Wood for sale, Credit cards accepted

Additional Recreation: Pond, Jumping pillow, Themed weekends, Swimming Pond with beach, Tubing, Mini-Golf, Farm Zoo, Pickle ball, Jumping Pillow

To Rent: Sleeping cabins, Rentals w/bathroom, Rentals w/kitchenette, Housekeeping rentals, Non-motorized watercraft, Tubes, Golf carts

Nearby: Museum, cheese factory, bike trail



Playground

activities, Basketball court, GaGa Ball, Inflatables To Rent: Sleeping cabins, Rentals w/bathroom, Rentals w/kitchenette, Golf carts, **Nautical Cabins**

Nearby: Boat landings, Cassville Ferry, Grant River tubing, State Park Restrictions: Quiet Time: 11:00 PM - 7:00 AM, NO OUTSIDE FIREWOOD GPS Coordinates: 42.694433,-90.868479

CASSVILLE

Whitetail Bluff Campground & Resort, LLC 🗒 🚣 🗞 🐻 🐧







Trails

Fishing

8973 Irish Ridge Rd, Cassville, 53806 Phone: 608-725-5577 | Website: http://whitetailbluffcamp.net/

Email: info@whitetailbluffcamp.net

Season: April – October | Owner/Manager: Brad & Andrea Siegworth Driving Directions: From hwy 133, take County Rd N to Irish Ridge Rd. 2025 Rate Range: \$55.00 - \$210.00 | Family Friendly Campground

Sites and Services: 191 Total Sites, 48 Full Hookups, 23 Pull Throughs, 137 Seasonal Sites, 48 Overnight Sites, Dump station, Free showers, Offsite storage, LP gas, Laundry, Restaurant/bar, Snack bar, WIFI/Hot Spots, Wood for sale, ATM, Credit cards accepted

Recreation: Pond, Pavillion/rec hall, Wagon rides, Jumping pillow, Themed weekends, Basketball court, GaGa Ball, Inflatables

To Rent: Sleeping cabins, Rentals w/bathroom, Rentals w/kitchenette, Golf carts, **Nautical Cabins**

Nearby: Boat landings, Cassville Ferry, Grant River tubing, State Park

Restrictions: Quiet Time: 11:00 PM - 8:00 AM GPS Coordinates: 42.694433,-90.868479

FOUNTAIN CITY

Drift Inn Resort 💝 🕅 🍊

S2945 Indian Creek Rd., Fountain City, 54629 | Phone: (608) 687-9581 Website: www.driftinnwi.com | Owner/Manager: Dave Barnhart

Driving Directions: Hwy 35 North of Fountain City to Indian Creek Rd-Turn left

Bar, Cabins, Campsites & Pizza

Sites and Services: 13 Total Sites, 13 Full Hookups, 13 Water/Elec Hookups, 9 Seasonal Sites, 4 Overnight Sites, Cable/tv/hookup, Restaurant/bar, WIFI/Hot Spots, Wood for sale, ATM, Credit cards accepted

Additional Recreation: Pond, Fish cleaning house, ATV trails, Snowmobile trails To Rent: Sleeping cabins, Rentals w/bathroom, Rentals w/kitchenette, Non-motorized watercraft | Nearby: Fountain City, Merrick State Park & Thunder Speedway Restrictions: Quiet Time: 10:00 PM - Weekday; 12:00 AM - FRI & SAT

Sleepy Hollow Campground 🔀 🕅 🤻



W922 Lower Eagle Valley Rd, Fountain City, 54629 | Phone: (608) 687-8351 Website: http://www.campsleepy.com | Email: rod.b.13@hotmail.com Season: 4/15 - 10/15 | Owner/Manager: Rod & Karen Bagniewski

Driving Directions: Hwy 35 N of Fountain City to Waumandee Creek Rd to Lower Eagle Valley Rd.

Peaceful, Quiet & relaxing | WACO Satisfaction Guarantee

Sites and Services: 40 Total Sites, 27 Full Hookups, 8 Water/Elec Hookups, 13 Pull Throughs, 21 Seasonal Sites, 25 Overnight Sites, Dump station, Free showers, Public phone, WIFI/Hot Spots, Wood for sale, Credit cards accepted

Additional Recreation: Pavillion/rec hall, Clean, quiet

To Rent: Rentals ADA compliant, Bike

Nearby: Mississippi River, Multiple Wineries, Mississippi Thunder Speedway Restrictions: Reservations Required, Quiet Time: 9:00 PM to 9:00 AM

GALESVILLE

Runk house

Champions Riverside Resort 🗒 🟯 🤡 🐻 🧲





W16751 Pow Wow Lane, Galesville, 54630

Phone: (608) 582-2995 | Website: www.championsriversideresort.com Email: camp@championsriversideresort.com | Season: April – October

Owner/Manager: Rick & Lori Severson

Driving Directions: From I-90 W, take exit 4, turn right onto US-53N - 18 miles to Pow Wow Lane on your right, just after bridge crossing the Black River.

2025 Rate Range: \$64 to \$310 all inclusive

Activities, Events, Fundraisers, Themes | WACO Satisfaction Guarantee Limited Accessibility for people with disabilities. Please call for specifics.

Sites and Services: 240 Total Sites, 27 Full Hookups, 58 Water/Elec Hookups, 36 Pull Throughs, 208 Seasonal Sites, 85 Overnight Sites, Dump station, Free showers, LP gas, Groceries, Laundry, Restaurant/bar, Snack bar, WIFI/Hot Spots, Wood for sale, ATM, Credit cards accepted

Additional Recreation: Pond, Pavillion/rec hall, Game room, Wagon rides, Jumping pillow, Outdoor movies, Themed weekends, Zip Line, Inflatables, Lazer Tag, Celebrity Appearances, Craft Corral, Battle tanks, Foam Pitt, Barrel Rides and Mini Golf To Rent: Sleeping cabins, Rentals w/bathroom, Rentals w/kitchenette, Non-motorized watercraft, Pedal carts, Golf carts, Deluxe Cabins, Sleeping / Glamping Cabins,

Nearby: Craft Barn, Drugans Golf Course, Black River Restrictions: Quiet Time: 11:00 PM - 7:00 AM **GPS Coordinates:** 44° 0350.02 N, 91° 1706.36 W

Hidden Valleys • 2025

GRATIOT

Backyard Campground 🕮 基 🌭 🗓 🕅 🗲

1263 County Rd KK, Gratiot, 53541

Phone: (608) 574-9783 | Website: www.backyardcampground.com

Email: backyardcampground1@gmail.com

Season: Open all year Owner/Manager: Gerald & Nancy Heimann

28 Acres of fun - on UTV/Snowmobile Trail

Sites and Services: 200 Total Sites, 171 Full Hookups, 2 Pull Throughs, 160 Seasonal Sites, 11 Overnight Sites, Dump station, Free showers, Groceries, Snack bar, WIFI/Hot Spots, Wood for sale, Credit cards accepted

Additional Recreation: Pond, Pavillion/rec hall, Game room, Outdoor movies, Bait, Fish cleaning house, ATV trails, Snowmobile trails, Themed weekends, Friday Night

To Rent: Rentals w/bathroom, Rentals w/kitchenette, Rentals ADA compliant

Nearby: Fishing, shopping

Restrictions: Reservations Required, Quiet Time: 11:00PM - 12:00PM on Holidays

HOLMEN

Whispering Pines 🟯 🐱 🐯 N8905 US 53, Holmen, 54636-9283

Phone: (608) 526-4956 | Website: https://whisperingpinescampground.net/

Email: whisperingpinesholmen@gmail.com

Season: April 15 -Oct 15, 2021 | Owner/Manager: Alex & Janelle Parcher

Driving Directions: From I-90 W, take exit 4, turn right onto US-53N - 16 miles to driveway on left

2025 Rate Range: Campsites: \$53.00-\$68.00

Sites and Services: 185 Total Sites, Dump station, Pay showers, Offsite storage, LP gas, Groceries, Laundry, Public phone, Cable/tv/hookup, Snack bar, WIFI/Hot Spots, Wood for sale, ATM, Credit cards accepted

Additional Recreation: Pond, Pavillion/rec hall, Wagon rides, Jumping pillow, Outdoor movies,, Themed weekends, Mini Golf, Bingo, Dog Park

To Rent: Sleeping cabins, Rentals w/bathroom, Golf carts, Rental Hall

Nearby: Drugan's Golf Course, Features, Black River

Restrictions: Quiet Time: 10:30 PM

Rustic Barn Campground & RV Park 👺 🕅

3854 Dry Hollow Road, Kieler, 53812 | Phone: (608) 568-7797

Website: www.rusticbarnrvpark.com | Email: rusticbarnrvpark@gmail.com Season: 4/19-10/20 | Owner/Manager: Laura Lemke/ Kathy Herrmann

Driving Directions: Coming from Dubuque IA Rt 151, North to exit 5, Coming from

Madison, WI Rt 151 South Exit 5, Follow camping signs

2025 Rate Range: \$45.00 - \$58.00 |

Midwest, Beauty, Comfortable, Peaceful, Family Friendly

Sites and Services: 54 Total Sites, 54 Full Hookups, 17 Pull Throughs, 11 Seasonal Sites, 44 Overnight Sites, Dump station, Free showers, LP gas, Laundry, WIFI/Hot

Spots, Wood for sale, Credit cards accepted

Additional Recreation: Pavillion/rec hall, ATV trails, Bathhouse, Oversized Games, Common Area

To Rent: 1 Vintage Trailer - 2 adults, no pets

Nearby: Potosi Brewery, Mississippi River, Historic Galena Illinois Restrictions: Reservations Required, Quiet Time: 10:00 PM - 8:00 AM

GPS Coordinates: NO4234.882'WO9036.626'

LA CROSSE

Bluebird Family Camp 🖺 🛂 🗐 🧲



N2833 Smith Valley Road, La Crosse, 54601 | Phone: (608) 781-2267

Website: bluebirdcampground.com | Email: bbfamilycamp@gmail.com

Season: April 15- Oct 15 | Owner/Manager: Matt Freng

Driving Directions: Get off Hwy 16 onto County B, turn onto Smith Valley, go to

end. | Pool, Bar & Grill, Playground, Activities

Sites and Services: 123 Total Sites, 39 Full Hookups, 42 Water/Elec Hookups, 38 Seasonal Sites, Dump station, Pay showers, LP gas, Public phone, Cable/tv/hookup, Restaurant/bar, WIFI/Hot Spots, Wood for sale, ATM, Credit cards accepted

Additional Recreation: Pond, Wagon rides

To Rent: Tubes | Nearby: Golf Course, Hiking Trails, Jump Start

Restrictions: Quiet Time: 11:00 PM

Pettibone RV Park & Campground

333 Park Plaza Dr, La Crosse, 54601

Phone: 608-782-5858 | Fax: 608-782-5884

Website: www.pettiboneresort.com | Email: pettiboneresort@yahoo.com

Season: April - October | Owner/Manager: Mark Pretasky & Rory

Driving Directions: From I-90 take exit 276 (14-61 S), take left toward La Crescent,

at next stoplight turn left, 2 miles on right 2025 Rate Range: \$30.00 - \$60.00

Mississippi Riverside Camping | WACO Satisfaction Guarantee

Sites and Services: 163 Total Sites, 14 Pull Throughs, 90 Seasonal Sites, Dump station, Free showers, Offsite storage, LP gas, Groceries, Laundry, Snack bar, WIFI/Hot Spots, Wood for sale, ATM, Credit cards accepted

Additional Recreation: Pavillion/rec hall, Bait, Bean Bag, Tourney's & Bands

To Rent: Golf carts canoe rental Nearby: beach, downtown, boat launch

Covering you comes first!

Is owning a campground the same as owning a construction business? We don't think so either. Trust our industry experts to find you the coverages that matter.











No two campgrounds are the same. Therefore, no two policies should be the same! Let us work with you to tailor your policy to suit your unique needs and exposures.

Don't face last minute surprises during your renewal, or when going through a claim. Know exactly what to expect out of your insurance coverage.





Eric Haun, CIC

ehaun@coverrainsurance.com

Crystal Erickson

cerickson@coverrainsurance.com

www.coverrainsurance.com/leisurehospitality/

608-269-2127

LONE ROCK

Fireside Campground 👺 🕮 🕅 🧲

33533 Jay Ln, Lone Rock, 53556

Phone: (608) 583-5111 | Website: www.firesidecampground.com

Email: firesidecampground22@outlook.com

Season: April – Nov | Owner/Manager: Calvin & Donna Anderson

Driving Directions: From I-90/39 take RT 12/18 West, follow 12/14 West and get off on 14 West, continue approx. 45 miles, go through Spring Green WI, 3.5 miles west of rt 130N just off Hwy 14, turn N onto Jay Lane.

2025 Rate Range: \$26.00 - \$120.00 | Beautiful, lightly wooded, large sites Sites and Services: 99 Total Sites, Dump station, Free showers, Laundry, WIFI/Hot Spots, Wood for sale, Credit cards accepted

Additional Recreation: Pavillion/rec hall, Trails, Bingo every Saturday To Rent: Sleeping cabins, Rentals w/bathroom, Rentals w/kitchenette, Big Rigs Welcome, Motorcycle friendly

Nearby: House on the Rock, Taliesen, American Players Theater

Restrictions: Quiet Time: 10:30 PM - 8:00 AM, No Smoking and No Pets in Cabins...

GPS Coordinates: Lat 43.2134 Long 90.2717

MELROSE

Ridge Resort 🕷 📹



N4299 Lien Rd, Melrose, 54642 | Phone: 715-662-4040 | Fax: 715-662-5801

Website: www.pheasantridgeresort.com

Season: Year Round | Owner/Manager: Robert Knourek Largest Sites in Wisconsin | WACO Satisfaction Guarantee

Sites and Services: 25 Total Sites, 25 Full Hookups, 25 Seasonal Sites, Free showers, $LP\ gas, Laundry, Public\ phone, Snack\ bar, WIFI/Hot\ Spots, Wood\ for\ sale, Credit\ cards$ accepted | Additional Recreation: Pond, 9 Hole Tire Golf | To Rent: Sleeping cabins, Rentals w/bathroom, Rentals w/kitchenette, Golf carts | Nearby: ATV Trails, Casino, Golf | Restrictions: Reservations Required Pets must be on leash & registered..

OAKDALE

Oakdale KOA 🗵 🐱 🐯



200 Jay St, PO Box 8, Oakdale, 54649 | Phone: 608-372-5622 | Website: www.oakdalekoa.com | Email: oakdale@koa.com | Season: 5/01 - 10/15 | Owner/Manager: Melissa and Bryan Cross | Driving Directions: From I-90/94 and Cty Rd PP (Oakdale exit 48), N 1 block to Woody Dr, right two blocks to Jay St, right 1 block to entrance 2025 Rate Range: \$26-\$65

Level, shady, gravel sites | WACO Satisfaction Guarantee

Limited Accessibility for people with disabilities. Please call for specifics. Sites and Services: 74 Total Sites, 60 Full Hookups, 3 Elec Only Hookups, 26 Pull Throughs, Dump station, Free showers, Offsite storage, LP gas, Groceries, Laundry,

Public phone, WIFI/Hot Spots, Wood for sale, Credit cards accepted Additional Recreation: Pavillion/rec hall, Game room, Jumping pillow, Pancake

Breakfasts, Ice Cream Socials, Gaga Ball

To Rent: Sleeping cabins, Rentals w/bathroom, Rentals w/kitchenette, Pedal carts, Banana Bikes, Pavillion | Nearby: Tractor pull, bicycle trails, cranberry fest

Restrictions: Quiet Time: 10:00 PM - 8:00 AM GPS Coordinates: N43,57.80", W90,22.343"

RICHLAND CENTER

Alana Springs Campground, LLC 👺

22628 Covered Bridge Dr, Richland Center, 53581

Phone: 608-647-2600 | Website: www.alanaspringscampground.com Email: mail@alanaspringscampground.com | Season: April - Nov | Owner/Manager: Kristi, Rob, Kim, Mark | Driving Directions: From Richland Center, N on Hwy 80, left on County Rd A, 1.3 miles, left on Covered Bridge, .2 miles on right | 2025 Rate Range: \$20.00 - \$75.00

Level, spacious, grassy, shaded | WACO Satisfaction Guarantee

Limited Accessibility for people with disabilities. Please call for specifics. Sites and Services: 35 Total Sites, 35 Water/Elec Hookups, 15 Seasonal Sites, 20 Overnight Sites, Dump station, Free showers, WIFI/Hot Spots, Wood for sale, Credit

Additional Recreation: Pavillion/rec hall ATV trails, Horse Shoes | Nearby: ATV Trails, kayaking/canoeing on the Pine River, Outdoor Drive-In Movie Theater Restrictions: Quiet Time: 11:00 PM to 7:00 AM, Pets on leash, cannot be left at site

SPARTA

Leon Valley Campground



9050 Jancing Ave, Sparta, 54656 | **Phone:** 608-269-6400

Website: www.leonvalleycampground.com Email: Leonvalleycampground@outlook.com

Season: 05/01 - 10/15 | Owner/Manager: JoAnn Waege, Ben Waege & Carri Ard **Driving Directions:** From I-90 exit 25 S on Hwy 27 3 1/2 miles to Leon, (in Leon) left on Jancing Ave E 1 mile | 2025 Rate Range: \$30.00 - \$48.00 | 80 acres wooded sites | WACO Satisfaction Guarantee

Sites and Services: 125 Total Sites 125 Water/Elec Hookups 8 Pull Throughs 70 Seasonal Sites 47 Overnight Sites Dump station Free showers Offsite storage, Groceries, Snack bar, WIFI/Hot Spots, Wood for sale, Credit cards accepted Additional Recreation: Pond, Pavillion/rec hall, Outdoor movies, Themed week-

ends, WIFI Bldg | To Rent: Sleeping cabins

Nearby: Elroy Sparta Trail, La Crosse River Trail, canoeing nearby Restrictions: Quiet Time: 10:30 PM - 8:00 AM, Pets on Leash

Whiskey Creek Family RV Park 🟯 😓 🖼 🐧 🧲

17694 Icarus Rd, Sparta, 54656 | Phone: (608) 269-4796 | Website: www.whiskeycreekfamilyrvpark.com | Email: whiskeycampspartawi@gmail.com

Season: 4/15 - 10/15 | Owner/Manager: Marc & Kristin Gilbertson

Driving Directions: From I-90 take exit 25 for Sparta. Turn west on W. Wisconsin St/ State Rd16 for 4miles. Turn left on Lcarus Rd. Destination will be on left

Camp, Fish, Kayak, Bike | WACO Satisfaction Guarantee

Sites and Services: 55 Total Sites, 40 Full Hookups, 4 Water/Elec Hookups, 2 Pull Throughs, 20 Seasonal Sites, 34 Overnight Site,s Free showers, Groceries, Public phone, Snack bar, WIFI/Hot Spots, Wood for sale, ATM, Credit cards accepted Additional Recreation: Pond, Pavillion/rec hall, Wagon rides, Jumping pillow, Outdoor movies, Amusement rides, Themed weekends, Live Music, Friday Night Fish Fry, Gaga Pit, Gift shop

To Rent: Sleeping cabins, Rentals w/bathroom, Rentals w/kitchenette, Non-motorized watercraft, Pedal carts, Golf carts, Canoe/Kayak Rentals, Cabins, 1 river view cabin sleeps 6 with half bath and kitchenette, rentals with shuttle service

Nearby: State Bike Trails, Golf Course, Space & Bike Museum

Restrictions: Ouiet Time: 11:00 PM, Golf Carts with Insurance on file and Licensed driver operating are allowed | Secondary Full Listing Town in La Crosse, Ft.

McCoy-Tomah | **GPS Coordinates:** 43.917936 -90887512

SPRING GREEN

Wisconsin Riverside Resort 🗒 🟯 🔀 🕅 📹

2025 Rate Range: \$50.00 - \$75.00



S13220 Shifflet Road, Spring Green, 53588

Phone: 608-588-2826 | Fax: 608-588-3476 | Website: www.wiriverside.com

Email: info@wiriverside.com

Season: 4/1 - 11/1 | Owner/Manager: Mackenzie & Tyler Behrens

Driving Directions: From Hwy 14, 23 & 60-south at stop lights on Cty G, right on

Madison St left on Shifflet Rd

2025 Rate Range: \$32.00 - \$60.00/ night | Located on Wisconsin River

WACO Satisfaction Guarantee

Sites and Services: 190 Total Sites, 162 Full Hookups, 14 Elec Only Hookups, 9 Pull Throughs, 67 Seasonal Sites, 117 Overnight Sites, Dump station, Pay showers, LP gas, Groceries, Laundry, Restaurant/bar, WIFI/Hot Spots, Wood for sale, ATM, Credit

Additional Recreation: Pond, Pavillion/rec hall, Game room, Jumping pillow, Bait, Boat launch, ATV trails, Snowmobile trails, Walking Trails, 2-Shuffleboards, Volleyball, miniature golf, Swim Pond w/ Inflatable, Sports Park, Pickleball Court.

To Rent: Rentals w/bathroom, Rentals w/kitchenette, Rentals ADA compliant, Nonmotorized watercraft, Tubes, Canoes, Kayaks, & Tube Rentals

Nearby: House on the Rock, Taliesin, Wisconsin Dells, American Players Theatre, Wisconsin River

Restrictions: Quiet Time: 10:00 PM - 8:00 AM

GPS Coordinates: 43.1, -90.07

TREMPEALEAU

Lake Road Campground

23828 Lake Rd, Trempealeau, 54661

Phone: (608) 509-4881 | Website: www.lakeroadcampground.com

Email: info@lakeroadcampground.com

Season: April-October | Owner/Manager: Chris and Rachel Ford

Driving Directions: Follow the Great River Road to Trempealeau. Head South on

Fremont St, which turns into Lake Road. Campground is on your left.

2025 Rate Range: \$40 - \$65 | Riverside, Quiet, Dog Park | WACO Satisfaction

Sites and Services: 23 Total Site,s 23 Water/Elec Hookups, 17 Seasonal Sites, 6 Overnight Sites, Free showers, Laundry, Cable/tv/hookup, WIFI/Hot Spots, Wood for sale' Credit cards accepted

Additional Recreation: Dog Park, Kids Play Area

To Rent: Sleeping cabins, Rentals w/kitchenette, Golf carts

Nearby: River, Hiking, Historic Downtown

Restrictions: Reservations Required Quiet Time: 10:00 PM

WARRENS

Jellystone Park Warrens 🗒 🟯 🦭 🕅 🐔

1500 Jellystone Park Drive, Warrens, 54666

Phone: (608) 378-2000 | Fax: 608-378-2006 | Website: www.jellystonewarrens.com

Email: manager@jellystonewarrens.com

Season: Closed Oct 15 to April 15 | Owner/Manager: Travis Walsh

Driving Directions: From I-94 Exit 135

Awesome Park | WACO Satisfaction Guarantee

Limited Accessibility for people with disabilities. Please call for specifics.


Sites and Services: 619 Total Sites, 40 Seasonal Sites, Dump station, Free showers, LP gas, Groceries, Laundry, Cable/tv/hookup, Restaurant/bar, WIFI/Hot Spots, Wood for sale, ATM, Credit cards accepted

Additional Recreation: Pond, Pavillion/rec hall, Wagon rides, Outdoor movies, Themed weekends, Water Park, Wave Pool/Lazy river, Racer Slide, Wibit Park, Laser Tag, Bounce Pillow, Hot Tubs, Shuffleboard, Gaga Ball and Corn Hole To Rent: Sleeping cabins, Rentals w/bathroom, Rentals w/kitchenette, Rentals ADA

compliant, Golf carts, Cabanas Nearby: Community theater, Cranberry Bogs/Museum

Restrictions: Quiet Time: 11:00 PM, Gas motorized vehicles and any UTV's.

The professional you can trust in the campground buying and selling business!



Helping close nearly 60 campgrounds since 2019!

Offering private consultation - Free of charge - to any campground owner to determine the true value of their most precious asset. If it doesn't match the owners expectations, I will show them very clever, most times free ways to improve their bottom line to increase value.

john@campgrounds4sale.com | www.campgrounds4sale.com





RENT MEIII







LET JIM'S GOLF CARS TAKE CARE OF **ALL YOUR PASSENGER AND UTILITY VEHICLE NEEDS!**

- RENTALS BY THE DAY, WEEK OR SEASON
- ON-SITE CAR DELIVERY, REPAIRS & SALES
- REPAIR SERVICES
- LARGE STOCK OF PARTS
- NEW, USED AND SPECIALTY VEHICLE SALES

GIVE US A CALL TO SCHEDULE YOUR VISIT 1-800-465-4495

305 Manitowoc Street, P.O. Box 400, Reedsville, WI 54230

(800)465-4495 - (920)754-4175 - (920)754-4630 fax

Club Car

WWW.JIMSGOLFCARS.COM



WEST SALEM

Neshonoc Camping Resort 🕮 🚔

N5334 Neshonoc Road, West Salem, 54669

Phone: 608-786-1792 | Website: www.RVontheGO.com Season: 4/15 - 10/15 | Owner/Manager: Erin Walters

Driving Directions: Exit 12 (I-90) at West Salem, Follow Cty C North thru village,

then E on Hwy 16 1 1/2 Miles

2025 Rate Range: \$65.00 - \$110.00 | Scenic, clean, excellent ratings, 50 AMP pull thrus | WACO Satisfaction Guarantee

Limited Accessibility for people with disabilities. Please call for specifics.

Sites and Services: 285 Total Sites, 44 Full Hookups, 25 Water/Elec Hookups, 28 Pull Throughs, 188 Seasonal Sites, 147 Overnight Sites, Dump station, Free showers, Offsite storage, Groceries, Laundry, Snack bar, WIFI/Hot Spots, Wood for sale, Credit cards accepted

Additional Recreation: Outdoor movies, Bait, Boat launch, Themed weekends,

Outdoor Theater, Sugar Shack Ice Cream Parlor

To Rent: Rentals w/bathroom, Rentals w/kitchenette, Non-motorized watercraft, Golf carts, Kayaks, Canoes

Nearby: State Bike Trail, La Crosse Speedway, La Crosse Octoberfest

Restrictions: Reservations Required, Quiet Time: 10:00 PM to 8:00 AM, One unit per

GPS Coordinates: Lat: 43.902 Long: 91.093

WILTON

Tunnel Trail Campground 🚨 🟯 ъ 🐧



26983 State Hwy 71, Wilton, 54670

Phone: 608-435-6829 | Website: www.tunneltrail.com | Email: reservations@tun-

Season: 5/1 - 10/14 | Owner/Manager: Scott & Julie Grenon

Driving Directions: 10 miles off I-90, exit 41, Hwy 131 S, at Tomah, 1 mile E of

intersection 71-131

2025 Rate Range: \$52.00 - \$65.00

Sites and Services: 86 Total Sites, 11 Pull Throughs, 75 Overnight Sites, Dump station, Groceries, Laundry, Public phone, Wood for sale, Credit cards accepted

Additional Recreation: Pavillion/rec hall, Game room

To Rent: Sleeping cabins Bikes

Nearby: Horseback riding, canoeing, bike trail

Restrictions: Quiet Time: 10:30 PM - 7:30 AM, Weekend Reservations Recom-

mended





olcome to... **Listing Page** See Ad Page **Fotal Sites Badgerland Campground, Stoughton** 62 97 Blackhawk Camping Resort, Milton 494 58 **Buddy's River Resort, Sauk City** 59 140 Circle K Campground, Palmyra 59 99 235 Happy Acres Kampground, Bristol 57 57 Hickory Hills Campground, Edgerton 58 270 58 Lake Lenwood Beach and Campground, West Bend 62 130 62 Lakeland RV Campground, Milton 59 650 Milton KOA/Hidden Valley Resort, Milton 59 264 61 Mississippi Bend Campground, Milton 59 40 River Bend RV Resort, Watertown 643 62 65 Scenic Ridge Campground, Whitewater 62 194 65 57 Snug Lake Harbor Campground on Turtle Lake, Delavan 64 59 Whistle Stop Campground, Marshall 58 60 59 Wishing Well RV Resort, Fort Atkinson 58 569 58

BRISTOL

Yogi Bear's Jellystone Caledonia, Caledonia

Happy Acres Kampground 🗵 🚄 🌭 蕄 🕅 줔

57

323

22230 45th Street, Bristol, 53104 | Phone: 262-857-7373 Website: www.happyacres.com | Email: info@happyacres.com Season: 5/1 - 10/1 | Owner/Manager: Greg & Kathy Myers

Driving Directions: From Jct of US 45 and WI 50, go N on US 45 2 miles, then go W (left) on Cty NN (45th St) for 1 1/2 miles

2025 Rate Range: \$50.00 - \$65.00/ night

Campsites | Family Camping Fun | WACO Satisfaction Guarantee Limited Accessibility for people with disabilities. Please call for specifics.

Sites and Services: 235 Total Sites, 150 Water/Elec Hookups, 18 Pull Throughs, 50 Seasonal Sites, 185 Overnight Sites, Dump station, Pay showers, Groceries, Laundry, Snack bar, Wood for sale, Credit cards accepted

Additional Recreation: Pond, Pavillion/rec hall, Game room, Wagon rides, Jumping pillow, Bait, Themed weekends, Disk Golf

To Rent: Sleeping cabins, Rentals w/bathroom, Rentals w/kitchenette, 11 Sleeping Cabins

Nearby: Six Flags Great America, Bristol Renaissance Fair, Great Lakes Dragway Restrictions: Quiet Time: 10:00 PM - 8:00 AM No Pets in Cabins GPS Coordinates: N42°35.877′W88°4.732′ See Ad This Page

CALEDONIA

Yogi Bear's Jellystone Park **Camp Resort Caledonia**



8425 Hwy 38, Caledonia, 53108

Phone: 262-835-2565 | Fax: 262-835-4136 Website: www.jellystone-caledonia.com Email: reservations@jellystone-caledonia.com

Season: 05/02 - 10/13

Owner/Manager: Rachel Heinson / Marley Behnke / Theresa Isaacson Driving Directions: from Milwaukee, I-94 7 mile Road (exit 326), East 2 miles &

North on Hwy 38 1/4 mile

2025 Rate Range: \$23.00-\$66.00 Does not include Per Person Fees

Family activities - Great amenities

Sites and Services: 323 Total Sites, 109 Full Hookups, 97 Water/Elec Hookups, 60 Pull Throughs, 57 Seasonal Sites, Dump station, Free showers, Offsite storage, LP gas, Groceries, Laundry, Restaurant/bar, Snack bar, WIFI/Hot Spots, Worship service, Wood for sale, ATM, Credit cards accepted

Additional Recreation: Pond, Ball diamond, Pavillion/rec hall, Game room, Wagon rides, Jumping pillow, Outdoor movies, Bait, Themed weekends, Picnic Splash, Pools Heated, RC Track, Blow up Area, Lasertag, Wibit, Ropes Course **To Rent:** Sleeping cabins, Rentals w/bathroom, Rentals w/kitchenette, Rentals ADA compliant, Pedal carts, Golf carts, 75 Cabins

Nearby: Golf courses, Great America - 30 minutes, American Family Ins Park - 20 minutes

Restrictions: Quiet Time: 11:00 PM, 3 designated pet friendly cabin

DELAVAN

Snug Lake Harbor Campground on Turtle Lake 🚨 🐷 🖼 🤇 W7785 Wisc. Pkwy., Delavan, 53115







Phone: (608) 883-6998 Website: www.snuglakeharbor.com Email: info@snuglakeharbor.com

Season: 4/15 - 10/15

Owner/Manager: Brian & Tim Paramski

Driving Directions: From Lake Geneva follow Hwy 50 east to Delavan, right at Walgreens, 9 miles to Cty A, go left on West on A 3 miles, follow signs

2025 Rate Range: \$15.00 - \$50.00

Lakefront and lake views | WACO Satisfaction Guarantee

Sites and Services: 64 Total Sites, 21 Full Hookups, 12 Pull Throughs, 22 Seasonal Sites, 42 Overnight Sites, Free showers, Laundry, Restaurant/bar, WIFI/Hot Spots, Wood for sale, ATM, Credit cards accepted

Additional Recreation: Game room, Boat launch, Themed weekends, Friday Night Fish Fry, Saturday Night Karaoke

o Rent: Rentals w/bathroom, Rentals w/kitchenette, Non-motorized watercraft, Rowboats, Canoes

Nearby: Alpine Valley, Golf, Winery, Apple Orchard, Lake Geneva

Restrictions: Reservations Required, Quiet Time: 11:00 PM-7:00 AM, No outside

wood brought in, No aggressive dog breeds

GPS Coordinates: N42°43'45.4" W088°41'05.8" See Ad Page 59.



EDGERTON

Hickory Hills Campground 🖺 خ 📞 🐻 <

856 Hillside Rd, Edgerton, 53534 | Phone: 608-884-6327

Website: www.campathickoryhills.com | Email: manager@campathickoryhills.com

Owner/Manager: Joanne and Chris Gauthier

Driving Directions: 39/90 Exit 160, East on 73, Left on 106, Left on Hillside

2025 Rate Range: \$40 - \$425 | WACO Satisfaction Guarantee

Sites and Services: 270 Total Sites, 27 Full Hookups, 243 Water/Elec Hookups, 26 Pull Throughs, 191 Seasonal Sites, 79 Overnight Sites, Dump station, Pay showers, Groceries, Snack bar, WIFI/Hot Spots, Wood for sale, Credit cards accepted

Additional Recreation: Jumping pillow, Bait, Themed weekends

To Rent: Rentals w/kitchenette, Rentals ADA compliant, Non-motorized watercraft, Golf carts | Restrictions: Quiet Time: 11:00 PM - 8:00 AM See Ad This Page.

ELKHORN

Land O' Lakes

473 E Geneva St., Elkhorn, 53121 | Phone: (262) 949-8045

Website: https://www.landolakesmhp.com/

Owner/Manager: Matheus DeMatos / Margie Shaw | Sites and Services: 4 Total Sites

FORT ATKINSON

Wishing Well RV Resort 🗵 👺 🕮 📹

N551 Wishing Well Lane, Fort Atkinson, 53538 | Phone: 920-568-4100

Website: www.wishingwellrvresort.com | Email: info@wishingwellrvresort.com Season: 4/15-10/17 | Owner/Manager: Melissa (M) Steve Bodenschatz (Owner) Driving Directions: From IL, I-90 to Janesville- RT 26 north, From Milwaukee I-94 West to Johnson Creek-Rt 26 South, From Madison I-94 East to Johnson Creek - Rt 26 South | 2025 Rate Range: \$76.00 - \$255.00

Family Camping, Planned Activities | WACO Satisfaction Guarantee Limited Accessibility for people with disabilities. Please call for specifics.


Sites and Services: 569 Total Sites, Dump station, Free showers, LP gas, Groceries, Laundry, Snack bar, WIFI/Hot Spots, Wood for sale, ATM, Credit cards accepted Additional Recreation: Pond, Ball diamond, Pavillion/rec hall, Wagon rides, Jumping pillow, Outdoor movies, Space ball, Skate park, Bait, Themed weekends, Water Wars, Dunk Tank, Mining, RC Track

To Rent: Sleeping cabins, Rentals w/bathroom, Rentals w/kitchenette, Rentals ADA compliant, Pedal carts, Golf carts Rustic Sleeping Cabins, Park Models, Rentals w/ Kitchen & Bath, Funcycles, Bikes

Nearby: Golf Course, Shopping, Lake Koshkonong

Restrictions: No Pets, No motorcycles, Family camping only, No Firewood allowed to be brought in, No pets in Rental units

GPS Coordinates: Lat: 42°51756 Long: 88°54716 See Ad This Page.



MARSHALL

Whistle Stop Campground 😅

114 Whistle St, Marshall, 53559 | Phone: (608) 655-3080

Website: www.whistlestopcampground.com Email: camp@whistlestopcampground.com

Season: 4/15 - 10/15

Owner/Manager: Bud Styer / Dana Voit

Driving Directions: 4 miles west of I 94 on HWY 73, 1 Mile east of HWY 19 on HWY 73

2025 Rate Range: \$47.00 - \$62.00 sites \$100.00 - \$220.00 Cabins

WACO Satisfaction Guarantee

Sites and Services: 60 Total Sites, 56 Full Hookups, 4 Water/Elec Hookups, 32 Pull Throughs, 28 Overnight Sites, Dump station, Free showers, Groceries, Snack bar, WIFI/Hot Spots, Wood for sale, ATM, Credit cards accepted

Additional Recreation: Pond, Jumping pillow, Space ball, Access to Amusement Park Little America, Teather ball, Volley Ball

To Rent: Rentals w/bathroom, Pedal carts, Bikes

Restrictions: Quiet Time: 11:00 PM - 8:00 AM, No Reservation required weekdays, No pets in rentals See Ad Page 59.

MILTON

Blackhawk Camping Resort 🚨 基 🤡 🛍 🐧 🥌



3407 E. Blackhawk Drive, Milton, 53563 | Phone: (608) 868-2586

Fax: (608)868-3191 | Website: www.Rvonthego.com

Email: blackhawk@equitylifestyle.com | Season: Mid April to Mid October

Driving Directions: 1/2 mile North of Milton off Hwy 59

2025 Rate Range: Campsite Prices Vary

On Scenic Clear Lake, Mud Lake, and Duck Lake

WACO Satisfaction Guarantee

Limited Accessibility for people with disabilities. Please call for specifics.

Sites and Services: 494 Total Sites, 31 Water/Elec Hookups, 2 Pull Throughs, 439 Seasonal Sites, 26 Overnight Sites, Dump station, Free showers, LP gas, Groceries, Laundry, WIFI/Hot Spots, Wood for sale, ATM, Credit cards accepted

Additional Recreation: Pavillion/rec hall, Outdoor movies, Bait, Boat launch, Themed weekends, Kiddie Pool, Live Entertainment, Horseshoes, Basketball, Volleyball, Beach volleyball, Activity center for kids

To Rent: Sleeping cabins, Rentals w/bathroom, Rentals w/kitchenette, Non-motorized watercraft, Golf carts, Kayak and Paddle boats. Ask About Our Pet Friendly Rental Units, Tents sites

Nearby: Golf, Lake Koshkonong, Fireside Dinner Theater, Timberhill Winery, Fermented Cellar, and Northleaf Winery

Restrictions: Reservations Required, Quiet Time: 11:00 PM - 8:00 AM





2803 E State Rd. 59, Milton, 53563

Phone: (608) 868-4700

Website: www.lakelandcampingresort.com Email: Lakeland_mgr@equitylifestyle.com

Season: 4/15 - 10/15 | Owner/Manager: Erik Thedorff, Resort Manager

Driving Directions: From Jct-I-90 (Exit 163) & Hwy 59, go 2 1/4 miles East on Hwy

59. Enter on the left

2025 Rate Range: Campsite Prices Vary

On Lake Koshkonong

Limited Accessibility for people with disabilities. Please call for specifics.

Sites and Services: 650 Total Sites, 7 Full Hookups, 85 Water/Elec Hookups, 650 Pull Throughs, 540 Seasonal Sites, 110 Overnight Sites, Dump station, Free showers, LP gas, Groceries, Laundry, Snack bar, WIFI/Hot Spots, Worship service, Wood for sale, ATM, Credit cards accepted

Additional Recreation: Pond, Pavillion/rec hall, Outdoor movies, Bait, Boat launch, Themed weekends, Live Entertainment, Tennis, Shuffleboard, Basketball, Volleyball, Heated Pool, Pickleball

To Rent: Rentals w/bathroom, Rentals w/kitchenette, Golf carts, Ask About Our Pet Friendly Rental Units.

Nearby: Golf, Fireside Dinner Theater, Madison Zoo

Milton KOA/Hidden Valley Resort 🗏 😓 🕮 🚺

872 E Hwy 59, Milton, 53563

Phone: 608-868-414

Website: hiddenvalleymilton.com | Email: hiddenvalleymilton@gmail.com

Season: 04/30-10/23 | Owner/Manager: Matt & Mindy Riggio

Driving Directions: 1/2 mile E of I-90 on hwy 59

2025 Rate Range: \$54.00 - \$289.00

Clean, spacious, family camping | WACO Satisfaction Guarantee Limited Accessibility for people with disabilities. Please call for specifics.

Sites and Services: 264 Total Sites, 224 Full Hookups, 40 Water/Elec Hookups, 32 Pull Throughs, 100 Seasonal Sites, 164 Overnight Sites, Dump station, Free showers, LP gas, Groceries, Laundry, Snack bar, WIFI/Hot Spots, Wood for sale, ATM, Credit cards accepted

Additional Recreation: Ball diamond, Pavillion/rec hall, Game room, Wagon

rides, Themed weekends, Frisbee Golf, Gaga Ball

To Rent: Sleeping cabins, Rentals w/bathroom, Rentals w/kitchenette, Housekeeping rentals, Pedal carts, Golf carts, Bikes

Nearby: Boating, Golf, Fishing

Restrictions: Quiet Time: 11:00 PM

GPS Coordinates: Lat: 42.82674 Long: 89.01620 See Ad Page 61.

Mississippi Bend Campground

251 Hillside Dr, Milton, 54626

Phone: (641) 990-3164 | Season: Spring to Fall Owner/Manager: Eric & Mindy Deppe

Driving Directions: South Edge of Lynxville - Follow signs

Sites and Services: 40 Total Sites, 38 Full Hookups, 2 Water/Elec Hookups, 38

Seasonal Sites, 2 Overnight Sites, Dump station, Free showers Additional Recreation: Mississippi River & Boat Ramp within 5 mins

To Rent: 2 Bedroom Trailer House

Nearby: Lynxville, Ferryville, Mississippi River

Restrictions: Reservations Required Quiet Time: 10:00 PM - 7:00 AM



PALMYRA

Circle K Campground 🖺 🚄 🤛 🖫 🥻 🥌

W1316 Island Road, Palmyra, 53156

Phone: 262-495-2896

Website: www.circlekcamp.net Email: circlekcamp@centurytel.net Season: 5/1 - 3rd weekend in October Owner/Manager: Coleen & Ed Dionne

Driving Directions: From Hwy 59 & 106, go N on 106 3 miles, E on Island Rd 1 mile

2025 Rate Range: \$25. - \$45/night, \$525 Month, \$1670 plus tax

Seasonal & Monthly, Overnight, Spacious

Sites and Services: 99 Total Sites, 99 Water/Elec Hookups, 81 Seasonal Sites, 18 Overnight Sites, Free showers, Offsite storage, LP gas, Groceries, Laundry, WIFI/ Hot Spots, Wood for sale, ATM, Credit cards accepted

Additional Recreation: Pond, Pavillion/rec hall, Game room, Wagon rides, Bait,

Archery Tag

To Rent: Pedal carts

Nearby: Hiking & biking trails, horseback riding

Restrictions: Reservations Required, Quiet Time: 11:00 PM

SAUK CITY

Buddy's River Resort 🟯 🗞 🤇



7539 Hwy 12, Sauk City' 53583 Phone: (608) 644-6390

Website: www.buddysriverresort.com Email: info@buddysriverresort.com

Season: Mid April-Mid October

Owner/Manager: Michelle Elsing / Greg Neumaier

Sites and Services: 140 Total Sites, 33 Full Hookups, 29 Water/Elec Hookups, 9 Pull Throughs, 78 Seasonal Sites, Dump station, Pay showers, WIFI/Hot Spots,

Wood for sale, Credit cards accepted Additional Recreation: Boat launch



Full refund to any camper requesting a refund on campsite fees and leaving within one hour of check-in. Guarantee applies to campsite fees only and is not valid on holidays or holiday weekends.





Wherever your adventure takes you...

WE WILL BETHER!

Whether you are exploring rugged mountains or tranquil campsites, we're with you every step of the way. Our mission is to support your journey with reliable mobile service and expert guidance, so you can focus on creating unforgettable memories.

Our goal is to enhance the customer experience so you can seamlessly continue to enjoy camping with minimal interruptions. Wherever your adventure takes you, count on us to be there! Visit Kunesry.com to learn more about our Camp Critical Program.





may leave within one hour and receive a full refund.



2671 Circle Dr, Stoughton, 53589

Phone: (608) 873-5800

Website: http://badgerlandcampground.com/ Email: info@badgerlandcampground.com Season: 4/03 - 10/25

Owner/Manager: Allison Clark/ Chris Pena

Driving Directions: I 90/39 Exit 147 South on N, 1.5 miles turn right on Circle Dr.,

Office 1/2 mile on left

2025 Rate Range: \$52.00 - \$59.00

Sites and Services: 97 Total Sites, 17 Pull Throughs, 59 Seasonal Sites, 38 Overnight Sites, Dump station, Pay showers, LP gas, Restaurant/bar, WIFI/Hot Spots, Wood for sale, Credit cards accepted

Additional Recreation: Pond, Pavillion/rec hall, Wagon rides, Jumping pillow, Bait, Themed weekends, Water trampoline, Wagon Rides

To Rent: Rentals w/bathroom, Rentals w/kitchenette, Golf carts Nearby: Madison, Lake Kegonsa, Lake Kegonsa State Park Restrictions: Reservations Required, Quiet Time: 10:30 PM - 7:30 AM

WATERTOWN

River Bend RV Resort 🖺 🟯 👺 🕮 🚄

W6940 Rubidell Rd, Watertown, 53094

Phone: (920) 261-7505 | Fax: 920-261-1007 Website: www.riverbendresort.com | Email: info@rbresort.com Season: 4/15 - 10/15 | Owner/Manager: Anthony Juliano

2025 Rate Range: \$65 - \$100

Family Fun For Everyone | WACO Satisfaction Guarantee

Limited Accessibility for people with disabilities. Please call for specifics.

Sites and Services: 643 Total Sites, 643 Water/Elec Hookups, 6 Pull Throughs, 86 Seasonal Sites, 96 Overnight Sites, Dump station, Pay showers, LP gas, Laundry, Restaurant/bar, Snack bar, WIFI/Hot Spots, Wood for sale, ATM, Credit cards ac-

Additional Recreation: Pond, Ball diamond, Pavillion/rec hall, Game room, Jumping pillow, Bait, Themed weekends, Waterslides, Shuffleboard, Volleyball, Horseshoes, Basketball, Mini Golf

To Rent: Sleeping cabins, Rentals w/bathroom, Rentals w/kitchenette, Rentals ADA compliant, Pedal carts, Golf carts, Lodge, Bikes, Remote Control Car Track Nearby: Golf, Fishing, Shopping

Restrictions: Reservations Required, Quiet Time: 11:00 PM - 8:00 AM, no gas operated mini bikes, scooters etc.. See Ad Page 65.

Lake Lenwood...



is a private 20 acre spring-fed glacial lake. Great swimming and fishing (catch and release only and no license required), sandy beach, pier with diving board, raft, water basketball, kiddy beach w/slide, grassy picnic area and a complete playground featuring an enclosed 20 foot high spiral slide "The Tower".

FOR RENT: row boats, paddle boats, canoes, kayaks & hydro bikes. No gas motors or inflatable boats.

Family Camping

Quiet and relaxing atmosphere. Clean facilities. Lakefront sites. Water, electric and sewer hookups. Big rigs welcome. 30 and 50 amp. Fishing. Hiking. Firepits. Firewood and ice available.



SEASONAL SITES AVAILABLE

(262) 334-1335

Call or write for free brochure. 7053 Lenwood Drive West Bend, WI 53090

Visit our website:

www.lakelenwood.com

30 mi. North of Milwaukee **BEACH & CAMPGROUND** 17 mi. from Lake Michigan

WEST BEND

Lake Lenwood Beach and Campground 基 🗞 🏌 줔

7053 Lenwood Dr., West Bend, 53090

Phone: 262-334-1335

Website: www.lakelenwood.com

Season: 04/18 - 10/13

Owner/Manager: Dricken / Reyburn Families

Driving Directions: (25 miles N of Milwaukee) from Hwy 45 or 41: E on Hwy D to Hwy 144 N, then N on Hwy 144, 1 mile, then right (East) on Wallace Lake Rd. 200 ft. to Lenwood Drive, From I-43: Hwy 33 West ,15 mi, to Trenton Rd (just past airport). Right (North) 1.5 Mi. to Wallace Lake Rd., Left (West) 1.2 mi. to Lenwood Drive

2025 Rate Range: \$60.00 - \$64.00

Trees, Lakefront, Grassy, Quiet | WACO Satisfaction Guarantee

 ${\it Limited\,Accessibility\,for\,people\,with\,disabilities.\,\,Please\,call\,for\,specifics.}$ Sites and Services: 130 Total Sites, 90 Full Hookups, 130 Water/Elec Hookups, 10

Pull Throughs, 50 Seasonal Sites, 80 Overnight Sites, Dump station, Pay showers, Offsite storage, WIFI/Hot Spots, Wood for sale, Credit cards accepted

Additional Recreation: Bait, Diving board, Raft, Kiddie Beach with slide, 3 hole

To Rent: Non-motorized watercraft, Rowboats, Paddleboats, Hydrobikes, Canoes Nearby: Laundry, "Eisenbahn" Rails to Trails, Cabela's

Restrictions: Quiet Time: 9:30 PM to 8:00 AM, Family-type camping; no barking dogs-other pet restrictions See Ad This Page.

WHITEWATER

Scenic Ridge Campground 基 👺 🗓 🐧 🧲



W7991 R and W Townline Road , Whitewater, 53190

Phone: (608) 883-2920

Website: www.scenicridgecampground.com Email: scenicridgecamp@gmail.com

Season: April - October

Owner/Manager: Keith & Julie Michaels, Tom & Micky Haeft

Driving Directions: From Hwy 12 (just bordering the City of Whitewater) follow to Cty Rd P South, 7 miles to R and W Townline Road West, 1 mile * SEE WEBSITE FOR PRINTABLE MAP*

2025 Rate Range: \$50.00 - \$60.00 per site

Shaded & Open Grassy Sites | WACO Satisfaction Guarantee Limited Accessibility for people with disabilities. Please call for specifics.

Sites and Services: 194 Total Sites, 192 Water/Elec Hookups, 11 Pull Throughs, 134 Seasonal Sites, 60 Overnight Sites, Dump station, Free showers, Groceries, Laundry, Restaurant/bar, Snack bar, WIFI/Hot Spots, Wood for sale, Credit cards

Additional Recreation: Pond, Pavillion/rec hall, Wagon rides, Jumping pillow, Outdoor movies, Bait, Boat launch, Themed weekends, Excellent Fishing, Fall Haunted Trails, Water inflatables

To Rent: Rentals w/bathroom, Rentals w/kitchenette, Motorized watercraft, Nonmotorized watercraft, Golf carts, Basketball & Pickleball

Nearby: WI bike trails, Small Town shops, Alpine Valley Music Theater Restrictions: Reservations Required, Quiet Time: 10:00 PM to 8:00 AM, Check In Hours NO Later than 10:30 pm nightly, Must be 21 to rent site or unit, Pets Welcome-must be attended to, cleaned up after and leashed at all times. No pets in rental units See Ad Page 65.

Come see for yourself.. camp WACO today!



enwood



Full refund to any camper requesting a refund on campsite fees and leaving within one hour of check-in. Guarantee applies to campsite fees only and is not valid on holidays or holiday weekends.







Visit Our Website and Enter for a Chance to Win Free Camping! Check out our Promotions and Events pages for more information!

www.wisconsincampgrounds.com









INCLUDED WITH YOUR STAY

MINI GOLF - GIANT SHOPPING CART RIDES - SWIMMING POND - JUMPING PILLOW WATER WARS - PLAYGROUNDS - ARCADE - CORNHOLE COURT WAGON RIDES - SAND VOLLEYBALL - BARREL TRAIN RIDES - BEACH PARTIES

