



# Campgrounds4Sale.com

M N N E S O T A 💠 W S C O N S I N

# Experience Comes Results

Offering private consultation - Free of charge - to any campground owner to determine the true value of their most precious asset. If it doesn't match the owners expectations, I will show them very clever, most times free ways to improve their bottom line to increase value.

#### John Jaszewski

Owner/Broker - MN & WI

#### Campgrounds4Sale 724 E. Broadway

Winona, MN 55987

**507-452-5700 507-450-5626** (Cell)





#### Selling:

Free market evaluation at convention. Value based on fact not fiction. I will get you all you deserve from your Park by showing you income items that triple your values!!!! Bring your last year's schedule C, Tax Return and any info you have and in 30 minutes I can show you what to do next to increase the value of your most precious asset! Properties Plus - where results matter!

**NOT Selling?** – Properties Plus can help you develop a great business plan to show the proper growth you will need to refinance or add working capital for the next phase of development. Again all we need is 30 minutes of time to input numbers off your taxes and then 10 minutes to speak with you.

#### Maybe Selling? (sometime in the future):

This is the best time to set into motion a 2-3 year plan to improve the P&L, including any cash payments that need to hit the books, action plans to increase sales and decrease expenses. Building a plan to improve the Net Operating Income is key to best possible sales value. **Ask us how!** 

john@campgrounds4sale.com | www.campgrounds4sale.com



Chippy's Heated Water Park, Swim, Up, Splash Pad SWIM UP TIKI BAR **Jumping Pillow Volleyball & Basketball Courts** 

> **Gaga Ball Located on Kusel Lake Chippy's Sports Beach** with Wipe Out Zone

**Water Craft Rentals Chippy Express Train Ride** 

**Gemstone Mining Chippy's Catch & Release Pond Mini Golf** 

4 Playgrounds **Game Room** 

**On-Site Restaurant** 30 AMP & 50 AMP Service Spacious and "Big Rig" Friendly







et Evergreen Campsites Resort be your vacation destination!







**Cabin Rentals** 

8 Lake Front

**Cottages** 

available











**Family Owned and Operated** for over 50 years!



W5449 Archer Lane, Wild Rose, WI 54984 920-622-3498



# Alphabetical Listing of Towns with Campgrounds

REGION 1
REGION 2
REGION 3
REGION 4
REGION 5
REGION 6

Indian Head - 8 - 12

Northwoods - pages 13 - 16

**Central Wisconsin River - pages 17 - 36** 

East Wisconsin Waters - pages 37 - 45

Hidden Valleys - pages 48 - 56

Southeastern Wisconsin - pages 57 - 63



The WACO Directory is separated into the six tourism regions in the state to make it easier for you to plan your trip.

Page	Town	rs separated into t Region
37 <i>l</i>	Algoma	East Wisconsin Waters
8 <i>I</i>	Alma	Indian Head
8 <i>l</i>	Alma Center	Indian Head
13 /	Arbor Vitae	Northwoods
20 <i>l</i>	Arkdale	Central Wisconsin River
48 E	Bagley	Hidden Valleys
37 E	Baileys Harbor	East Wisconsin Waters
20 E	Bancroft	Central Wisconsin River
20 E	Baraboo	Central Wisconsin River
8 E	Birchwood	Indian Head
37 E	Birnamwood	East Wisconsin Waters
8 E	Black River Falls	Indian Head
57 E	Bristol	Southeastern Wisconsin
48 E	Brodhead	Hidden Valleys
37 E	Brussels	East Wisconsin Waters
57 (	Caledonia	Southeastern Wisconsin
20 (	Cambria	Central Wisconsin River
37 (	Campbellsport	East Wisconsin Waters
37 (	Cascade	East Wisconsin Waters
48 (	Cassville	Hidden Valleys
8 (	Chetek	Indian Head
38 (	Chilton	East Wisconsin Waters
9 (	Chippewa Falls	Indian Head
13 (	Conover	Northwoods
9 (	Couderay	Indian Head
13 (	Crivitz	Northwoods
38 [	De Pere	East Wisconsin Waters
57 [	DeForest	Southeastern Wisconsin
57 [	Delavan	Southeastern Wisconsin
13 E	agle River	Northwoods
	gg Harbor	East Wisconsin Waters
38 E	Ellison Bay	East Wisconsin Waters
9 F	airchild	Indian Head
39 F	ish Creek	East Wisconsin Waters
14 F	lorence	Northwoods
39 F	ond Du Lac	East Wisconsin Waters
57 F	ort Atkinson	Southeastern Wisconsin
48 F	ountain City	Hidden Valleys
39 F	remont	East Wisconsin Waters

Page	Town	Region
20	Friendship	Central Wisconsin River
49	Galesville	Hidden Valleys
14	Gleason	Northwoods
39	Glenbeulah	East Wisconsin Waters
20	Grand Marsh	Central Wisconsin River
39	Green Lake	East Wisconsin Waters
39	Gresham	East Wisconsin Waters
20	Hancock	Central Wisconsin River
10	Hayward	Indian Head
14	Hiles	Northwoods
41	Iola	East Wisconsin Waters
10	Iron River	Indian Head
41	Kewaunee	East Wisconsin Waters
41	Kingston	East Wisconsin Waters
49	La Crosse	Hidden Valleys
10	Ladysmith	Indian Head
57	Lake Geneva	Southeastern Wisconsin
14	Lakewood	Northwoods
22	Lodi	Central Wisconsin River
49	Lone Rock	Hidden Valleys
22	Lyndon Station	Central Wisconsin River
41	Manawa	East Wisconsin Waters
41	Marion	East Wisconsin Waters
59	Marshall	Southeastern Wisconsin
49	Melrose	Hidden Valleys
22	Merrimac	Central Wisconsin River
59	Milton	Southeastern Wisconsin
15	Minocqua	Northwoods
22	Montello	Central Wisconsin River
26	Mosinee	Central Wisconsin River
15	Mountain	Northwoods
26	Necedah	Central Wisconsin River
26	Nekoosa	Central Wisconsin River
11	New Auburn	Indian Head
27	New Lisbon	Central Wisconsin River
41	New London	East Wisconsin Waters
41	Oshkosh	East Wisconsin Waters
11	Osseo	Indian Head
27	Oxford	Central Wisconsin River
59	Palmyra	Southeastern Wisconsin
27	Pardeeville	Central Wisconsin River
15	Pelican Lake	Northwoods
	Plover	Central Wisconsin River

sier	tor you to plan	your trip.
Page	Town	Region
42	Plymouth	East Wisconsin Waters
29	Portage	<b>Central Wisconsin River</b>
15	Porterfield	Northwoods
29	Poynette	<b>Central Wisconsin River</b>
42	Redgranite	<b>East Wisconsin Waters</b>
42	Reedsville	East Wisconsin Waters
15	Rhinelander	Northwoods
49	Richland Center	Hidden Valleys
29	Rio	Central Wisconsin River
11	Sarona	Indian Head
59	Sauk City	Southeastern Wisconsin
44	Shawano	East Wisconsin Waters
12	Shell Lake	Indian Head
15	Silver Cliff	Northwoods
49	Sparta	Hidden Valleys
12	Spooner	Indian Head
49	Spring Green	Hidden Valleys
16	St. Germain	Northwoods
29	Stevens Point	Central Wisconsin River
12	Stone Lake	Indian Head
59	Stoughton	Southeastern Wisconsin
44	Sturgeon Bay	East Wisconsin Waters
44	Tilleda	East Wisconsin Waters
16	Tomahawk	Northwoods
12	Trego	Indian Head
45	Two Rivers	East Wisconsin Waters
54	Warrens	Hidden Valleys
12	Wascott	Indian Head
45	Washington Island	East Wisconsin Waters
62	Watertown	Southeastern Wisconsin
45	Waupaca	East Wisconsin Waters
45	Wautoma	East Wisconsin Waters
62	West Bend	Southeastern Wisconsin
54	West Salem	Hidden Valleys
12	Weyerhauser	Indian Head
62	Whitewater	Southeastern Wisconsin
45	Wild Rose	East Wisconsin Waters
55	Wilton	Hidden Valleys
29	Wisconsin Dells	Central Wisconsin River
36	Wisconsin Rapids	Central Wisconsin River
36	Wonewoc	Central Wisconsin River
16	Woodruff	Northwoods





# Ho-Chunk RV Resort and Campground N2884 28th Avenue | Lyndon Station, WI 53944 608-666-2040

Full Hookups available, including 30 & 50 amp electric Outdoor Swimming Pool, Store and Gift Shop Weekend activities for children



Playground
Canoe Rental
Paddle Boat Rental
Game Room
Hot Showers
Laundry Room
Dump Station
Recycling Station
Catch and Release Fishing
Seasonal Sites Available
Pets Welcome, on leash



http://www.ho-chunkrvresort.com

# Welcome to **Member Campgrounds**

Campground Name		ago #	Dog #
A A A A A A A A A	A A A	age#	Reg. #
Ahnapee River Trails Campground Algoma	920-487-5777	37	4
Al's Fox Hill RV Park and Campground Baraboo	608-356-5890	20	3
Alana Springs Campground, LLC Richland Center	608-647-2600	49	5
American Resort Campground Wisconsin Dells	800-433-3557	29	3
Annie's Campground Gresham	715-787-3632	39	4
Apple Creek Campground De Pere	920-532-4386	38	4
Arbor Vitae Campground Arbor Vitae	715-356-5146	13	2
Arrowhead RV Campground Wisconsin Dells	608-254-7344	29	3
B	в в в	В	В
Badgerland Campground Stoughton	608-873-5800	59	6
Baileys Woods Campground Baileys Harbor	262-470-7091	37	4
Baraboo Hills Campground Baraboo	608-356-8505	20	3
Bay View Resort INC. Weyerhauser		12	1
Beach Harbor Resort and Campground Sturgeon Bay	920-559-2628	44	4
Beantown Campground Baileys Harbor	920-839-1439	37	4
Bear Lake Campground Manawa	920-596-3308	41	4
Benson's Century Camping Resort Campbellsport	920-533-8597	37	4
Blackhawk Camping Resort Milton	608-868-2586	59	6
Blue Lake Community Seasonal Campground Wisconsin Dells	608-856-4376	29	3
Blue Top Resort Fremont	920-446-3343	39	4
Bonanza Campground & RV Resort Wisconsin Dells	608-254-8124	30	3
Boulder Creek Campground Bagley	608-996-2201	48	5
Breezy Hill Campground Fond Du Lac/Eden Fond Du Lac	920-477-2300	39	4
Buckatabon Lodge & Lighthouse Inn Conover	715-479-4660	13	2
Buddy's River Resort Sauk City	608-644-6390	59	6
Buffalo Lake Camping Resort Montello	608-297-2915	22	3
c c c c c c c c c	с с с	C	C
Camp 10 Campground Reedsville	920-754-4142	42	4
Camping In The Clouds Florence	715-528-5596	14	2
Chain O' Lakes Rsrt Prk & Cmpgrnd Eagle River	715-479-6708	13	2
Champions Riverside Resort Galesville	608-582-2995	49	5
Chapparal Campground LLC Wonewoc	608-464-3200	36	3
Christian's Campground Pelican Lake	715-487-5957	15	2
Circle K Campground Palmyra	262-495-2896	59	6
Circle R Campground Oshkosh	920-235-8909	41	4
Coachman's Terrace Lake Geneva	262-248-3636	57	6
Coon's Deep Lake Campground Oxford	608-586-5644	27	3
Cozy-Inn RV Park Wisconsin Rapids	715-423-1220	36	3
Crazy Horse Campground Brodhead	608-897-2207	48	5
Crooked River Campground Montello	608-297-7307	22	3
Crystal Lake Campground & RV Park-Campground Lodi	608-592-5607	22	3
D D D D D D D D	D D D	D	D
Deer Trail Park Campground Nekoosa	715-886-3871	26	3
Deerhaven Campground Waupaca	715-256-1412	45	4
Dell Pines Campground Baraboo	608-356-5898	20	3
Dells Timberland Camping Resort Lyndon Station	608-254-2429	22	3
Diamond Lake Campground Porterfield	715-789-2113	15	2
Duck Creek Campground Pardeeville	608-429-2425	27	3
	REGION	IDE	МТ

Campground Name		Pa	ge# Re	en #
E E E E E E	E E E	E E E	E	E
Eagle View RV Camp	Chetek	715-924-3515	8	1
Edge 'O Dells Camping & RV Resort	Wisconsin Dells	608-253-4275	30	3
Egg Harbor Campground & RV Resort	Egg Harbor	920-868-3278	38	4
Evergreen Campsites	Wild Rose	920-622-3498	45	4
FFFFFF	F F F F	FFF	F	F
Farmer Gene's Campground LLC	Marion	715-754-5900	41	4
Featherstone RV Park	Birchwood	715-354-3610	8	1
Fireside Campground	Lone Rock	608-583-5111	49	5
Fish Creek Campground	FISH CREEK	920-495-2267	39	4
Flanagans Pearl Lake Campsites	Redgranite	920-566-2758	42	4
Frontier Wilderness Campground	Egg Harbor	920-868-3349	38	4
G G G G	G G G	G G G	G	G
Glacier Valley Campground	Cambria	920-348-5488	20	3
Grand Valley Campground	Kingston	920-394-3643	41	4
Great Northern Campground	Gleason	715-623-2267	14	2
Great River Harbor & Campground	Alma	608-248-2454	8	1
Green Acres Family Campground, LLC	New Auburn	715-967-2067	11	1
Green Lake Campground	Green Lake	920-294-3543	39	4
<b>H H H H H H</b>	н н н	н н н	н	н
Happy Acres Kampground	Bristol	262-857-7373	57	6
Harbour Village Resort	Sturgeon Bay	920-743-0274	44	4
Heaven's Up North Campground	Lakewood	715-276-6556	14	2
Hi Pines Campground	Eagle River	715-479-9124	14	2
Hickory Oaks Campground	Oshkosh	920-235-8076	41	4
Hiles Pine Lake Campground	Hiles	715-649-3319	14	2
Hixton/Alma Center KOA	Alma Center	715-964-2508	8	1
Ho-chunk RV Resort & Campground	Lyndon Station	608-666-2040	22	3
Hoeft's Resort & Campground, Inc.	Cascade	262-626-2221	37	4
Holiday Shores Campground & Resort, Inc	Wisconsin Dells	608-254-2717	30	3
Homegrounds RV Park	Nekoosa	888-704-6588	26	3
Hucklberry Acres Campgrounds	New London	920-982-4628	41	4
Hy-Land Court RV Park & Campground	Ellison Bay	920-854-4850	38	4
	1 1 1 1	1 1 1 1	1	1
Indian Shores Resort	Woodruff	715-356-5552	16	2
Indian Trail Resort	Couderay	715-945-2665	9	1
Indian Trails Campground	Pardeeville	608-429-3244	27	3
Iola Pines Campground, Inc.	Iola	715-445-3489	41	4
<u> </u>	ו נ נ נ	ן נ נ	J	J
Jellystone Park of Fort Atkinson	Fort Atkinson	920-568-4100	57	6
Jellystone Park Warrens	Warrens	608-378-2000	54	5
KKKKKKK	к к к	к к к	K	K
Kalbus Country Harbor, Inc.	Oshkosh	920-426-0062	42	4
Kewaunee RV & Campground, LLC	Kewaunee	920-388-4851	41	4
Keyes Lake Campground	Florence	715-528-4907	14	2
LLLLLL		LLL	L	L
Lake Arrowhead Campground	Montello	920-295-3000	26	3
Lake Chippewa Campground	Hayward	715-462-3672	10	1
Lake Du Bay Shores Campground	Mosinee	715-457-2484	26	3
Lake George Campsite	Rhinelander	715-362-6152	15	2
Lake Lenwood Beach and Campground	West Bend	262-334-1335	62	6
Lake of the Woods Campground	Wautoma	920-787-3601	34	4
Lake Wisconsin Campground	Poynette	608-635-0348	29	3
Lakeland RV Campground	Milton	608-868-4700	59	6
Lakeside Campground	Montello	920-295-3000	26	3

#### **REGION IDENTIFICATION NUMBER**

Campground Name		Pa	ige# R	eg.#
Lakeview Campground	Chikton	920-439-1495	38	4
Leon Valley Campground	Sparta	608-269-6400	49	5
Lil Yellow River Campground	New Lisbon	608-562-5355	27	3
Little Creek Family Campground	Fairchild	715-533-8594	9	1
Log Cabin Resort & Campground	Trego	715-635-2959	12	1
	Black River Falls	715-284-7133	8	1
Lynn Ann's Campground	St. Germain	715-542-3456	16	2
	M M M	M M M	M	M
Madison WI KOA	DeForest	608-846-4528		
	Lakewood		57	6
Maple Heights Campground		715-276-6441	16	2
Maple View Campsites	Kewaunee	920-776-1588	41	4
McCaslin Mountain Campground	Silver Cliff	715-757-3734	15	2
Merry Mac's Campground	Merrimac	608-493-2367	22	3
Milton KOA/Hidden Valley Resort	Milton	608-868-4141	59	6
Moonlite Trails Campground, LLC	Necedah	608-565-6936	26	3
N N N N N N	N N N	N N N	N	N
Neshonoc Camping Resort	West Salem	608-786-1792	54	5
0 0 0 0 0 0	0 0 0	0 0 0	0	0
O'Neil Creek Campground	Chippewa Falls	715-723-6581	9	1
Oakwood Bar - Restaurant & Campground		920-622-4361	45	4
Oasis Campground & Waterpark	Hancock	715-249-3322	20	3
	P P P		P	
Patricia Lake Campground	Minocqua	715-356-3198	15	2
Pelican Lake Campground	Pelican Lake	715-487-4600	15	2
Peshtigo River Campground, LLC	Crivitz	715-854-2986	13	2
Pettibone RV Park & Campground	La Crosse	608-782-5858	49	5
Pheasant Ridge Resort	Melrose	715-662-4040	49	5
Pine Grove Campground, LLC	Shawano	715-787-4555	44	4
Pine Harbor Campground	Chippewa Falls	715-723-9865	9	1
Pineland Camping Park	Arkdale	608-564-7818	20	3
Plymouth Rock Camping Resort	Plymouth	920-892-4252	42	4
Pride of America Camping Resort	Pardeeville	800-236-6395	27	3
QQQQQQQ	Q Q Q	Q Q Q	Q	Q
Quietwoods South Camping Resort	Brussels	920-825-7065	37	4
RRRRRR	R R R	R R R	R	R
Red Barn Campground	Shell Lake	715-468-2575	12	1
Ridgewood On The River	Plover	715-344-8750	29	3
	Wisconsin Dells	608-254-7193	30	3
River Bend RV Resort	Watertown	920-261-7505	62	6
	Stevens Point			3
River's Edge Campground		715-344-8058	29	
Rose's Enchanted Forest Campground, LLC		920-622-3500	45	4
Rustic Timbers Door County Camping	Egg Harbor	920-868-3151	38	4
S S S S S S	S S S	5 5 5	<u>S</u>	<u>S</u>
Scenic Ridge Campground	Whitewater	608-883-2920	62	6
Scenic View Bar & Campground	Spooner	715-468-2510	12	1
Schatzi's 4 Seasons Resort and Chipmunk Bar &	Grill Wascott	715-466-4095	12	1
Sheps Northshore	New Auburn	715-868-2504	11	1
Sherwood Forest Camping & R.V. Park	Wisconsin Dells	608-254-7080	30	3
Silver Cliff Camp	Silver Cliff	262-366-1376	15	2
Silver Springs Campground, LLC	Rio	920-992-3537	29	3
Sky High Camping Resort	Portage	608-742-2572	29	3
Sleepy Dragon Campground	Rio	920-992-5157	29	3
Sleepy Hollow Campground	Fountain City	608-687-8351	48	5
Sleepy Hollow Farm Campground	Oshkosh	877-438-6531	42	4
Smokey Hollow Campground, LLC	Lodi	608-635-4806	22	3
Smorey nonon campyround, LLC	Loui			
		REGION	IDE	NTI

Campground Name Snug Harbor Campground on Turtle Lake	Delavan	608-883-6999	age # 57	Reg. #
Spring Lake Retreat & Campground	Grand Marsh	920-349-2267	20	3
Spur of the Moment Ranch	Mountain	715-276-3726	15	2
St. Joseph Resort	Necedah	608-565-7258	26	3
<u> </u>	Visconsin Dells		30	3
13	Osseo	608-253-2169		1
Stoney Creek RV Resort		715-597-2102	11	
Summer Hideaway RV Campground Resort	Necedah	608-565-3825	26	3
Summit Lake Campground & RV Park	Stone Lake	715-354-7241 T T T	12 T	
T.J.'s Timberline Resort & Campground	Chetek	715-353-2238	9	1
	Tomahawk	715-353-2236	16	2
The Oaks at Bustis Bidge				
The Oaks at Rustic Ridge	Friendship Necedah	608-547-6620	20	3
The Reel Inn RV Campground & Log Lodge		608-565-2262	26	
Thornapple River Campground	Ladysmith	715-532-7034	10	1
Tilleda Falls Campground	Tilleda	715-787-4143	44	4
Tranquil Timbers Camping Resort	Sturgeon Bay	920-743-7115	44	4
Treeland Farm RV Park	Hayward	715-462-3874	10	1
Tunnel Trail Campground	Wilton	608-435-6829	55	5
<u>v v v v v v v</u>	v v v	v v v	V	V
Village Inn on the Lake Hotel & RV Park	Two Rivers	920-794-8818	45	4
Vista Royalle Campground	Bancroft	715-335-6860	20	3
${\color{red} {\sf w}} {\color{gray} {\sf w}}$	v w	w w w	W	w
Wagon Trail Campground LTD	Ellison Bay	920-854-4818	39	4
Wanna Bee Campground & RV Resort, LLC	Visconsin Dells	608-253-3122	30	3
Washington Island Campground Wash	nington Island	920-847-2622	45	4
Waupaca S'more Fun Campground	Waupaca	715-258-8010	45	4
Weaver's Resort & Campground	Pelican Lake	715-487-5217	15	2
Westward Ho RV Resort & Campground	Glenbeulah	920-234-0133	39	4
Whistle Stop Campground	Marshall	608-655-3080	59	6
Whitetail Bluff Camp & Resort, LLC	Cassville	608-725-5577	48	5
Whitetail Ridge Campground/RV Park & Backwoods Sa	loon Sarona	715-469-3309	11	1
Wilderness Campground	Montello	608-297-2002	37	3
Wildlife Campgrounds	Birnamwood	715-449-3617	37	4
Wildwood Campground	Iron River	715-372-4072	10	1
Willow Mill Campsite, LLC	Rio	920-992-5355	29	3
	Visconsin Dells	608-254-4177	30	3
Wisconsin Riverside Resort	Spring Green	608-588-2826	49	5
Wolf River Campground	New London	920-982-2458	41	4
Y Y Y Y Y Y Y	Y Y Y	Y Y Y	Y	
	Visconsin Dells			
-		608-254-2568	36	3
Yogi Bear's Jellystone Caledonia	Caledonia	262-835-2565	57	6
Yogi Bear's Jellystone Park Camp-Resort Door County		920-743-9001	44	4
Yogi Bears Jellystone Fremont	Fremont	920-446-3420	39	4
Yukon Trails Camping & RV Resort L	yndon Station	608-666-3261	22	3

lable Of Contents	
Alphabetical Listing of Towns	4
Alphabetical Listing of Campgrounds	6-7
Indian Head County	8-12
Northwoods 1	3-16
Central Wisonsin River Country 1	7-36
East Wisconsin Waters 3	7-45
Hidden Valleys 4	8-56
Southeastern Wisconsin 5	7-63

Contact Information
For information on circulation, advertising or suggestions:
Lori Severson N22676 US Hwy 53, P.O. Box 228, Ettrick, WI 54627
800-843-1821 • 608-525-2327 • Fax 608-525-2328

#### REGION IDENTIFICATION NUMBER

- 1 most man		-	
INDIAN HEAD COUNTRY	Listing Page	Total Sites	See Ad Page
Bay View Resort INC., Weyerhauser	12	28	
Eagle View RV Camp, Chetek	8	24	
Featherstone RV Park, Birchwood	8	18	
Great River Harbor & Campground, Alma	8	120	
Green Acres Family Campground, LLC, New Auburn	11	98	25
Hixton/Alma Center KOA, Alma Center	8	80	8
Indian Trail Resort, Couderay	9	21	
Lake Chippewa Campground, Hayward	10	229	11
Little Creek Family Campground, Fairchild	9	55	
Log Cabin Resort & Campground, Trego	12	25	
Lost Falls Campground, Black River Falls	8	40	
O'Neil Creek Campground, Chippewa Falls	9	380	
Pine Harbor Campground, Chippewa Falls	9	45	
Red Barn Campground, Shell Lake	12	65	
Scenic View Bar & Campground, Spooner	12	45	
Schatzi's 4 Seasons Resort and Chipmunk Bar & Grill, Wascott	12	77	
Sheps Northshore, New Auburn	11	41	
Stoney Creek RV Resort, Osseo	11	192	12
Summit Lake Campground & RV Park, Stone Lake	12	45	
T.J.'s Timberline Resort & Campground, Chetek	9	23	
Thornapple River Campground, Ladysmith	10	25	
Treeland Farm RV Park, Hayward	10	75	10
Whitetail Ridge Campground/RV Park & Backwoods Saloon, Sarona	11	125	
Wildwood Campground, Iron River	10	25	

#### **ALMA**

GREAT RIVER HARBOR & CAMPGROUND, S2221 State Hwy 35,

Alma, 54610, 608-248-2454, 608-248-3393 Fax: 608-248-2454

www.greatriverharbor.com, Email: greatriverharbor@aol.com, Season: May - October, Owner/Manager: Hale & Janet Evans, Driving Directions: 3 miles South of Alma on Hwy 35, (located on mile marker 747.9 on the Mississippi),

2019 Rate Range: \$35.00 per night

Fun 'n the Sun Houseboat

Sites and Services: 120 Total Sites, Dump station, Free showers, Offsite storage, LP gas, Groceries, Public phone, Restaurant/Bar, WIFI/Hot Spots, Wood for sale, Credit cards accepted

Recreation: Playground, Game room, Fishing, Bait, Boat launch, Fish cleaning house, Trails, Planned activities

To Rent: Housekeeping rentals, Motorized Watercraft, Non-motorized watercraft, Pontoons, Fishing boats and houseboats

Nearby: Golf courses, Winery Restrictions: Reservations Required

#### **ALMA CENTER**

HIXTON/ALMA CENTER KOA, N9657 State Hwy 95, Alma Center, 54611 715-964-2508, 800-562-2680, www.hixtonkoa.com, Email: hixton@koa.com, Season: 5/1 to 10/27, Owner/Manager: John & Debbie Bierbach

Driving Directions: I-94 exit 105, turn left on Hwy 95, go 3.7 miles campground is on left, 2019 Rate Range: \$25.00 - \$55.00

#### WACO Satisfaction Guarantee - Peaceful and Beautiful

Limited Accessibility for people with disabilities. Please call for specifics.

Sites and Services: 80 Total Sites, 42 Full Hookups, 28 Water/Elec Hookups, Dump station, Free showers, Offsite storage, Laundry, Cable/tv/hookup, WIFI/Hot spots, Wood for sale, Credit cards accepted

Recreation: Swimming pool, Catch & release fishing pond for kids, Playground,

Pavilion/Rec hall, Wagon rides, Jumping pillow, Gaga ball, Dog park **To Rent:** Sleeping cabins, Deluxe Cabins w/bathroom, Teepee, Bikes Nearby: Boating, Canoeing, Fishing, Hiking, Antique malls, Casino

Restrictions: Quiet Time: 10 PM - 8 AM

GPS Coordinates: Lat: 44.42090789289679 Long: 90.95048904418945

See ad this page

#### BIRCHWOOD

FEATHSTONE RV PARK, W650 Granite Rd, Birchwood, 54817

715-354-3610, www.featherstonervpark.com, Season: May - October Email: info@featherstonervpark.com, Owner/Manager: Gail Edwardson & Rick Oswalt, Driving Directions: from Hwy 53N, take Cty Rd V East, approx. 6 miles, left on Hwy 48 E 4 miles, turn right on Loch Lomond Rd, 2 blocks, turn right on Granite Rd, 2019 Rate Range: \$24.00 - \$26.00

#### **WACO Satisfaction Guarantee**

Sites and Services: 18 Total Sites, 18 Full Hookups, 17 Pull Throughs, 11 Seasonal Sites, 7 Overnight Sites, Free Showers, Offsite storage, WIFI/Hot Spots, Wood for sale

Recreation: Playground, ATV trails, Direct ATV Trail Access Nearby: Nearby ATV trail-direct access, Golf course and Lakes

#### **BLACK RIVER FALLS**

LOST FALLS CAMPGROUND, N2974 E. Sunnyvale Rd., Black River Falls, 54615, **715-284-7133, 800-329-3911, www.lostfalls.com,** Email: info@lostfalls. com, Season: Memorial Day Weekend thru Sept., Owner/Manager: Aaron & Shannon Lachmiller, Driving Directions: I-94 West on State Hwy #54, 11 miles to E Sunnyvale Rd, 2019 Rate Range \$30.00 -\$40.00

WACO Satisfaction Guarantee - Grassy, Semi- wooded, Riverside

Sites and Services: 40 Total Sites, 12 Full Hookups, 9 Water/Elec Hookups, 3 Elec Only Hookups, 1 Pull Throughs, Free Showers, Wood for sale, Credit cards accepted Recreation: Swimming beach, Playground, Pavilion/Rec hall, Fishing, Trails, Bad mitten, Volleyball, Horse-shoes, Butterfly habitat

To Rent: Housekeeping rentals, Non-motorized Watercraft, Tubes, Kayaks, Canoes,

Nearby: Golf, Casino, Outdoor water park

**Restrictions:** Quiet Time: 11 PM - 7 AM, No Pets or Smoking in Cabins, Pets permitted in campsites, Pet deposit required

#### CHETEK

EAGLE VIEW RV CAMP, W16270 Ctv Rd D & F, Chetek, 54728 715-924-3515, 715-642-1391, Fax: 715-924-3515, Season: May- Mid October, www.eagleviewrvcampllc.com, Email: jmhh@centurytel.net, Owner/Manager: Jim & Kathy Shultz, Driving Directions: From Eau Claire, WI Hwy 53 N, Chetek exit, Cty I right, follow to Cty D right, 8 miles to Rusk County-to campground on left 2019 Rate Range: \$30.00

WACO Satisfaction Guarantee - New Park, Rural Setting

Sites and Services: 24 Total Sites, 24 Full Hookups, 1 Pull Throughs, 20 Seasonal Sites, 4 Overnight Sites, Free showers, Laundry, WIFI/Hot spots, Wood for sale Recreation: Playground, Pavilion/Rec hall, Game room, Trails, Mini golf

To Rent:: Sleeping cabins, Housekeeping rentals

Nearby: Dining, Golf, Fishing

Restrictions: Quiet Time: 10:30 PM - 7:30 AM Pets on Leash

# Alma Center On Historic Silver Mound. An Award Winning Quiet Country Campground

AKA SILVER MOUND CAMPGROUND Black River Country - Jackson County - I-94 Exit 105

Jumping Pillow / Pool / Playground / Gaga Ball / WIFI / Cable

Sewer Hookups / Ex-Long Pull Thru Sites 48 Acres of beautiful woods, meadow, birds & flowers, Shaded level sites, Secluded tent sites, Pavilion, Immaculate KOA Facilities, Hot Showers & Restrooms, Laundry, Store, Saturday Hay Ride - Ice Cream Social \$ - Dog Park

A Great Place to Meet Friends

10% Discount with KOA Value Kard - Buy One Here!

John & Debbie Bierbach • N9657 State HWY. 95 • Alma Center, WI 54611 • 7 1 5 - 964 - 2508 • 1-800-562-2680



Melcome

www.hixtonkoa.com



# JOIN THE WINNING TEAM!

### **ASTRA** drives your business with precision accuracy!

- View Availability By Grid & Park Map
- Strong Financial & Accounting Capabilities
- Integrated Point Of Sale
- Real Time Reservations Online
- **Advanced Rate Schemes**
- Recurring Charge Billing
- Cloud or Locally Hosted Options
- Mac or Windows Operating Systems
- Backed by an amazing Support Team
- Over 20 Years In The Camping Industry



campgroundmanager.com or CALL 1.800.547.9147

#### T.J.'s TIMBERLINE RESORT & CAMPGROUND, 1189W N. Potato

Lake Road, Chetek, 54728, 715-353-2238, www.tjtimberline.com, Season: May - Sept, Email: jim@tjtimberline.com, Owner/Manager: Deb & Jim Sterchy, Driving Directions: Just 13 miles East of Chetek take Hwy D East to County Road F on North Potato Lake Road,

2019 Rate Range: \$25.00 camping day, \$450.00 - week cabins

**WACO Satisfaction Guarantee - Lakeshore Camping** 

Sites and Services: 23 Total Sites, 23 Water/Elec Hookups, 17 Seasonal Sites, 6 Overnight Sites, Pay showers, Restaurant/Bar, Snack bar, WIFI/Hot Spots, Wood for sale, ATM

**Recreation:** Fishing, Bait, Boat launch, Fish cleaning house, ATV trails To Rent: Housekeeping rentals, Motorized watercraft, Non-motorized watercraft, Nearby: Casino, golf, restaurants

#### **CHIPPEWA FALLS**

O'NEIL CREEK CAMPGROUND, 14912 105th Ave, Chippewa Falls, 54729 715-723-6581, Fax: 715-832-0740, www.oneilcreek.com, Season: 4/15 to 10/15, Email: office@oneilcreek.com, Owner/Manager: Joe & Geri Walter, Driving Directions: OCC is located approximately 1 mile east of Hwy 124 and approximately 1 mile west of hwy. 178, look for entrance sign. 2018 Rate Range: \$40.00 - \$58.00 Family, Big-Rigs, Swimming, Concessions

Limited Accessibility for people with disabilities. Please call for specifics.

Sites and Services: 380 Total Sites, 26 Full Hookups, 72 Water/Elec Hookups, 10 Pull Throughs, 270 Seasonal Sites, 110 Overnight Sites, Dump Station, Free showers, LP gas, Groceries, Ice, Laundry, Snack bar, WIFI/Hot Spots, Wood for sale, ATM, Credit cards accepted

Recreation: Swimming beach, Playground, Pavilion/rec hall, Wagon rides, Jumping pillow, Outdoor movies, Space ball, Fishing, Bait, Themed weekends, Planned activities, Lighted train ride, Gaga ball, Jump shot, Mini golf, Arcade, Peddle carts, Volleyball, Walking trails

To Rent: Sleeping cabins, Rentals w/bathroom, Rentals w/kitchenette, Rustic cabins, Non-motorized watercraft, Tubes, Golf carts, Travel trailer, Kayak

Nearby: Leinenkugel's, Lake Wissota, Tube Float, Country and Rock Fest, NS Fair, **UWEC** 

Restrictions: Quiet time: 10:30 PM – 8:00 AM, Valid license to operate golf cart and must be21 years old, No Pitbull's Rottweilers or Dobermans

GPS Coordinates: Long: 44°995184 Lat: 91°367716

PINE HARBOR CAMPGROUND, 7181 185th Street, Chippewa Falls, 54729

715-723-9865, www.pineharborcampground.com, Season: May to

Mid-October, Email: pineharborcampground@yahoo.com, Owner/Manager: Brett Bullock, Driving Directions: from West take exit 80 off from Hwy 29 to 190th St. follow signs, 2019 Rate Range: \$24.00 - \$31.00

Spacious, Open, Wooded sites

Indian Head Country • 2019

Sites and Services: 45 Total Sites, 10 Pull Throughs, 20 Seasonal Sites, 26 Overnight Sites, Dump station, Free showers, Laundry, WIFI/Hot Spots, Wood for sale

Recreation: Playground, Pavilion/Rec hall, Trails, Themed weekends

Nearby: Water access, Groceries & L.P. gas Restrictions: Quiet Time: 11:00 PM to 8:00 AM GPS Coordinates: Lat: 44.947099, Long: -91.297279

#### **COUDERAY**

INDIAN TRAIL RESORT, 7431N Flowage Road, Couderay, 54828

715-945-2665, www.indiantrailresort.com, Season: Opening Fishing - Columbus Day, Email: indiantrailresort@yahoo.com, Owner/Manager: John & Brenda Dettloff, Driving Directions: from Hayward 13 miles E CR B, then 8 miles S on CR CC to New Post left on Flowage Rd 2 miles to dead end,

2019 Rate Range: Seasonal \$1875.00 - \$2100.00

**Well Kept - Historic Resort** 

Sites and Services: 21 Total Sites, 3 Full Hookups, 18 Elec Only Hookups, 1 Pull Throughs, 20 Seasonal Sites, 1 Overnight Sites, Free Showers, Restaurant/Bar, Snack bar, WIFI/Hot Spots, Worship service

**Recreation:** Swimming beach, Playground, Fishing, Bait, Boat launch, Fish cleaning house, Trails, ATV trails, Swing set, Free paddle boats, Free canoes, Fat bike/hiking trails nearby, One mile from ATV trail, Picnic Table, Bench Swings, Dock-side gas/oil, Boating, Star gazing, Wildlife viewing, Fire pit, Free firewood

To Rent: Sleeping cabins, Rentals w/bathroom, Rentals w/kitchenette, Rentals ADA compliant, Housekeeping rentals, Motorized Watercraft, Non-motorized Watercraft, Motel rooms common bathroom

Nearby: National Freshwater Fishing Hall of Fame, 100's of miles of biking & hiking trails, Golf courses, Shopping downtown Hayward

Restrictions: Reservations Required, Quiet Time: 11PM - 8AM, No fireworks

GPS Coordinates: 45.8993N, 91.1608W

#### **FAIRCHILD**

LITTLE CREEK FAMILY CAMPGROUND, 627 Tioga Rd, Fairchild, 54741

715-533-8594, www.littlecreekcampgroundfairchild.com, Season: May -

October, Email: littlecreekcampgroundfairchild@gmail.com, Owner/Manager: James & Vicki Littlefair, Driving Directions: From I-94, Osseo exit 88. E on Hwy 10 for 12 miles. Left on Humbird, right on E Main, left on Camp rd., right on Tioga.

WACO Satisfaction Guarantee - Family-Friendly, ATV, Swim Pond

Limited Accessibility for people with disabilities. Please call for specifics.

Sites and Services: 55 Total Sites, 55 Full Hookups, 4 Pull Throughs, 39 Seasonal Sites, 16 Overnight Sites, Dump station, Pay showers, Offsite storage, Groceries, Laundry, Restaurant/Bar, WIFI/Hot Spots, Wood for sale, Credit cards accepted

Recreation: Swimming beach, Pond, Playground, Pavilion/Rec Hall, Game room, Wagon Rides, ATV trails, Snowmobile trails, Themed weekends, Planned activities

To Rent: Sleeping cabins, Rentals w/bathroom, Rentals w/kitchenette, Bikes

Nearby: ATV Trails, Golfing, Fishing Restrictions: Quiet Time: 10PM - 7AM

#### **HAYWARD**

LAKE CHIPPEWA CAMPGROUND, 8380 N. County Road CC,

Hayward, 54843, 715-462-3672, www.lakechip.com, Email: info@lakechip.com, Season: 5/1-11/1, Owner/Manager: Don & Judy Robinson, Driving Directions: from Hayward 13 miles E on CR B, then 5 miles S on CR CC,

2019 Rate Range: \$24.00 -\$53.00

WACO Satisfaction Guarantee - Wooded, Lakeside Family Camping

Sites and Services: 229 Total Sites, 145 Full Hookups, 84 Water/Elec Hookups, 20 Pull Throughs, 95 Seasonal Sites, 134 Overnight Sites, Dump station, Pay showers, Offsite storage, LP gas, Groceries, Laundry, Snack bar, WIFI/Hot Spots, Wood for sale, ATM Recreation: Swimming beach, Playground, Ball diamond, Game room, Fishing, Bait, Boat launch, Fish cleaning house, Trails, Water Wars, Volleyball, Basketball, Boating, Mini golf, Horse shoes

To Rent: Sleeping cabins, Rentals w/bathroom, Rentals w/kitchenette, Rentals ADA compliant, Motorized watercraft, Non-motorized watercraft, Tubes, Pedal carts, Golf carts, Paddleboards, Paddleboats, Canoes, Kayaks

Nearby: Attractions in Hayward, Biking, Golf course and Hiking trails

Restrictions: Quiet Time: 11 PM

GPS Coordinates: Lat: 45.93682568615142, Long: -91.1938726902008

See ad page 11

TREELAND FARM RV PARK, 10138 W County Road B, Hayward, 54843 715-462-3874, Fax: 715-462-9286, www.treelandresorts.com, Season: 5/1 - 10/15, Email: treelandresorts@gmail.com, Owner/Manager: Cheryl, Harold, Jan, Tyler, Tatum & Mallory Treeland, Driving Directions: 16 Miles East of Hayward on Highway "B", 2019 Rate Range: \$42.00 - \$67.00

WACO Satisfaction Guarantee - Premium Full Hook-up Sites

Limited Accessibility for people with disabilities. Please call for specifics. Sites and Services: 75 Total Sites, 75 Full Hookups, 70 Pull Throughs, 40 Seasonal Sites, 35 Overnight Sites, Dump station, Free showers, Offsite storage, LP gas, Groceries, Laundry, Public Restaurant/Bar, Snack bar, WIFI/Hot spots, Wood for sale, ATM, Credit cards accepted

Recreation: Swimming pool, Swimming beach, Playground, Pavilion/Rec hall, Game room, Outdoor movies, Fishing, Bait, Boat launch, Fish cleaning house, Trails, Planned activities, Tot's Fishing Trips, Kid's games

To Rent: Sleeping cabins, Rentals w/bathroom, Rentals ADA compliant, Housekeeping rentals, Motorized Watercraft, Non-motorized watercraft, Tubes, Pedal carts, Golf carts, Pontoons, Fishing rigs, Kayaks, Paddle boats

Nearby: Chippewa Flowage, National Freshwater Fishing Hall of Fame, Hayward's Main Street Shopping

Restrictions: Reservations Required, Quiet Time: 11 PM - 8 AM, No Fireworks. GPS Coordinates: Lat 45.98237 Long -91091193406 - See ad this page

#### **IRON RIVER**

WILDWOOD CAMPGROUND, 9505 Wildwood Campground Rd, Iron River, 54847, 715-372-4072, Email: wildcamp@cheqnet.net, Season: May - October Owner/Manager: Carl & Sandy Westlund, Driving Directions: from wayside on U.S. 2, South 3/4 mile on Wayside Rd, turn left on Wildwood Campground Rd 2019 Rate Range: \$25.00 + tax

WACO Satisfaction Guarantee - Shaded, lakeside, secluded, families Sites and Services: 25 Total Sites, 5 Full Hookups, 19 Water/Elec Hookups, 2 Pull Throughs, 11 Seasonal Sites, 14 Overnight Sites, Dump station, Free showers, WIFI/Hot Spots, Wood for sale

Recreation: Swimming beach, Playground, Fishing, ATV trails

Nearby: Apostle Islands, ATV trails, Water falls

#### **LADYSMITH**

THORNAPPLE RIVER CAMPGROUND, N6599 Hwy 27, Ladysmith, 54848 715-532-7034, Email: nozinabook@yahoo.com, Season: 5/1 to 10/13, Owner/ Manager: Thomas Kenny & Crystal Loesch, Driving Directions: 4 miles North of Ladysmith on Hwy 27, 2019 Rate Range: \$25.00 - \$30.00

WACO Satisfaction Guarantee - Wooded Large sites, Quiet

Limited Accessibility for people with disabilities. Please call for specifics.

Sites and Services: 25 Total Sites, 3 Full Hookups, 22 Water/Elec Hookups, 8 Pull Throughs, 10 Seasonal Sites, 15 Overnight Sites, Dump station, Free showers, Offsite storage, Wood for sale

**Recreation:** Fishing, Trails, ATV trails

To Rent:: 2 28ft campers

Nearby: Golf, Restaurants, Shopping

Restrictions: Reservations required, Quiet Time: 11pm, Dogs welcome on leash



#### Wisconsin Camping Rentals

Wisconsin Camping Rentals is here to help you find your next vacation hotspot to make more family memories, all while enjoying the amenities and comforts of

www.wisconsincampingrentals.com 608-525-2327





**LAKE CHIPPEWA CAMPGROUND** 8380 N.County Rd. CC Hayward, WI 54843 (715)462-3672www.lakechip.com info@lakechip.com

#### **CAMPSITES**

100 wooded acres with sites for everything from tents to motor coaches. Lakeside, off lake, pull through, sewer hook-up, water and electric...

#### **ACTIVITIES**

15,300 acre lake, excellent fishing. sandy beach, sports, playground, minigolf, water skiing, biking, game room...

#### **AMENITIES**

modern bath houses, campstore & snack bar, bait shop, laundry, ATM, docks, boat launch, marine gas, l.p. fill & exchange...

#### **RENTALS**

travel trailers, park models. camper cabin, boats, pontoons, kayaks, canoes, paddleboards, paddleboats, golf carts and more...

#### **NEW AUBURN**

GREEN ACRES FAMILY CAMPGROUND, LLC, 30714 152nd Street, New Auburn, 54757, 715-967-2067, www.wigafc.com, Email: info@wigafc.com, Owner/Manager: Kevin & Angela Pratt. Driving Directions: Hwy 53 Exit 118 onto CR-M to WI-40N, turn right on Sand Lake Rd-152nd St to 2nd campground on right: or US 8 to WI-40S, turn left onto Sand Lake Rd-152nd St, 2nd campground on right: or US 27 to CR-M, turn right onto 152nd St to 1st campground on left, 2019 Rate Range: \$49.00 - \$57.00

### **WACO Satisfaction Guarantee - Unique Northwestern Wisconsin**

Sites and Services: 98 Total Sites, 98 Full Hookups, 69 Seasonal Sites, 37 Overnight Sites, Free Showers, Offsite storage, LP gas, Public Phone, WIFI/Hot Spots, Wood for sale, Credit cards accepted

Recreation: Swimming Pond/Beach/Pavilion, Frog/Casting pond, Playground (ages 5-12), Large Rec hall/Arcade, Outdoor movies, ATV & Snowmobile trails, Planned activities, Gaga Ball pit, Sand volleyball, 1/2 Court basketball pad, Camp store

To Rent: Cabin w/kitchenette & short loft, Pedal carts

Nearby: Eau Claire, Chippewa Falls, Sand Lake, Blue Diamond Recreational Area, 30 Lakes w/in 30 min

Restrictions: Quiet Time: 11:00 PM - 8:00 AM, Pets allowed - must be leashed, Breed restrictions (see website/policy)

GPS Coordinates: Lat: N45°17.2438 Long: 91°22.1069

SHEPS NORTHSHORE, N1033 HIGHWAY 40, New Auburn, 54757

715-868-2504, Owner/Manager: Shepler, Randy & Mary

Sites and Services: 41 Total Sites

Recreation: Playground, Bait, Fish cleaning house, ATV trails, Snowmobile trails Restrictions: Quiet Time: 11:00 PM



Access the WACO website from you smart phone with any OR reader app.



vw.wisconsincampgrounds.com

#### **OSSEO**

STONEY CREEK RV RESORT, 50483 Oak Grove Rd. Osseo, 54758 715-597-2102, www.stoneycreekrvresort.com, Season: 4/1 to 11/1,

Email: info@stoneycreekrvresort.com, Owner/Manager: Brian & Deneen Pedersen & Joyce Stenklyft, Driving Directions: from I-94 and Hwy 10 E intersection, go 50' turn R or South on Oak Grove Rd by Dairy Queen - go 3 long blocks - We are on the right, 2019 Rate Range: \$35.00 - \$65.00

#### WACO Satisfaction Guarantee - Big Rigs, Blacktop roads

Sites and Services: 192 Total Sites, 81 Full Hookups, 31 Water/Elec Hookups, 16 Pull Throughs, 64 Seasonal Sites, 110 Overnight Sites, Dump station, Pay showers, Groceries, Laundry, Cable/tv/hookup, Snack bar, WIFI/Hot Spots, Wood for sale, ATM, Credit cards accepted

Recreation: Swimming pool, Playground, Game room, Wagon rides, Jumping pillow, Skate park, Fishing, ATV trails, Themed weekends, Planned activities, Train rides, Laser tag, Full time activity director, Gaga ball

To Rent: Sleeping cabins, Rentals w/bathroom, Rentals w/kitchenette, Rentals ADA compliant, Golf carts

Nearby: Stockman's, Amish Tours, Cheese Houses.

Restrictions: Quiet Time: 11PM - 7AM, No Rottweilers, Pit Bulls, Dobermans or mix thereof. No pets in cabins

GPS Coordinates: N 44 34.504, W 091 11.792 - See ad page 12

#### SARONA

#### WHITETAIL RIDGE CAMPGROUND/RV PARK & BACKWOODS SALOON

N753 Shallow Lake Rd, Sarona, 54870, 715-469-3309, Fax: 715-469-3421,

www.whitetailridgecampground.com, Email: whitetailcamp@centurytel.net, Owner/Manager: Jeff & Tammy Gagner, 2019 Rate Range: \$1060.00 Seasonal

#### WACO Satisfaction Guarantee - Large open & wooded sites

Sites and Services: 125 Total Sites, 125 Water/Elec Hookups, 3 Pull Throughs, 114 Seasonal Sites, 11 Overnight Sites, Dump station, Offsite storage, Restaurant/Bar, WIFI/Hot Spots, Wood for sale, ATM, Credit cards accepted

Recreation: Pond, Playground, Pavilion/Rec hall, Game room, Fishing, Bait, Trails, ATV trails, Themed weekends, Planned activities

Nearby: Beautiful sandy beach, several lakes minutes away, ATV/snowmobile trail









- Large, Big Rig Friendly RV Sites
- Cabin Rentals
- **Seasonal Sites**
- **On Site Store**
- **Laundry Facilities**
- **Wi-Fi Hot Spots**
- **Pool & Kiddie Pool**
- **Skatepark**
- **Volleyball & Basketball Courts**
- **Catch & Release Fishing Pond**

- Jumping Pillow
- Mini Golf
- 🗸 Laser Tag
- 🧪 Foam Fun
- 🌽 Gagaball
- 🧪 Train & Wagon Rides
- Homemade Donuts
- Morey the Moose
- Themed Weeks/Weekends
- Activities 7 days a week!









#### **SHELL LAKE**

RED BARN CAMPGROUND, W6820 Co. Hwy B, Shell Lake, 54871 715-468-2575, www.redbarncampground.com, Season: Mid-May - early Oct, Email: redbarncampground@yahoo.com, Owner/Manager: Lee & Dotty Swan, Driving Directions: from Shell Lake, 2 miles east of Shell Lake on County Hwy B, from "53", 2 1/2 miles west of 53 on County Hwy B toward Shell Lake, 2019 Rate Range: \$31.00

#### WACO Satisfaction Guarantee - Family, Quiet, Country, Farm Pets Limited Accessibility for people with disabilities. Please call for specifics.

Sites and Services: 65 Total Sites, 42 Full Hookups, 5 Pull Throughs, 35 Seasonal Sites, 30 Overnight Sites, Free showers, Offsite storage, WIFI/Hot Spots, Wood for sale

Recreation: Playground, Pavilion/Rec hall, Trails, ATV trails, Mini golf, Wagon rides, Planned activities

Nearby: 3 Golf Courses, ATV trails, Shell Lake Beach Area, and Shell Lake Arts Center Restrictions: Quiet Time: 11 PM to 8 AM, No aggressive pets

GPS Coordinates: Latitude: 45.754468, Longitude: -91.883186

#### **SPOONER**

SCENIC VIEW BAR & CAMPGROUND, 24560 Scenic View Ln., Spooner, 54801, **715-468-2510**, www.scenicviewcampground.com, Season: 5/1 - 10/1, Email: scenicview@centurytel.net, Owner/Manager: Carol Haseltine, Driving Directions: from Spooner, 9 miles W on Hwy 70, 2019 Rate Range: \$25.00 -\$40.00 Good fishing, good swimming

Sites and Services: 45 Total Sites, 5 Full Hookups, 2 Pull Throughs, 30 Seasonal Sites, 15 Overnight Sites, Dump station, Pay showers, Offsite storage, Groceries, Public restaurant/Bar, Snack bar, Wood for sale, ATM, Credit cards accepted

Recreation: Swimming beach, Playground, Fishing boat launch, Fish cleaning

house, Trails, Planned activities, On Poquette Lake To Rent: Rentals w/bathroom, Motorized Watercraft,

Nearby: Golf, supper clubs, antique & specialty shops

Restrictions: Quiet Time: Midnight

#### STONE LAKE

SUMMIT LAKE CAMPGROUND & RV PARK, 3730 N Marsh Lake Rd, Stone Lake, 54876, **715-354-7241**, Fax: 715-354-7250, Season: May - October, www.summitlakegamefarm.com, Email: phil@summitlakegamefarm.com, Owner/Manager: Phillip Johnson, 2019 Rate Range: Vary from \$20 - \$35 Sites and Services: 45 Total Sites, 33 Full Hookups, 12 Elec Only Hookups, Dump station, Pay showers, Laundry, Restaurant/Bar, WIFI/Hot Spots, Wood for sale, ATM, Credit cards accepted

Recreation: Swimming beach, Playground, Fishing boat launch, Fish cleaning house, Trails, ATV trails, Snowmobile trails, Sporting Clays

To Rent: Sleeping cabins, Rentals w/bathroom, Rentals w/kitchenette, Non-motorized watercraft, Kayaks & Paddle boards

#### **TREGO**

WWW.STONEYCREEKRVRESORT.COM

LOG CABIN RESORT & CAMPGROUND, N7470 Log Cabin Drive, Trego, 54888, **715-635-2959**, **www.logcabin-resort.com**, Season: 5/1 to 10/1, Owner/Manager: Tim and Christy Davis, Driving Directions: from Spooner, Hwy 53 N & 63 N, 5 miles, Hwy 63 N in Trego, immediate 1st drive (Log Cabin Drive) on left, 2019 Rate Range: \$39.00 - \$44.00, Camping: \$75.00 - \$235.00 Cabins

#### **Clean Family River Fun**

Sites and Services: 25 Total Sites, 3 Full Hookups, 25 Water/Elec Hookups, 1 Pull Through, 5 Seasonal Sites, 20 Overnight Sites, Dump Station, Pay showers, WIFI/Hot Spots, Wood for sale, Credit cards accepted

Recreation: Swimming beach, Pond, Playground, Pavilion/Rec Hall, Fishing, ATV trails, Spray park, Inflatable play park, Sauna, Dunk tank

To Rent: Sleeping cabins, Housekeeping rentals, Non-motorized Watercraft, Tubes, Pedal carts, Canoes, Kavaks

Nearby: Hayward, Train Ride, Mini golf/go cart Restrictions: Ouiet Time: 11 PM - 8 AM **GPS Coordinates:** 45.9060 N, 91.8257 W

#### WASCOTT

#### SCHATZI'S 4 SEASONS RESORT and CHIPMUNK BAR & GRILL

16095 S Chipmunk Hollow Rd, Wascott, 54890, 715-466-4095, Season: Year-Round, wwwschatzisresort.com, Email: goodtimes@schatzisresort.com, Owner/Manager: Mark & Michele Johnson, Driving Directions: from the North 45 miles South of Superior/Duluth. From State Hwy 53 at Wascott (between Gordon & Minong) take Douglas County Rd "T" West-Hollow Rd Go North (Right) 1 Mile to end of the road on Cranberry Lake. From the South: 120 miles Northeast of the Twin Cities. From Interstate 35 at Hinkley take Hwy 48 East5 miles to Danbury Head North (left) on Hwy 35,23 miles to county road T Head East (right) 13 miles to S Chipmunk Hollow Rd. Head North left 1 mile to end of rd. at Cranberry Lake. 2019 Rate Range: \$1800 Seasonal

#### WACO Satisfaction Guarantee - Cabins available year round

Sites and Services: 77 Total Sites, 77 Full Hookups, 77 Seasonal Sites, Pay showers, Restaurant/Bar, WIFI/Hot Spots, ATM, Credit cards accepted

Recreation: Swimming pool, Playground, Pavilion/Rec hall, Game room, Fishing, Fish cleaning house, Trails, ATV trails, Snowmobile trails, Splash pad, Fall colors, Amazing views. Gas/Groceries 1 mile

To Rent: Rentals w/bathroom, Rentals w/kitchenette on ATV Trails #3, Cabins available vear round

**Nearby:** National Forests, Golf, Casinos

Restrictions: Reservations Required, Quiet Time: 11:00 pm - 9:00 am, Sorry, no pets in cabins

GPS Coordinates: Lat: 46.181412, Long: 91.930512

#### WEYERHAUSER

**BAY VIEW RESORT INC.,** W14045 Highway D, Weyerhauser, 54895

Owner/Manager: Alan and Linda Grefsheim

Sites and Services: 28 Total Sites

NORTH WOODS	Listing Page	Total Sites	See Ad Page
Arbor Vitae Campground, Arbor Vitae	13	114	
Buckatabon Lodge, Conover	13	61	
Camping In The Clouds, Florence	14	50	
Chain O' Lakes Rsrt Prk & Cmpgrnd, Eagle River	13	193	
Christian's Campground, Pelican Lake	15	25	
Diamond Lake Campground, Porterfield	15	64	14
Great Northern Campground, Gleason	14	53	
Heaven's Up North Campground, Lakewood	14	116	13
Hi Pines Campground, Eagle River	14	80	
Hiles Pine Lake Campground, Hiles	14	80	
Indian Shores Resort, Woodruff	16	182	16
Keyes Lake Campground	14	49	
Lake George Campsite, Rhinelander	15	37	
Lynn Ann's Campground, St. Germain	16	90	
Maple Heights Campground, Lakewood	15	115	
McCaslin Mountain Campground, Silver Cliff	15	64	
Patricia Lake Campground, Minocqua	15	100	14
Pelican Lake Campground, Pelican Lake	15	100	
Peshtigo River Campground, LLC, Crivitz	13	112	
Silver Cliff Camp, Silver Cliff	15	40	
Spur of the Moment Ranch, Mountain	15	5	25
Terrace View Campsites, Tomahawk	16	42	
Weaver's Resort & Campground, Pelican Lake	15	47	



#### **ARBOR VITAE**

ARBOR VITAE CAMPGROUND, 10545 Big Arbor Vitae Drive, Arbor Vitae, 54568, **715-356-5146**, www.arborvitaecampground.com, Season: 5/1-10/15, Email: avc@arborvitaecampground.com, Owner/Manager: Don Allen & Mary Watson, Driving Directions: From Minocqua, on Hwy 51, North to Hwy 70 East, 1 1/2 miles to Big Arbor Vitae Dr., 1/2 mile to campground, 2019 Rate Range: Campsites \$28.00 - \$30.00, Cabin Weekly Rate \$488.00

**Shaded and Open Sites** 

Limited Accessibility for people with disabilities. Please call for specifics.

Sites and Services: 114 Total Sites, 22 Full Hookups, 6 Water/Elec Hookups, 12 Elec Only Hookups, 10 Pull Throughs, 62 Seasonal Sites, 47 Overnight Sites, Dump station, Free Showers, Offsite storage, Groceries, WIFI/Hot Spots, Wood for sale, Credit cards accepted

Recreation: Playground, Fishing, Bait, Boat Launch, Fish Cleaning House, Trails, Lake, Swimming Pier, Water Skiing, Jet Skiing

To Rent: Sleeping cabins, Rentals w/bathroom, Motorized Watercraft, Non-motorized Watercraft, Agua-Cycle, Winter Cabins Available

Nearby: Lakes, Restaurant/Bar, Trails, Shopping Restrictions: Quiet Time: 11:00 PM to 8:00 AM GPS Coordinates: N45°55′03.4"-LW089°39′23.4"

#### **CONOVER**

BUCKATABON LODGE AND LIGHTHOUSE INN, 5630 Rush Rd., Conover, 54519, 715-479-4660, www.buckatabon.com, Email: info@buckatabon.com, Season: 5/1 to 10/15, Owner/Manager: The Boehm Family, Driving Directions: from Hwy 45 N to Hwy K, W to East Buckatabon Rd, to Rush Rd, 2019 Rate Range: \$25.00 - \$32.00

#### **WACO Satisfaction Guarantee - Shaded and Open Sites**

Limited Accessibility for people with disabilities. Please call for specifics.

Sites and Services: 61 Total Sites, 51 Full Hookups, 10 Water/Elec Hookups, 2 Pull Throughs, 51 Seasonal Sites, 10 Overnight Sites, Free Showers, Restaurant/Bar, Wood for sale, Wi-Fi/Hot spots

Recreation: Swimming beach, Playground, Game room, Fishing, Bait, Boat Launch, Fish Cleaning House, ATV trails, Bike Trails

To Rent: Housekeeping rentals, Motorized Watercraft, Non-motorized Watercraft, Pontoon boat, Boats, Motors

Nearby: Dining, Casino, Children's Museum

Restrictions: Reservations Required, Quiet Time: 11 PM - 7 AM

#### **CRIVITZ**

PESHTIGO RIVER CAMPGROUND, LLC, W7948 Airport Rd, Crivitz, 54114 715-854-2986, www.peshtigorivercampground.com, Season: 5/1 to 10/15, Email: info@peshtigorivercampground.com, Owner/Manager: John, Gloria & Chad Wocelka, Driving Directions: 2 miles South of Crivitz on Hwy 141 and Airport Road

2019 Rate Range: \$24.00 - \$39.00

#### **WACO Satisfaction Guarantee - Shaded and Open sites**

Limited Accessibility for people with disabilities. Please call for specifics.

Sites and Services: 112 Total Sites, 13 Full Hookups, 13 Pull Throughs, 38 Seasonal Sites, Dump Station, Free Showers, Laundry, Snack bar, WIFI/Hot Spots, Wood for sale, Credit cards accepted

Recreation: Swimming beach, Playground, Pavilion/Rec Hall, Game room, Fishing, Planned activities

To Rent: Sleeping cabins, Tubes, Canoe rentals and Tubing Nearby: Golf courses, Sand beaches, Lake fishing Restrictions: Quiet Time: 10:00 PM No fireworks

#### **EAGLE RIVER**

CHAIN O' LAKES RESORT PARK & CAMPGROUND, 3165 Campground Rd, Eagle River, 54521, 715-479-6708, www.colcamp.com, Season: 5/1 to 10/6, Email: camp@colcamp.com, Owner/Manager: Mike Tinstman, Driving Directions: from Eagle River, 70 E 4 miles to E Cranberry Lake Rd, go South, 2019 Rate Range: \$29.00 - \$34.00

**WACO Satisfaction Guarantee - Mostly Wooded, Many Activities** 

Limited Accessibility for people with disabilities. Please call for specifics.

Sites and Services: 193 Total Sites, 193 Water/Elec Hookups, 171 Pull Throughs, 150 Seasonal Sites, 43 Overnight Sites, Dump Station, Free Showers, Offsite storage, LP Gas, Groceries, Laundry, WIFI/Hot Spots, Wood for sale, Credit cards accepted Recreation: Swimming pool, Playground, Pavilion/Rec Hall, Game room, Fishing, Bait,

Boat Launch, Fish Cleaning House, Campground on the Eagle River Chain of Lakes To Rent: Sleeping cabins, Rentals w/bathroom, Rentals w/kitchenette, Motorized Watercraft

Nearby: Nicolet National Forest, Flea market, Antique stores

Restrictions: Quiet Time: 10 PM - 8 AM GPS Coordinates: N45° 54.872′ W089° 08.578′





#### **Family Campground** for Tents, PopUps & RVs!

We invite you to come camping, to relax and enjoy the beauties of Wisconsin's North Country; the woods, the water, and the wildlife in beautiful Minocqua, WI.

#### **QUALITY CAMPING**

Large, shaded sites · Rain shelter · Hot showers · Laundromat Sanitary dump station · Water/Electric/CATV hookups · Sewer hookups Seasonal Sites available · Wood, Ice & Snacks · WI-FI and LP Gas

#### **RECREATION**

Basketball Court · Fitness Room · Shuffleboard · Horseshoes · Fishing Playground · Beach · Rowboat

#### **NEARBY**

Bearskin Biking Trail · Golf 9 & 18 Holes · Wildlife Park · Horseback Riding Lumberjack Show · Variety of Restaurants · Art, Craft & Gift Shops · Casino

8508 Camp Pinemere Road • Minocqua, WI 54548 • 715-356-3198 info@patricialakecampground.com

HI PINES CAMPGROUND, 1919 US Hwy 45 N., Eagle River, 54521 715-479-9124, Fax: 715-477-0703, www.hipines.net, Season: 5/1 to 10/15, Email: reservations@hipines.net, Owner/Manager: Karen and Mike Kocourek, Driving Directions: 1-mile N of Eagle River on Hwy 45, 2019 Rate Range: \$26.00 - \$43.00

WACO Satisfaction Guarantee - Entire Campground - Handicap Accessible Sites and Services: 80 Total Sites, 40 Full Hookups, 84 Water/Elec Hookups, 56 Pull Throughs, 50 Seasonal Sites, 100 Overnight Sites, Dump Station, Free Showers, Groceries, Laundry, Snack bar, WIFI/Hot Spots, Wood for sale, Credit cards accepted Recreation: Swimming beach, Pond, Playground, Pavilion/Rec Hall, Wagon Rides, Jumping Pillow, Snowmobile trails, Planned activities, Dog park, Volleyball, Waterpark, Kayaks & Paddleboards

To Rent: Sleeping cabins, Rentals w/bathroom, Rentals w/kitchenette,

Nearby: Boat launch, Boat rental, Horseback riding Restrictions: Quiet Time: 11:00 PM - 7:00 AM GPS Coordinates: Lat: 45°945122 Long: 89°248724

#### **FLORENCE**

CAMPING IN THE CLOUDS, 4080 Hwy 2, Florence, 54121, 715-528-5596, 920-422-4315, Owner/Manager: Brian Huth, Driving Directions: From Green Bay; Hwy 41 to 141 to Iron Mnt., Hwy 2 to Florence, 2019 Rate Range: \$18.00 - \$30.00 **WACO Satisfaction Guarantee - Large Wooded Sites** 

Sites and Services: 50 Total Sites, 37 Full Hookups, 16 Water/Elec Hookups, 4 Pull Throughs, 31 Seasonal Sites, 15 Overnight Sites, Dump Station, Free Showers, Laundry, Restaurant/Bar, WIFI/Hot Spots, Wood for sale, ATM, Credit cards accepted

Recreation: Indoor pool, Pond, Playground, ATV trails, Snowmobile trails, Themed weekends, Bar & Restaurant open year-round, Volleyball, Horseshoes

To Rent: Sleeping cabins, Rentals w/bathroom, Rentals w/kitchenette,

Nearby: Waterfalls, River floats, and Lakes **Restrictions:** Reservations Required

KEYES LAKE CAMPGROUND, N4918 Hwy 101, Florence, 54121, 715-528-4907, www.keyeslakecampground.com, Season: Year Round, Email: keyeslakecampground@yahoo.com, Owner/Manager: David Braun and Cindy Laux, Driving Directions: 3 ½ miles south of Florence on State Hwy 101, 2019 Rate Range: \$25.00 - \$34.00 with 2 BOGO FREE-18 hole mini golf passes

WACO Satisfaction Guarantee - Rustic mostly wooded, Family centered Sites and Services: 49 Total Sites, 45 Water/Electric, 28 Seasonal Sites, Dump station, Free showers, LP gas, Groceries, Laundry, Snack bar, WIFI/Hot spots, Wood for sale, Credit cards accepted.

**Recreation:** Swimming Beach, Playground, Fishing, Bait, Boat launch, Fish cleaning house, ATV trails, Snowmobile trails 1000+, Disc golf, Hiking, Biking, Mini golf,

To Rent: Tubes, Kayak, Rustic Cabins

Nearby: Waterfalls, Wild River Tour, Mine Tours, Nature areas, 5 Casinos, Trout streams

Restrictions: Quiet Time: 10PM to 8AM, Reservations recommended

#### **GLEASON**

GREAT NORTHERN CAMPGROUND, N6146 County Road H, Gleason, 54435, 715-623-2267, www.greatnortherncampground.com, Season: May - October, Email: greatnortherncampground@gmail.com, Owner/Manager: Bree & Chad Theilman, Driving Directions: 16 miles NW of Antigo,

2019 Rate Range: \$21.00 - \$36.00 WACO Satisfaction Guarantee - Clean, Friendly, Organized, Relaxing Sites and Services: 53 Total Sites, 38 Water/Elec Hookups, 15 Elec Only Hookups, Dump Station, Pay Showers, Public Phone, Wood for sale, Credit cards accepted Recreation: Swimming beach, Pond, Playground, ATV trails, Sand volleyball, Walking trails, Dog run area

Nearby: Held's Bar, X to C Golf Course & Supper Club, Merry's Berries, MC Festival grounds Restrictions: Quiet Time: 11PM to Daylight

#### HILES

HILES PINE LAKE CAMPGROUND, 8896 W. Pine Lake Rd., Hiles, 54511 715-649-3319, www.campingpinelake.com, Email: hplcamp@frontiernet.net Season: Closed Nov 1 Open May 1 (limited), Owner/Manager: Joan & Bill Ferris Driving Directions: from Jct Hwy 8 & 32 in Crandon, go N on 32 approx 14 miles to West Pine Lake Rd, turn left, go W 1/2 mile To Tee, Turn left 1/2-mile S, 2019 Rate Range: \$22.00 - \$32.00

#### WACO Satisfaction Guarantee - Lakeside, Excellent fishing

Limited Accessibility for people with disabilities. Please call for specifics.

Sites and Services: 80 Total Sites, 21 Water/Elec Hookups, 7 Elec Only Hookups, 50 Seasonal Sites, Dump Station, Free Showers, Offsite storage, Groceries, WIFI/Hot Spots, Wood for sale

Recreation: Playground, Game room, Fishing, Boat launch, Fish cleaning house, Trails, ATV trails, Children's Swimming Beach, Volleyball, Basketball, Horseshoes To Rent: Rentals w/kitchenette, Motorized Watercraft, Non-motorized Watercraft,

Mobile home, RV's, Boats, Motors & Paddle boats

Nearby: Casinos, Golf, ATV trails accessible

Restrictions: Quiet Time: 11:00 PM until 8:00 AM, Pets must be leashed at all times

#### **LAKEWOOD**

HEAVEN'S UP NORTH CAMPGROUND, 18344 Lake John Road,

Lakewood, 54138, 715-276-6556, www.heavensupnorth.com, Email:

heavnsupno@centurytel.com. Season: full 5/15-10/15 limited 10/15-5/15, Owner/ Manager: Wendy Heil, Driving Directions: from Hwy 32 in Lakewood, go 2 miles East on Cty Rd F, go North 3 miles on Lake John Rd., 2019 Rate Range: \$35.00 - \$40.00

#### **Beautiful Wooded Sites**

Sites and Services: 116 Total Sites, 112 Water/Elec Hookups, 4 Elec Only Hookups, 6 Pull Throughs, 85 Seasonal Sites, 31 Overnight Sites, Dump Station, Pay showers, Offsite storage, Laundry, WIFI/Hot Spots, Wood for sale, Credit cards accepted

Recreation: Swimming pool, Playground, Game room, ATV trails, Snowmobile trails, Themed weekends, ATV access from Campground

To Rent: Sleeping cabins, Rentals w/bathroom, Rentals w/kitchenette, Furnished Rentals Available

Nearby: Nicolet National Forest, Northern Lights Bingo & Casino, River Rafting Restrictions: Reservations Required, Quiet Time: 10 PM - 8 AM



MAPLE HEIGHTS CAMPGROUND, 16091 Chain Lake Rd, PO Box 130,

Lakewood, 54138, 715-276-6441, www.mapleheightscampground.com,

Season: 5/1 to 10/31, Owner/Manager: James, Elizabeth, Bernie, Jackie, & Phil Reed Driving Directions: from Green Bay, 70 miles North on Hwy 32

2019 Rate Range: \$25.00 - \$38.00

WACO Satisfaction Guarantee - Huge, Wooded Pull-Thru Sites

Limited Accessibility for people with disabilities. Please call for specifics.

Sites and Services: 115 Total Sites, 92 Water/Elec Hookups, 11 Elec Only Hookups, 78 Pull Throughs, 84 Seasonal Sites, 31 Overnight Sites, Dump Station, Free showers, Offsite storage, LP gas, Groceries, Laundry, Snack bar, WIFI/Hot Spots, Wood for sale, Credit cards accepted

**Recreation:** Swimming pool, Playground, Pavilion/Rec Hall, Game room, Outdoor movies, Fishing, Trails, ATV trails, Snowmobile trails, Themed weekends, Planned activities, Ping pong, Ladder golf, Bean bags

To Rent: Pedal carts

Nearby: River rafting, Casino gambling, ATV trails

Restrictions: Quiet Time: 10 PM - 7:30 AM, 3-day Min on Holidays & Craft Show Weekend

GPS Coordinates: Lat: 45.305861 Long: 88.5593729

#### **MINOCQUA**

PATRICIA LAKE CAMPGROUND, 8508 Camp Pinemere Rd, Minocqua, 54548, **715-356-3198,** Fax: 715-358-3149, www.patricialakecampground.com Email: Info@patricialakecampground.com, Season: 5/1-10/15, Owner/Manager: David & Joy Taber, Driving Directions: from Hwy 51 N to left 70W, 2 1/2 miles to Camp Pinemere Rd left 1/2 mile to sign, 2019 Rate Range: \$30.00 - \$43.00

Lakeside, Wooded, Grassy

Sites and Services: 100 Total Sites, 88 Full Hookups, 8 Water/Elec Hookups, 4 Water Only Hookups, 5 Pull Throughs, 68 Seasonal Sites, 32 Overnight Sites, Dump station, Pay showers, Offsite storage, LP gas, Groceries, Laundry, Cable/tv/hookup, WIFI/Hot Spots, Wood for sale, Credit cards accepted

Recreation: Swimming beach, Playground, Pavilion/Rec Hall, Fishing, Bait, Boat launch, Planned activities, Exercise Room

To Rent: Housekeeping rentals, Non-motorized Watercraft, Kayaks

Nearby: Wildlife park, Casino, Golf

Restrictions: Quiet Time: 11 PM to 8 AM, Dogs - Limit 2 - No Aggressive dogs

GPS Coordinates: Lat: 45.87697 Long: 89.75629

#### MOUNTAIN

SPUR OF THE MOMENT RANCH, 14221 Helen Lane, Mountain, 54149 715-276-3726, 800-644-8783, Fax: 715-276-2946, Season: 5/1 to 10/31 - 1/1-12/31, www.spurofthemomentranch.org, Email: annm@spurofthemomentranch.org, Owner/Manager: Ann Maletzke, Driving Directions: From 32/64, turn on to Kingston Road to the end, left on Helen Lane., 2019 Rate Range: \$33.00 - \$185.00

National forest, Pond, Trails, Recreational Area

Limited Accessibility for people with disabilities. Please call for specifics. Sites and Services: 5 Total Sites, 5 Water/Elec Hookups, 5 Overnight Sites, Dump Station, Free Showers, WIFI/Hot Spots, Wood for sale, Credit cards accepted Recreation: Trails, ATV trails, Snowmobile trails, Horse encounters, Carriage rides, Horse camping, Snowmobiling, Cross country skiing, Snow shoeing, Horseback Riding Lessons To Rent: Sleeping cabins, Rentals w/bathroom, Rentals w/kitchenette, Year-long

**Restrictions:** Reservations Required, Quiet Time: 10pm-8am

GPS Coordinates: 45.14116-88.471501

#### **PELICAN LAKE**

sleeping cabins

CHRISTIAN'S CAMPGROUND, 472 Eagle Lake Rd, Pelican Lake, 54463 715-487-5957, Email: tammic5957@gmail.com, Season: May to October (weather permitting), Owner/Manager: Mike & Tammi Christian, Driving Directions: from US 45, Cty Rd B 1 mile to Cty Rd G, right 1.5 miles, left on Eagle Lake Rd 2019 Rate Range: Seasonal: \$1107.75 w/tax

**WACO Satisfaction Guarantee - Musky Lake Fishing** 

Limited Accessibility for people with disabilities. Please call for specifics.

Sites and Services: 25 Total Sites, 24 Full Hookups, 1 Water/Elec Hookups, Dump Station, Pay showers, LP gas

Recreation: Pond, Playground, Pavilion/Rec Hall, Fishing, Trails, ATV trails

**Nearby:** Restaurants, Casinos, Wildlife park

Restrictions: Reservations Required

PELICAN LAKE CAMPGROUND, 2060 Cty Rd Q, Pelican Lake, 54463, 715-487-4600, www.pelicanlakec.com, Email: pelicanlakecpgd@peoplepc.com, Season: 5/1 to 10/15, Owner/Manager: Karl & Kathy Kemp, Driving Directions: from Antigo Hwy 45 N to Pelican Lake, County Rd Q West 1 1/4 miles 2019 Rate Range: \$35.00 - \$38.00

WACO Satisfaction Guarantee - Grassy, Shaded, Open Sites

Limited Accessibility for people with disabilities. Please call for specifics.

Sites and Services: 100 Total Sites, 70 Full Hookups, 30 Water/Elec Hookups, 75 Seasonal Sites, 25 Overnight Sites, Dump Station, Pay showers, Laundry, Wood for sale Recreation: Swimming beach, Playground, Pavilion/Rec Hall, Game room, Fishing, Boat launch, ATV trails, Planned activities, Water mat, Volleyball, Shuffleboard,

Horseshoes, Basketball, Wibit Water Toys To Rent: Pedal carts, Wood and Ice for sale

Nearby: Casinos, Golfing, ATV trails, Dining,

Restrictions: Quiet Time: 10:00 PM - 8:00 AM, 3 day minimum on holidays, No carry in firewood

GPS Coordinates: Lat: 45.51927 Long: 89.18437

WEAVER'S RESORT & CAMPGROUND, 1001 Weaver Rd., Pelican Lake, 54463, 715-487-5217, www.weaversresort.com, Season: May - October, Email: weaversresort@yahoo.com, Owner/Manager: Jean Weaver-Sharon, Wendy & Rick Lowe, Driving Directions: 1-mile N of Pelican Lake on Hwy 45, left on Cty Q,

follow Weaver signs 3 miles, 2019 Rate Range: \$30.00 - \$40.00 WACO Satisfaction Guarantee - Lakeside - Wooded and Grassy

Limited Accessibility for people with disabilities. Please call for specifics.

Sites and Services: 47 Total Sites, 45 Full Hookups, 2 Water/Elec Hookups, 1 Pull Through, 37 Seasonal Sites, 10 Overnight Sites, Dump Station, Free Showers, Public Phone, Wood for sale

Recreation: Swimming beach, Playground, Fishing, Boat Launch, Fish cleaning house, ATV Trails, Docking, Water mats, Horseshoes, Basketball, 3,585-acre lake To Rent: Sleeping cabins, Rentals w/bathroom, Rentals w/kitchenette, Housekeeping rentals, Non-motorized Watercraft, Rowboats, Canoes, Paddleboat

Nearby: Casino, Dining, Golf, ATV Trails

#### GPS Coordinates: Lat: 45.51244-89.204089

**DIAMOND LAKE CAMPGROUND LLC, W**5449 Loomis Road, Porterfield, 54159, 715-789-2113, Fax: 715-789-2113, www.diamondlakecampground.com, Email: camp@diamondlakecampground.com, Season: April 27th thru October 31st, Owner/Manager: Joe & Jenn Zirbel, Driving Directions: from Green Bay: 41 N to 141 N to County Rd P, turn right to county W, turn left to Loomis road, turn right 3.6 miles to campground entrance, 2019 Rate Range: \$35.00 - \$45.00

WACO Satisfaction Guarantee - Spacious, Clean, Family camping.

Limited Accessibility for people with disabilities. Please call for specifics.

Sites and Services: 64 Total Sites, 3 Pull Throughs, 35 Seasonal Sites, 26 Overnight Sites, Dump Station, Pay showers, Groceries, Wood for sale

Recreation: Swimming beach, Pond, Playground, Ball diamond, Pavilion/Rec Hall, Wagon Rides, Fishing, Bait, Snowmobile Trails, Planned activities, Soccer field, Baseball, Water toys

To Rent: Sleeping cabins, Non-motorized Watercraft, Golf carts, 2 Cabins & 1 Yurt Nearby: Porterfield Country Festival, DeYoung's Family Zoo, Waterfalls Restrictions: Quiet Time: 11 PM - 8:00 am, No pets & no smoking in cabins and yurts

#### **RHINELANDER**

**PORTERFIELD** 

LAKE GEORGE CAMPSITE, 4006 Bassett Road, Rhinelander, 54501 715-362-6152, www.lakegeorgecampsite.com, Season: May to mid-October, Email: mail@lakegeorgecampsite.com, Owner/Manager: Carmen & Jesse Tank, Driving Directions: 5 miles East of Rhinelander on County P, 2019 Rate Range: \$27.00 - \$31.00

WACO Satisfaction Guarantee - 50+ Year of Quality Camping & Service! Sites and Services: 37 Total Sites, 37 Water/Elec Hookups, 5 Pull Throughs, 21 Seasonal Sites, 16 Overnight Sites, Dump Station, Pay showers, Snack bar, WIFI/Hot Spots, Wood for sale, ATM, Credit cards accepted

Recreation: Swimming beach, Playground, Game room, Fishing, Fish cleaning house, ATV trails, Full Liquor Bar

**To Rent:** Motorized Watercraft, Non-motorized Watercraft, Tubes Knee Boards, Waterskies

Nearby: Horseback riding, Golf course, Casinos Restrictions: Quiet Time: 10 PM - 8 AM GPS Coordinates: N 45° 36.140′ W 089° 42.7′

#### SILVER CLIFF

McCASLIN MOUNTAIN CAMPGROUND, W15720 Co. Rd F, Silver Cliff, 54104, **715-757-3734, 715-757-2561** Fax: 715-757-3734, Season: Year-Round, www.mccaslinmountain.com, Email: info@mccaslinmountain.com, Owner/Manager: Edith Smith, Michael & Barbara Smith, Driving Directions: from Lakewood, 10 miles on Co F, 2019 Rate Range: \$20.00 - \$35.00

WACO Satisfaction Guarantee - Hiking, ATV trails, Fishing

Limited Accessibility for people with disabilities. Please call for specifics. Sites and Services: 64 Total Sites, 35 Water/Elec Hookups, 28 Seasonal Sites, 35 Overnight Sites, Dump Station, Pay showers, Offsite storage, LP gas, Groceries,

Snack bar, Wood for sale, Credit cards accepted

Recreation: Playground, Game room, Trails, ATV trails, Mini-golf, Water Slide To Rent: Rentals w/bathroom, Housekeeping rentals

Nearby: Whitewater rafting, Excellent fishing, Waterfalls Tour

Restrictions: Quiet Time: 10:30 PM

GPS Coordinates: Lat: 45.37763 Long: 88.38856

SILVER CLIFF CAMP, W14301 Hwy C, Silver Cliff, 54104, 262-366-1376, www.silvercliffcamp.com, Email: dkazik@centurylink.net, Season: May to Oct, Owner/Manager: John & Denise Kazik, Driving Directions: from Lakewood take Hwy F to Hwy C, into Silver Cliff township, 14 miles east of Lakewood, 24 miles west of Crivitz on Cty Rd C

#### **All Wooded Seasonal Sites**

Sites and Services: 40 Total Sites, 40 Seasonal Sites, Wood for sale, Credit cards accepted Recreation: Playground, Pavilion/Rec Hall, Game room, Trails, Planned activities, Horseshoe, Volleyball, Basketball, Nature walking trails

To Rent: Rentals w/kitchenette, 3 cabins

Nearby: Whitewater rafting, Fishing, ATV Trails Restrictions: Quiet Time: 10 PM - 8 AM, No pets in cabins

# INDIAN SHORES

**RV RESORT** 

- On Tomahawk Lake
- Camping, Cottages & RV Lots for Sale or Rent
  - RV Sales, Service, Parts & Accessories
    - New & Used Trailers & Park Models

Phone 715-356-5552

Hwv. 47 E. • P.O. Box 12 • Woodruff, WI 54568 www.indian-shores.com e-mail: info@indian-shores.com

#### ST. GERMAIN

LYNN ANN'S CAMPGROUND, 1597 South Shore Dr., St. Germain, 54558

715-542-3456, www.lynnannscampground.com, Season: May to October, Email: lynnannscampground@gmail.com, Owner/Manager: Mike & Heather Davidson, Driving Directions: from Hwy 51 N, take 70 E 8.5 miles, entrance on left, 2019 Rate Range: \$37.00 - \$47.00 Beautiful clean family park.

Limited Accessibility for people with disabilities. Please call for specifics.

Sites and Services: 90 Total Sites, 10 Seasonal Sites, 80 Overnight Sites, Dump Station, Pay showers, Offsite storage, Lp gas, Groceries, Laundry, Public Phone, Cable/tv/hookup, WIFI/Hot Spots, Wood for sale, Credit cards accepted

Recreation: Swimming beach, Playground, Pavilion/Rec Hall, Game room, Fishing, Bait, Boat Launch, Trails, ATV trails, Yoga, Paddle boarding, Live Music, Ice-cream, Buffet, Tiki bar To Rent: Housekeeping rentals, Motorized Watercraft, Non-motorized Watercraft, Tubes, Pedal

Nearby: Casino, Horseback riding, Golf Restrictions: Quiet Time: 10 PM

#### **TOMAHAWK**

TERRACE VIEW CAMPSITE, W5220 Terrace View Rd., Tomahawk, 54487 715-453-8352, terraceviewcampsites.com, Email: tvcken@charter.net, Season: Spring-Mid Nov., Owner/Manager: Ken & Lin Kenworthy, Driving Directions: Located 80 miles from UP, 75 miles from Ladysmith and 3 hours from Madison. Tomahawk: At the Crossroads of WI Northwoods - from the So. - US Hwy 51/39 N to Ext. #234 W onto Hwy 8 approx 1 mile, turn a sharp left onto Wolff Road, approx 1/8 mile into campsite, 2019 Rate Range: \$35.00 water & electric, Passport America accepted.

#### Old Fashioned Camping In the Woods On The Lake

Limited Accessibility for people with disabilities. Please call for specifics. Sites and Services: 42 Total Sites, 34 Water/Elec Hookups, 42 Elec Only hookups, 4 Pull Throughs, 20 Seasonal Sites, 22 Overnight Sites, Dump station, Pay showers, Snack bar, WIFI/Hot Spots, Wood for sale

Recreation: Swimming beach, Playground, Pavilion/Rec Hall, Shore & Pier Fishing, Game room, Boat launch, Badminton, Volleyball, Ping Pong, Pool table

To Rent: Non-motorized watercraft, Boats, kayak, canoe, and paddleboats

Nearby: Biking, Golf, Antique Stores - Special rates for those traveling by bicycles, Craft Fairs, Art

Restrictions: No credit/Debit cards, no 50 AMP, Units over 35' call ahead, Pets allowed

**GPS Coordinates:** 45.53661N, 89.68841W

Additional Reference Listing in Rhinelander on page 15

#### WOODRUFF

INDIAN SHORES RESORT, 7750 Indian Shores Rd, Woodruff, 54568

715-356-5552, Fax: 715-356-1146, www.indian-shores.com, Season: 5/1-10/31, Email: info@ indian-shores.com, Owner/Manager: Richard and Janet Giebel, Driving Directions: 5 miles SE of Woodruff on Hwy 47, 2019 Rate Range: \$49.00 - \$79.00

WACO Satisfaction Guarantee - Mostly wooded, Many activities

Limited Accessibility for people with disabilities. Please call for specifics.

Sites and Services: 182 Total Sites, 170 Full Hookups, 12 Water/Elec Hookups, 5 Pull Throughs, 44 Seasonal Sites, 133 Overnight Sites, Dump Station, Free Showers,

Offsite storage, LP gas, Groceries, Laundry, Cable/tv/hookup, Restaurant/Bar, Snack bar, WIFI/Hot Spots, Worship service, Wood for sale, ATM, Credit cards accepted

Recreation: Swimming pool, Swimming beach, Playground, Pavilion/Rec Hall, Game room, Fishing, Bait, Boat Launch, Fish cleaning house, Snowmobile trails, Planned activities, Mini golf, Shuffle board, Tennis, Volleyball, Basketball, Horse shoe pit, Disc golf

To Rent: Housekeeping rentals, Motorized Watercraft, Non-motorized Watercraft, Tubes, Pop-up trailers Nearby: Golf course, Water sports, Shopping

Restrictions: Ouiet Time: 10:30 PM - 8:00 AM GPS Coordinates: Long: N 45° 50.754 Lat: W 89° 38.356



Full refund to any camper requesting a refund on campsite fees and leaving within one hour of check-in. Guarantee applies to campsite fees only and is not valid on holidays or holiday weekends

Welcome to	MO	TΠ	
GENTRAL MISEU	707	Ш	
RIVER COUNTRY	Listing Page	Total Sites	See Ad Page
Al's Fox Hill RV Park and Campground, Baraboo	20	100	31
American Resort Campground, Wisconsin Dells	29	74	31
Arrowhead RV Campground, Wisconsin Dells	29	360	31/46
Baraboo Hills Campground, Baraboo	20	160	31
Blue Lake Community Seasonal Campground, Wisconsin Dells	29	50	
Bonanza Campground & RV Resort, Wisconsin Dells	30	200	31
Buffalo Lake Camping Resort, Montello	22	110	
Chapparal Campground LLC, Wonewoc	36	101	
Coon's Deep Lake Campground, Oxford	27	62	
Cozy-Inn RV Park, Wisconsin Rapids	36	17	
Crooked River Campground, Montello	22	152	
Crystal Lake Campground & RV Park-Campground, Lodi	22	200	27
Deer Trail Park Campground, Nekoosa	26	132	
Dell Pines Campground, Baraboo	30	151	IFC/25
Dells Timberland Camping Resort, Lyndon Station	22	154	31
Duck Creek Campground, Pardeeville	27	133	19
Edge 'O Dells Camping & RV Resort, Wisconsin Dells	30	78	
Glacier Valley Campground, Cambria	20	99	25
Ho-chunk RV Resort & Campground, Lyndon Station	22	222	5/31
Holiday Shores Campground & Resort, Inc, Wisconsin Dells	30	600	34
Homegrounds RV Park, Nekoosa	26	129	
Indian Trails Campground, Pardeeville	27	333	24
Lake Arrowhead Campground, Montello	26	238	21
Lake Du Bay Shores Campground, Mosinee	26	170	25
Lake Wisconsin Campground, Poynette	29	150	
Lakeside Campground, Montello	26	116	
Lil Yellow River LLC, New Lisbon	27	100	
Merry Mac's Campground, Merrimac	22	258	
Moonlite Trails Campground, LLC, Necedah	26	39	
Oasis Campground & Waterpark, Hancock	20	166	25
Pineland Camping Park, Arkdale	20	198	12/25
Pride of America Camping Resort, Pardeeville	27	399	1
Ridgewood On The River, Plover	29	113	
River Bay Premier Camping Resort, Wisconsin Dells	30	280	31/35
River's Edge Campground, Stevens Point	29	265	
Sherwood Forest Camping & R.V. Park, Wisconsin Dells	30	185	31
Silver Springs Campground, LLC, Rio	29	285	25
Sky High Camping Resort, Portage	29	245	28
Sleepy Dragon Campground, Rio	29	135	
Smokey Hollow Campground, LLC, Lodi	22	290	
Spring Lake Retreat & Campground, Grand Marsh	20	50	
St. Joseph Resort, Necedah	26	40	
Stand Rock Campground, Wisconsin Dells	30	275	
Summer Hideaway RV Campground Resort, Necedah	26	269	
The Oaks at Rustic Ridge, Friendship	20	27	
The Reel Inn RV Campground & Log Lodge, Necedah	26	25	
Vista Royalle Campground, Bancroft	20	300	18
Wanna-Bee Campground & RV Resort, LLC, Wisconsin Dells	30	118	
Wilderness Campground, Montello	26	405	23
Willow Mill Campsite, LLC, Rio	29	220	30
Wisconsin Dells KOA, Wisconsin Dells	30	131	31
Yogi Bear Jellystone Park, Wisconsin Dells	36	245	21/46
Yukon Trails Camping & RV Resort, Lyndon Station	22	243	31/46



**NEW Handicap Friendly Cabin Themed Weekends Live Music** Clubhouse **Authentic Hand-Tossed Pizza Heated Pool** Cabin and RV Rentals Online Reservations **Game Room** More than 20 Attractions **Huge Amusement Pavilion Clean Bathrooms & Showers Laundry Room & Much More Seasonal Sites** 





916 State Road 13, Arkdale, WI 54613 15 MINUTES SOUTH OF WISCONSIN RAPIDS

608-564-7818 www.pinelandcamping.com

Email: info@pinelandcamping.com



# William VISTA ROYALLE PGROUND

8025 Isherwood Road • Bancroft, WI 54921

16 Miles South of Stevens Point off Hwy. 39/51 - Exit 143 1/2 Mile East Hwy. W thru Bancroft - 1 Mile North





# DUCK CREEK CAMPGROUND

W6560 CTY HWY G - PARDEEVILLE, WI 53954 (608) 429-2425 - duckcrcg@frontier.com

www.DuckCreekCampground.com

# Family Camping Experience in a Friendly Quiet Atmosphere!















**WE SUPPORT** 



**SAVE THE DATES:** 9th Annual Greater **Duck Creek Open** 

**Duck Crawl Poker Event** 

August 23-25

July 26-28

50/50 Raffles Meat Raffles Silent Auctions Beer Binao Pool Tournament Paddle Wheel





- Themed Weekend Activities
- Large Shady Campsites
- Camping Cabins
- Rental Campers
- Community Fire Pit
- **Swimming Pond with** Sandy Beach & Inflatables

- 🐉 Fishing
- Nature Trails
- Playgrounds
- Volleyball
- Horseshoes
- Basketball
- Pavilion for Group Use





#### **ARKDALE**

PINELAND CAMPING PARK, 916 State Road 13, Arkdale, 54613

608-564-7818, Fax: 608-564-3095, www.pinelandcamping.com,

Email: jerry@pinelandcamping.com, Owner/Manager: Gerald & Valerie Kook, Driving Directions: 35 miles N of WI Dells on Hwy 13, 2019 Rate Range: \$41.00 to \$150.00

WACO Satisfaction Guarantee - Located on ATV Trails

Sites and Services: 198 Total Sites, 15 Full Hookups, 198 Water/Elec Hookups, 6 Pull Throughs, 131 Seasonal Sites, 67 Overnight Sites, Dump station, Pay showers, LP gas, Groceries, Laundry, Restaurant/bar, Snack bar, WIFI/Hot Spots, Wood for sale, ATM, Credit cards accepted

Recreation: Swimming pool, Playground, Pavilion/Rec Hall, Game room, Wagon rides, Jumping pillow, Outdoor movies, Amusement rides, Space ball, ATV trails, Snowmobile trails, Themed weekends, Planned activities, Four story water slide, safari bikes, mini golf, Over 20 amusements & attractions.

To Rent: Deluxe cabins with 1/2 bath, Sleeping cabin, RV's, Park model, Handicap friendly cabin, Golf cars

Restrictions: Quiet Time: 11 PM to 8 AM

GPS Coordinates: Lat:Fvista 44.124447 Long:-89.807793 - See ad page 12

#### BANCROFT

VISTA ROYALLE CAMPGROUND, 8025 Isherwood Road, Bancroft, 54921 715-335-6860, Fax: 715-335-6631, www.vistaroyalle.com, Season: 4/15-10/15, Owner/Manager: Scott Kollock, Driving Directions: 16 miles S of Stevens Point, off Hwy 39/51, exit 143, 1/2 mile E on Co. W, 1 mile N on Isherwood Rd, 2019 Rate Range: \$32.00 - \$49.00

**WACO Satisfaction Guarantee - Shaded and Open Sites** 

Limited Accessibility for people with disabilities. Please call for specifics.

Sites and Services: 300 Total Sites, 200 Full Hookups, 100 Water/Elec Hookups, 25 Pull Throughs, 150 Seasonal Sites, 150 Overnight Sites, Dump station, Free showers, Offsite storage, LP gas, Laundry, Public phone, Snack bar, WIFI/Hot Spots, Wood for sale, ATM, Credit cards accepted

Recreation: Swimming beach, Pond, Playground, Pavilion/Rec Hall, Game Room, Jumping pillow, Fishing, Bait, Themed weekends, Planned activities, Cold river mining

To Rent: Rentals w/bathroom, Rentals w/kitchenette, Rentals ADA compliant, Deluxe Cabins

Nearby: Golf courses, Green Circle, Wisconsin River

Restrictions: Quiet Time: 11:00 pm

GPS Coordinates: Lat: 44.325901 Long: -89.506 - See ad page 18

Additional Reference Listing in Stevens Point

#### **BARABOO**

**DELL PINES CAMPGROUND** - See Listing page 30

AL'S FOX HILL RV PARK AND CAMPGROUND, E11371 N Reedsburg Rd, Baraboo, 53913, 608-356-5890, 888-236-9445, Fax: 608-355-0720,

www.foxhillrvpark.com, Email: foxhill@foxhillrvpark.com, Season: 4/26 - 10/14,  $Owner/Manager: Jim \, Tracy/Helen \, Gudlewski, \, Driving \, Directions: Fox \, Hill \, RV \, Park \, \& \, Constant \, Appendix \, Appendix$ Campground is located less than 5 minutes from I-90/I-94. From I-90/94, exit #92, Route 12 East towards Baraboo, Proceed 2 miles on Route 12 to exit 214 N. Reedsburg Rd. At the bottom of the exit, proceed 3/4 way around the turn circle and head east on N Reedsburg Rd. about 1.5 miles. The camp entrance is on the right side of the road just after Fox Hill Road,

2019 Rate Range: Campsites \$38.00 - \$58.00, Rentals \$80.00 - \$155.00

#### **WACO Satisfaction Guarantee - Quiet Wooded Oasis**

Limited Accessibility for people with disabilities. Please call for specifics.

Sites and Services: 100 Total Sites, 56 Full Hookups, 34 Water/Elec Hookups, 25 Pull Throughs, 12 Seasonal Sites, 88 Overnight Sites, Dump station, Free showers, LP gas, Laundry, Public snack bar, WIFI/Hot spots, Wood for sale, ATM, Credit cards accepted Recreation: Swimming pool, Playground, Pavilion/Rec hall, Game room, Wagon rides, Outdoor movies, Themed weekends, Planned activities, Disc golf course, Pet playground, Giant chess/checkers

To Rent: Sleeping cabins Rentals w/bathroom, Rentals w/kitchenette, Pedal carts, Golf Course next door

Nearby: Ho-Chunk Casino, Mirror Lake, Wisconsin Dells Attractions Restrictions: Quiet Time: 11:00 PM - 7:00 AM, No pets in cabins

GPS Coordinates: Lat: 43°5320, Long: 89°7550

BARABOO HILLS CAMPGROUND, E10545 Terrytown Road, Baraboo, 53913 608-356-8505, www.baraboohillscampground.com, Season: 4/20 to 10/7, Email: camp@baraboohillscampground.com, Owner/Manager: Laurie & Greg Adams, Driving Directions: from I-90/94, exit #92, 6 miles E Hwy 12, W on Terrytown Rd or exit off #106, go W on Hwy 33 to Baraboo, Right on Hwy 12 to Terrytown Rd, turn left on Terrytown Rd 1.5 mi, 2019 Rate Range: \$40.00 - \$190.00

WACO Satisfaction Guarantee - Wisconsin's Best Family Camping

Sites and Services: 160 Total Sites, 12 Full Hookups, 52 Water/Elec Hookups, 6 Pull Throughs, 50 Seasonal Sites, Dump station, Free showers, LP gas, Groceries, Laundry, Restaurant/bar, Snack bar, WIFI/Hot Spots, Wood for sale, ATM, Credit cards accepted Recreation: Swimming pool, Swimming beach, Playground, Pavilion/Rec Hall, Game room, Wagon rides, Jumping pillow, Outdoor movies, Space ball, Skate park, Themed weekends, Planned activities,

To Rent: Sleeping cabins, Rentals w/bathroom, Rentals w/kitchenette, Rentals ADA compliant, Pedal carts

Nearby: WI Dells, Devil's Lake, Circus World Museum

Restrictions: Reservations Required, Quiet Time: 11 PM - 7AM, No pet friendly cabins

GPS Coordinates: 43°495153 -89°795777

DELL PINES CAMPGROUND, E10562 Shady Lane Road, Baraboo, 53913 608-356-5898, Fax: 608-356-5169, www.dellpines.com, Season: 4/19 to 10/13, Email: camp@dellpines.com, Owner/Manager: Rob & Kara Traxler, Driving Direc-

tions: from I-90/94 exit 92 left to Baraboo, Exit 214 Left to stop light. Left on Business 12 Cty Trunk BD 1Mile, Left on Shady Lane Rd. Campground on right side 3/4 Mile, 2019 Rate: Campsites \$41.00 - 57.00, Rentals \$75.00 - 155.00

**WACO Satisfaction Guarantee - Friendly, Fully Handicapped Facilities** 

Sites and Services: 151 Total Sites, 54 Full Hookups, 97 Water/Elec Hookups, 8 Pull Throughs, 35 Seasonal Sites, 116 Overnight Sites, Dump station, Free showers, Offsite storage, LP gas, Groceries, Laundry, WIFI/Hot Spots, Wood for sale, Credit cards accepted

Recreation: Swimming pool, Playground, Pavilion/Rec hall, Game room, Trails, Themed weekends, Planned activities, Fun & Family friendly campground To Rent: Sleeping cabins Rentals w/bathroom, Rentals w/kitchenette, Pedal carts, Golf carts

Nearby: Wisconsin Dells, Mirror Lake State Park, Devils Lake State Park Restrictions: Quiet Time: 11PM - 7AM, No motorcycles, No pets or smoking in Rent-

Additional Reference Listing in Baraboo

#### **CAMBRIA**

GLACIER VALLEY CAMPGROUND, N8129 Larson Rd, Cambria, 53923 920-348-5488, www.glaciervalleycampground.com, Season: 4/15-10/15, Email: info@glaciervalleycampground.com, Owner/Manager: Richard Chandler & Diane Thomson, Driving Directions: take route 33 West from Cambria to Larson Rd approx 5 miles, 2019 Rate Range: \$28.00 - \$58.00/night, Cabin \$98.00 - \$128.00/

WACO Satisfaction Guarantee - Family Oriented, Wooded, Quiet

Sites and Services: 99 Total Sites, 99 Water/Elec Hookups, 9 Pull Throughs, 43 Seasonal Sites, 56 Overnight Sites, Dump station, Free showers, Offsite storage, Groceries, Laundry, Wood for sale, Credit cards accepted

Recreation: Swimming beach, Pond, Playground, Pavilion/Rec Hall, Trails, Themed weekends, Planned activities, Disc golf course, 9 Holes mini golf

To Rent: Sleeping cabins

Nearby: Wisconsin Dells, Amish Shops, Golf

Restrictions: Quiet Time: 10:00 pm - 8:00 am/11:00 pm Weekends, Pets on leash

GPS Coordinates: 43.573554-89.189968 - See ad page 25

#### **FRIENDSHIP**

THE OAKS AT RUSTIC RIDGE, 2230b Town Road, Friendship, 53934

608-547-6620, Fax: 608-339-6300, www.theoaksatrusticridge.com,

Email: carlson339@hotmail.com, Season: 4/1 to 10/15, Owner/Manager: Rick & Brianna Carlson, Driving Directions: 190/94 exit 69, East on Hwy 82 to Hwy Z, left on Hwy Z 12 miles left on Dover Dr., right on Blackhawk Street.

2019 Rate Range: \$2100 - \$2200

Seasonal RV Resort Sites and Services: 27 Total Sites, 27 Full Hookups, 27 Seasonal Sites, Snack bar,

WIFI/Hot Spots, Restaurant/bar, ATM, Credit cards accepted

Recreation: Swimming beach, Playground, Fishing, Boat launch, ATV trails, Snow-

mobile trails, Beach bar, Jumbo Jenja, Bags, Volleyball

Restrictions: Reservations Required GPS Coordinates: N 43.932605, W-89.946206

#### GRAND MARSH

SPRING LAKE RETREAT & CAMPGROUND, 3018 County Rd B,

Grand Marsh, 53936, 920-349-2267, www.springlakeretreat.org,

 ${\it Email: camp@springlakeretreat.org, Season: May-October, Owner/Manager: The Lasage}$ Family, Driving Directions: From Wisconsin Dells take 23 east to county B 12 miles north. From Madison take 94 west to 39 north to 82 west to County B north 3 miles.

WACO Satisfaction Guarantee -100 acres Pure Nature!

Sites and Services: 50 Total Sites, 10 Water/Elec Hookups, 30 Elec Only Hookups, 5 Pull Throughs, 50 Overnight Sites, Dump station, Free showers, Groceries, Snack bar, WIFI/Hot Spots, Wood for sale, Credit cards accepted

Recreation: Swimming beach, Pond, Playground, Ball diamond, Pavilion/Rec hall, Game room, Wagon rides, Fishing, Bait, Trails, Themed weekends, Berry picking, Guided nature tours/Hikes

To Rent: Sleeping cabins, Rentals w/bathroom, Rentals w/kitchenette, Non-Motorized watercraft, Golf carts, Glamping tents w/AC optional, Group sites

**Nearby:** Wisconsin Dells

Restrictions: Quiet Time: 10 PM - 8 AM GPS Coordinates: 43.81, -89.716

**Secondary Full Listing Town in Wisconsin Dells** 

#### **HANCOCK**

OASIS CAMPGROUND & WATERPARK, N4398 Elizabeth Lane,

Hancock, 54943, 715-249-3322, www.oasishancock.com, Season: 5/1 to 10/15, Email: oasishancock@yahoo.com, Owner/Manager: Jamie Coetzee, Driving Directions: from Exit 131 off I-39/Hwy 51 Hancock Exit on County Rd V, 1/8 mile west, first right turn to the right, 2019 Rate Range: \$45.00 - \$180.00

**WACO Satisfaction Guarantee - Love Your Getaway!** 

Sites and Services: 166 Total Sites, 147 Full Hookups, 9 Water/Elec Hookups, 98 Pull Throughs, 73 Seasonal Sites, Dump station, Free showers, LP gas, Groceries, Laundry, Restaurant/bar, Snack bar, WIFI/Hot Spots, Wood for sale, ATM, Credit cards accepted - Continued page 22



**Recreation:** Swimming pool , Swimming beach, Pond, Playground, Pavilion/Rec hall, Jumping pillow, Outdoor movies, Themed weekends, Planned activities, Wibit Inflatable water park, Dog park, Gaga Ball, Foot golf, Horseshoe pits

**To Rent:** Sleeping cabins, Rentals w/bathroom, Rentals w/kitchenette, Pedal carts, Golf carts, Day pass

Nearby: Green Circle Bike/Hiking trail, Rock formations, the Annual EAA Fly

Restrictions: Quiet Time: 11:00 PM - 8:00 AM Additional Reference Listing in Wautoma Secondary Full Listing Town in Stevens Point GPS Coordinates: N44.136176, W89.535963

#### LODI

#### CRYSTAL LAKE CAMPGROUND & RV PARK-CAMPGROUND,

N 550 Gannon Rd, Lodi, 53555, **608-592-5607, www.crystallakewicamping.com,** Email: info@crystallakewicamping.com, Season: Mid-April to Mid October, Owner/ Manager: Steve Bodensthatz, Driving Directions: from I-90 N of Madison take exit 119 West Lodi/Arlington-Hwy 60, go W 12 miles from Interstate off of Hwy 60, 2019 Rate Range: \$35.00 - \$60.00

#### Olympic Pool, 700 Acre Lake

Limited Accessibility for people with disabilities. Please call for specifics.

*Sites and Services:* 200 Total Sites, 12 Pull Throughs, Dump station, Free showers, LP gas, Groceries, Laundry, Restaurant/bar, Snack bar, WIFI/Hot Spots, Wood for sale, ATM, Credit cards accepted

**Recreation:** Swimming pool, Swimming beach, Playground, Ball diamond, Pavilion/Rec hall, Game room, Wagon rides, Jumping pillow, Outdoor movies, Skate park, Fishing, Bait, Boat launch, Snowmobile trails, Themed weekends, Movie room

**To Rent:** Sleeping cabins, Rentals w/bathroom, Rentals w/kitchenette, Rentals ADA compliant, Motorized watercraft, Tubes, Golf carts, Lake front mobile homes, Yurts **Nearby:** Wollersheim Winery, Wisconsin Dells, Devil's Lake

**Restrictions:** No smoking in rental units - Pets welcome at campsites but not allowed in rentals

GPS Coordinates: N43.294975, W-89.633125 - See ad page 27

#### SMOKEY HOLLOW CAMPGROUND, LLC, W9935 McGowan Road,

Lodi, 53555, 608-635-4806, www.smokeyhollowcampground.com,

Fax: 608-635-4833, Email: camp@smokeyhollowcampground.com, Season: 4/15-10/15, Owner/Manager: Bud Styer, Driving Directions: from East I-90/94 to exit #115 right on Cty CS 1 1/2 miles, from West I-90/94 exit 115, left on Cty CS 1 1/2 miles, left on County Rd J, 2019 Rate Range: \$35.00 - \$70.00

#### **WACO Satisfaction Guarantee - Mostly Wooded Many Activities**

 $\label{limited} \textit{Limited Accessibility for people with disabilities. Please call for specifics.}$ 

Sites and Services: 290 Total Sites, 290 Water/Elec Hookups, 12 Pull Throughs, 190 Seasonal Sites, 100 Overnight Sites, Dump station, Pay showers, LP gas, Groceries, Laundry, Public Snack bar, WIFI/Hot Spots, Worship service, Wood for sale, ATM, Credit cards accepted

**Recreation:** Swimming beach, Pond, Playground, Pavilion/Rec hall, Game room, Wagon rides, Jumping pillow, Outdoor movies, Amusement rides, Space ball, Skate park, Fish cleaning house, Trails, Themed weekends, Planned activities, Bocce court, Water wars, Dunk tank

**To Rent:** Sleeping cabins, Rentals w/bathroom, Rentals w/kitchenette, Pedal carts Golf carts, Bikes, Cabins, Trailers, Park model

Nearby: Wisconsin Dells, Lake Wisconsin, Devil's Lake

**Restrictions:** Reservations Required Quiet Time: 11PM - 8AM No pets in rental units **GPS Coordinates:** N43.368421, W-89.494207

#### LYNDON STATION

**DELLS TIMBERLAND CAMPING RESORT,** N1005 US Highway 12 and 16, Lyndon Station, 53944, **608-254-2429**, **800-744-1514**, Fax: 608-253-9522,

www.dellstimberland.com, Email: info@dellstimberland.com, Season: 4/15 - 10/15, Owner/Manager: Al & Margie King, Driving Directions: from I-90/94 take exit #85, go West on Hwy 12 for 2 miles, we are on the left, 2019 Rate Range: \$30.00 - \$49.00

#### **WACO Satisfaction Guarantee - Family Friendly Fun & Value**

Sites and Services: 154 Total Sites, 105 Full Hookups, 38 Water/Elec Hookups, 16 Pull Throughs, 81 Seasonal Sites, 73 Overnight Sites, Dump station, Free showers, Offsite storage, LP gas, Laundry, Cable/tv/hookup, Snack bar, WIFI/Hot Spots, Wood for sale, Credit cards accepted

**Recreation:** Swimming pool, Playground, Pavilion/Rec hall, Game room, Wagon rides, Jumping pillow, Outdoor movies, Themed weekends, Planned activities, Wisconsin Dells attraction package

To Rent: Sleeping cabins, Rentals w/bathroom,

Nearby: Water Parks, Wi Dells attractions, Dells Raceway Park

Restrictions: Quiet Time: 10:30pm

**GPS Coordinates:** Lat 43.67450 Long 89.84116

#### HO-CHUNK RV RESORT & CAMPGROUND, N2884 28th Ave,

Lyndon Station, 53944, **608-666-2040**, Email: Terrence.johnson@Ho-chunk.com, Owner/Manager: Terrence Johnson

Sites and Services: 222 Total Sites - See ad page 5

#### YUKON TRAILS CAMPING & RV RESORT, N2330 Cty Rd HH,

Lyndon Station, 53944, 608-666-3261, www.yukontrailscamping.com,

Fax: 608-666-2152, Email: yukontrails@equitylifestyle.com, Season: 4/15-10/15, Owner/Manager: Ralph Kratochvil, Driving Directions: from I-90/94 exit 79, N on Cty Rd HH, 1/2 mile on right, 2019 Rate Range: Campsite prices vary

#### WACO Satisfaction Guarantee - Weekly Events, Quiet, Family Oriented

Limited Accessibility for people with disabilities. Please call for specifics.

Sites and Services: 240 Total Sites, 63 Water/Elec Hookups, 10 Pull Throughs, 133 Seasonal Sites, 70 Overnight Sites, Dump station, Pay showers. Offsite storage, LP gas. Groceries. Restaurant/bar Snack bar, WIFI/Hot Spots, Wood for sale, Credit cards accepted

**Recreation:** Swimming pool. Pond, Playground, Game room, Fishing, Trail, Themed weekends, Wilderness train ride, Hayrides, Fish frys, Putt Putt, Free outdoor movie, Corn hole arena, and Frisbee golf

**To Rent:** Sleeping cabins, Rentals w/bathroom, Rentals w/kitchenette, Housekeeping rentals, Golf carts, Park Models

**Nearby:** Wisconsin Dells, Ho Chunk Casino, Sparta/Elroy Bike Trail **Restrictions:** No smoking, Pets allowed in some rental units call for more information.

#### MERRIMAC

MERRY MAC'S CAMPGROUND, E12995 Halweg Road, Merrimac, 53561

608-493-2367, Fax: 608-493-2361, www.merrymacscampground.com,

Email: camp@merrymacscampground.com, Season: April-October, Owner/ Manager: Rob and Nichole Brinkmeier, Driving Directions: from I-90 exit 108A to 78 South Merrimac, 9 miles, right on DL to the end, left on 113 and 1/2 mile on right 2 miles south of Devil Lake, 2019 Rate Range: \$35.00 - \$240.00

#### **WACO Satisfaction Guarantee - Family Fun**

Limited Accessibility for people with disabilities. Please call for specifics.

Sites and Services: 258 Total Sites, 258 Water/Elec Hookups, 8 Pull Throughs, 156 Seasonal Sites, 82 Overnight Sites, Dump station, Pay showers, LP gas, Groceries, Laundry, Snack bar, WIFI/Hot Spots, Wood for sale, ATM, Credit cards accepted Recreation: Swimming pool, Swimming beach, Pond, Playground, Pavilion/Rec hall, Game room, Wagon rides, Jumping pillow, Outdoor movies, Space ball, Fishing, Bait, Themed weekends, Planned activities, Equipment may require VIP band purchase separately

**To Rent:** Sleeping cabins, Rentals w/bathroom, Rentals w/kitchenette, Rentals ADA compliant, Pedal carts

Nearby: Devil's Lake, Lake Wisconsin

**Restrictions:** Reservations Required, Quiet Time: 11 PM - 8 AM, Non Smoking/ No pets in Rental Units, Breed Restrictions.

#### **MONTELLO**

BUFFALO LAKE CAMPING RESORT, 555 Lake Ave, Montello, 53949 608-297-2915, www.buffalolakecamping.com, Season: 4/15 to 10/15,

Email: info@buffalolakecamping.com, Owner/Manager: Linda & Gary Doudna, Driving Directions: from Hwy 23 & Cty C in Montello at Fire Station follow Cty C Lake Ave West 3/4 mile, to entrance at right,

2019 Rate Range: Campsites \$38.00 - \$53.00, Rentals \$75.00 - \$135.00

#### WACO Satisfaction Guarantee - Family Friendly Camping

Limited Accessibility for people with disabilities. Please call for specifics.

Sites and Services: 110 Total Sites, 28 Full Hookups, 82 Water/Elec Hookups, 8 Pull Throughs, 65 Seasonal Sites, 45 Overnight Sites, Dump station, Free showers, LP gas, Groceries, Laundry, Cable/tv/hookup, Snack bar, WIFI/Hot Spots, Wood for sale, ATM, Credit cards accepted

**Recreation:** Swimming pool, Playground, Pavilion/Rec hall, Game room, Fishing, Bait, Boat launch, Fish cleaning house, Themed weekends, Planned activities, Horseshoes, Volleyball, Basketball, Canoes, Kayaks, ATV route

**To Rent:** Sleeping cabins, Housekeeping rentals, Non-motorized watercraft, Pedal carts, 1 Sleeping cabin, 4 Housekeeping rentals

Nearby: Golf courses, flea markets, Amish community

Restrictions: Quiet Time: 11PM - 7AM, Pets allowed in designated rentals

GPS Coordinates: N43.791153, W-89.345688

# **CROOKED RIVER CAMPGROUND,** W4054 11th Road, Montello, 53949 **608-297-7307**, www.crookedrivercampground.com,

Email: crookedrivercamp@yahoo.com, Owner/Manager: Jennifer Kaenel / Candy Hunter, Driving Directions: from I39 North to Hwy 23 East to Montello. Turn left on County Rd B, one mile to 11th Road-turn Right. 1 mile to Crooked River Campground, 2019 Rate Range: \$25.00 - \$50.00

#### WACO Satisfaction Guarantee - Large Sites, Family Activities

Sites and Services: 152 Total Sites, 5 Full Hookups, 21 Water/Elec Hookups, 124 Seasonal Sites, 26 Overnight Sites, Dump station, Pay showers, Offsite storage, LP gas, Groceries, Snack bar, WIFI/Hot Spots, Wood for sale, ATM, Credit cards accepted Recreation: Swimming beach, Pond, Playground, Pavilion/Rec hall, Game room, Wagon rides, Jumping pillow, Outdoor movies, Skate park, Fishing, Bait, Fish clean-

Wagon rides, Jumping pillow, Outdoor movies, Skate park, Fishing, Bait, Fish cleaning house, Trails, ATV trails, Snowmobile trails, Themed weekends, Planned activities, Snack Shack/Store, River canoe launch

**To Rent:** Rentals w/bathroom, Rentals w/kitchenette, Golf carts, Trailers with slide outs

Nearby: WI Dells, Flea Market, 10 Fishing, Lakes w/15 minutes

Restrictions: Quiet Time: 10:30 PM - 8 AM



**DAILY & SEASONAL SITES** 

WATER & ELECTRIC / FULL HOOK-UP SITES

- **RENTAL CABINS / COTTAGES**
- **CAMP STORE, SNACK BAR & ARCADE**
- **CLEAN RESTROOMS / SHOWERS**
- **LAUNDRY FACILITIES**
- **SWIMMING POOL, LAKE & POND**
- SANDY BEACHES / INFLATABLE WATER TOYS
- **JUMPING PILLOW & LARGE ACTIVITY FIELD**
- **VOLLEYBALL & BASKETBALL COURTS**

- **HORSESHOES & SHUFFLEBOARD**
- **18 HOLE MINI GOLF**

Call Today To Start Making Your Life-Long Camping Memories! 608.297.2002

- **ROW BOAT, PADDLE BOAT & CANOE RENTALS**
- **PLANNED ACTIVITIES & ENTERTAINMENT**
- **PEDAL KART RENTALS**
- **WAGON & BARREL TRAIN RIDES**
- DOG PARK / RUN
- FRIDAY NIGHT FISH FRY
- WIFI AVAILABLE AT OFFICE
- 18 HOLE DISC GOLF COURSE

















(608) 297 - 2002 | N1499 State Hwy 22 | Montello, WI 53949




# **RESERVE TODAY! 608-429-3244**

THE BEST CHILDHOOD MEMORIES ARE CREATED HERE!

KIDS

CAMP



### **EVERYTHING YOU NEED**

- Two NEW Outdoor Pools!!
- Heated Indoor Pool
- Swimming Beach with Toys
- Two Bark Parks (big dog and small dog)
- 5 Miles of Hiking Trails
- Game Room
- 3 Volleyball courts
- 4 Playgrounds
- Restaurant & Snack Bar
- Craft & Convenience Store

### **ACTIVITIES GALORE**

- 18 Hole Mini-golf
- Fox River Paddling Trips
- Canoe, Rowboat, Kayak, and Pedal Boat Rentals
- Theme Weekends & Activities
- Fishing Lake (no lincese needed)
- Outdoor Movies
- Mountain Bike Trail, BMX
   Course and Bike Rentals

## NO RV, NO PROBLEM

- Log Cabin Rentals
- Teardrop Camper Rentals
- Tipi Rentals

W6445 Haynes Road, Pardeeville, WI 53954 www.indiantrailscampground.com | 608-429-3244





**Grocery Store** 

RV Parts / LP Gas

Rec Hall / Game Room

Planned Activity Schedule

Gift Shop

Canoes / Paddle Boats

• Lighted Pavilion

• Hiking Trails / Hay Rides

Open All Year • Seasonal Sites Available 203040 DuBay Drive, Mosinee, WI 54455

(715) 457-2484

www.dubayshores.com e-mail: camp@dubayshores.com

> I-39/Hwy 51 between Wausau & Stevens Point, Exit #175 (Hwy 34), 2 mi. South on Hwy 34, left after bridge, 500 ft on DuBay Drive

> > Try Our Canoe Float on the Wisconsin River

> > > Your Hosts: The Stanek Family



#### LAKE ARROWHEAD CAMPGROUND, W781 Fox Ct., Montello, 53949920-

295-3000, Fax: 920-295-4001, www.lakearrowheadcampground.com, Email:  $camping fun@lake arrowhead camp ground.com, Season: 4/15\ to\ 10/15, Owner/$ Manager: The Malsack Family, Driving Directions: from Montello-Hwy 23 to Cty Rd C, east 7 miles straight ahead on Fox Ct, from Princeton-Hwy 23 West to C - 6 miles, turn left on Fox Ct., 2019 Rate Range: \$39.00 - \$68.00

WACO Satisfaction Guarantee - North shore of Lake Puckaway

Limited Accessibility for people with disabilities. Please call for specifics. Sites and Services: 238 Total Sites, 184 Full Hookups, 54 Water/Elec Hookups, 8 Pull

Throughs, 121 Seasonal Sites, 117 Overnight Sites, Dump station, Free showers, Offsite storage, LP gas, Groceries, Laundry, Snack bar, WIFI/Hot Spots, Wood for sale, Credit cards accepted

Recreation: Swimming pool, Swimming beach, Playground, Pavilion/Rec Hall, Game room, Jumping pillow, Outdoor movies, Fishing, Bait, Boat launch, Themed weekends, Planned activities, free wifi, 9x2 Mile Lake, Fishing, Pond,

To Rent: Rentals w/bathroom, Motorized watercraft, Non-motorized watercraft, Pedal carts, Golf carts, Pontoon, Kayak, Canoe, Fishing, Boats

Nearby: 5 Golf courses within 30 minutes, Princeton flea market,

Wisconsin Dells 40 miles

Restrictions: Quiet Time: 11 PM - 7 AM

GPS Coordinates: Long: 43.770714 Lat: -89.201447 - See ad page 21

LAKESIDE CAMPGROUND, N3510 E Tomahawk Tr., Montello, 53949

**920-295-3000,** Fax: 920-295-4001, www.lakearrowheadcampground.com, Email: campingfun@lakearrowheadcampground.com, Season: 4/15 to 10/15, Owner/ Manager: The Malsack Family, Driving Directions: from Montello- HWY 23 to Cty Rd C east 7 miles straight ahead on fox Ct. From Princeton - HWY 23 West to C, 6 miles left on Fox Ct.

WACO Satisfaction Guarantee - North Shore of Lake Puckaway

Limited Accessibility for people with disabilities. Please call for specifics.

Sites and Services: 116 Total Sites, 116 Full Hookups, 116 Seasonal Sites, Free show-

ers, Offsite storage, LP gas, Groceries, Laundry, WIFI/Hot Spots

Recreation: Swimming pool, Swimming beach, Playground, Pavilion/Rec hall, Fishing, Bait, Boat launch, Themed weekends, Planned activities, Access to Lake Arrowhead campground's activities and facilities

Nearby: Amish Country, Princeton Flea Market, Wisconsin Dells 40 miles

Restrictions: Quiet Time: 11PM - 7AM GPS Coordinates: 43.770714, -89.2014

WILDERNESS CAMPGROUND, N1499 State Rd 22, Montello, 53949

608-297-2002, Fax: 608-297-2300, www.wildernesscampground.com, Email: info@wildernesscampground.com, Season: Mid April to Mid October, Owner/ Manager: Robert & Melanie Weiss, Driving Directions: from Madison, take State Hwy 51 North to State Hwy 22, we are 12 miles North of Pardeeville on Hwy 22. From Princeton Hwy 23 west turn south on Hwy 22-7 miles south. From I 39 turn east onto Hwy 23 to Hwy 22 turn south 7 miles we are located on the west side of Hwy 22, 2019 Rate Range: \$30.00- \$150.00

#### Wooded, Clean, Quiet, & Congenial

Limited Accessibility for people with disabilities. Please call for specifics.

Sites and Services: 405 Total Sites, 213 Full Hookups, 192 Water/Elec Hookups, 70 Pull Throughs, 229 Seasonal Sites, 176 Overnight Sites, Dump station, Pay showers, Offsite storage, LP gas, Groceries, Laundry, Snack bar, WIFI/Hot Spots, Wood for sale, ATM, Credit cards accepted

Recreation: Swimming pool, Swimming beach, Pond, Playground, Ball diamond, Pavilion/Rec hall, Game room, Wagon rides, Jumping pillow, Outdoor movies, Skate park, Fishing, Bait, Trails Themed weekends, Planned activities, Gagaball, Basketball, Shuffle board, Mini golf, arts & crafts, 18 hole Disc golf, DJ and Karaoke, Volleyball To Rent: Sleeping cabins, Rentals w/bathroom, Rentals w/kitchenette, Rentals ADA compliant, Non-motorized watercraft, Pedal carts, Kayak's, Canoes, Paddle Boat, Disc golf discs

Nearby: Golf course, Wisconsin Dells, Amish country

Restrictions: Quiet Time: 10 pm to 8 am Sun. thru Thurs. 11pm 8am Fri. & Sat No Smoking or pets in Rental units

GPS Coordinates: Lat.43.69356606280833 Long. -89.32611663491821

See ad page 23

#### **MOSINEE**

#### LAKE DU BAY SHORES CAMPGROUND, 203040 DuBay Drive,

Mosinee, 54455, 715-457-2484, www.dubayshores.com,

Email: camp@dubayshores.com, Season: Open Year round, Owner/Manager: Dennis Stanek, Driving Directions: 14 miles N of Stevens Point, 14 miles S of Wausau, Hwy 51 & I-39, exit 175, 2 miles south on Hwy 34, left on DuBay Drive, 2019 Rate Range: \$29.00 - \$60.00

#### 6,700 Acres of Water

Sites and Services: 170 Total Sites, 24 Full Hookups, 140 Water/Elec Hookups, 10 Pull Throughs, 100 Seasonal Sites, 70 Overnight Sites, Dump station, Free showers, LP gas, Groceries, Laundry, WIFI/Hot Spots, Wood for sale, Credit cards accepted Recreation: Swimming beach, Playground, Pavilion/Rec hall, Game room, Wagon rides, Fishing, Bait, Boat launch, Trails, Themed weekends, Planned activities, To Rent: Motorized watercraft, Non-motorized watercraft, Camping Trailers Nearby: Numerous Golf courses, Mead wild life area, Nine Mile Recreation area Restrictions: Quiet Time: 11:00 PM to 8:00 AM, Visitors Must Register and pay visitor fee before entering campground-No pine, Spruce, Ash, or pallet lumber may be brought in for firewood

GPS Coordinates: Lat: N44°42.614′ Long: W89°41.779′ - See ad page 25

#### **NECEDAH**

#### MOONLITE TRAILS CAMPGROUND, LLC, W4641 9th Street E.

Necedah, 54646, 608-565-6936, Season: 4/15-11/30, Owner/Manager: Richard & Wendy Crosby, Driving Directions: from Necedah, 8 miles N on Cty Road G, then 2 miles E on 9th St., 2019 Rate Range: \$18.00 - \$25.00

#### **WACO Satisfaction Guarantee - Clean Quiet Family Camping**

Limited Accessibility for people with disabilities. Please call for specifics.

Sites and Services: 39 Total Sites, 31 Water/Elec Hookups, Dump station, WIFI/Hot Spots, Wood for sale

Recreation: Playground, Pavilion/Rec Hall, ATV trails

**Nearby:** Fishing, hunting, ATV Trails

#### ST. JOSEPH RESORT, W5630 Hwy 21, Necedah, 54646

608-565-7258, www.stjosephresort.com, Season: April to November, Owner/ Manager: Tammy & Mike Istvanek, Driving Directions: 1 mile east of HWY 80 on HWY 21 between the yellow and Wisconsin Rivers,

2019 Rate Range: \$25 day \$125 Week

#### WACO Satisfaction Guarantee - Quiet, Spacious, Friendly, Secure

Sites and Services: 40 Total Sites, 40 Water/Elec Hookups, 20 Pull Throughs, 20 Seasonal Sites, 20 Overnight Sites, Dump station, Free showers, Laundry, WIFI/Hot, Spots Wood for sale, Credit cards accepted

**Recreation:** Swimming beach, Playground, Fish cleaning house, Trails, ATV trails To Rent: Sleeping cabins, Rentals w/bathroom, Rentals w/kitchenette, Housekeeping rentals

Nearby: Lakes, Rivers, Refuge Restrictions: Quiet Time: 10PM

#### SUMMER HIDEAWAY RV CAMPGROUND RESORT, W4676 30th Street, Necedah, 54646, 608-565-3825, www.summerhideawayrv.com,

Email: discover9@tds.net, Season: 4/15-10/15, Owner/Manager: Laurie & Jim Lewis Erin & Tim Voll, Driving Directions: from 190/94 to exit 69Mauston, turn left to Hwy 58, turn right on Hwy 58 to Hwy G after the BP Station the Hwy G that leads to Buckhorn State Park Turn right on Hwy G. Follow Hwy G 5.5 miles past the Buckhorn Bridge to 30th Street. Turn left, Summer Hideaway is 1/2 mile down 30th St. on the

#### **Seasonal Camping Family - Friendly Campground**

Sites and Services: 269 Total Sites, 269 Full Hookups, 8 Pull Throughs, 257 Seasonal Sites, 25 Overnight Sites, Free showers, LP gas, Laundry, WIFI/Hot Spots, Wood for sale, Credit cards accepted

Recreation: Swimming pool, Playground, Pavilion/Rec hall, Outdoor movies, Trails, ATV trails, Snowmobile trails, Themed weekends, Planned activities, Volley ball, Horseshoes, Basketball, Golf pool, Chess/checkers, Shuffle Board, 9-hole Mini golf, Bocce ball

To Rent: Rentals w/bathroom, Rentals w/kitchenette, Park Model for rent

Nearby: Castle Rock Lake, Buckhorn State Park, WI Dells

Restrictions: Reservations Required, Quiet Time: 11 PM to 8 AM, Pets Leashed

THE REEL INN RV CAMPGROUND & LOG LODGE, N9671 State Rd 80, Necedah, 54646, 608-565-2262, www.thereelcampground.com, Email: michelebaumel@gmail.com, Owner/Manager: Michele Baumel Sites and Services: 25 Total Sites,

#### **NEKOOSA**

DEER TRAIL PARK CAMPGROUND, 13846 County Rd Z, Nekoosa, 54457 715-886-3871, www.deertrailparkcampground.com, Season: 4/15-10/15, Email: fun@deertrailparkcampground.com, Owner/Manager: Rose Family, Driving Directions: from Wisconsin Rapids Hwy 13 S to Hwy 73 N, left on County Road Z, South 3 miles, 2019 Rate Range: \$27.00 - \$92.00

#### WACO Satisfaction Guarantee - Plan Your Family Escape

Limited Accessibility for people with disabilities. Please call for specifics.

Sites and Services: 132 Total Sites, 132 Water/Elec Hookups, 20 Pull Throughs, 75 Seasonal Sites, 57 Overnight Sites, Dump station, Free showers, Groceries, Laundry, Public WIFI/Hot Spots, Wood for sale, Credit cards accepted

Recreation: Swimming pool, Pond, Playground, Pavilion/Rec hall, Game room, Wagon rides, Jumping pillow, Outdoor movies, Fishing, ATV trails, Themed weekends, Planned activities, Basketball, Horseshoes, Volleyball, Bingo, Mini golf To Rent: Rentals w/bathroom, Rentals w/kitchenette, Non-motorized watercraft,

Nearby: State Water Sking Championship, Wisconsin River, 3 Golf Courses Restrictions: Reservations Required, Quiet Time: 11 PM - 7 AM, No Smoking in Rentals

**GPS Coordinates:** N44.16'14.28 W89.52'33.82

HOMEGROUNDS RV PARK, W1312 Akron Drive, Nekoosa, 54457

888-704-6588, www.homegroundsrvpark.com, Season: 5/1-November, Owner/ Manager: Fritz Thistle, Driving Directions: off Hwy 13 - 45 miles north of Wisconsin Dells, 2019 Rate Range: \$30.00 - \$45.00

Sites and Services: 129 Total Sites, 129 Full Hookups, 104 Pull Throughs, Dump station, Free showers, Laundry, Wood for sale, Credit cards accepted

**Recreation:** ATV trails, Snowmobile trails, Trap shooting

Nearby: WTA Trap Shooting Range, Lake Arrowhead golf course & Petenwell Lake

Restrictions: Quiet Time: 11:00pm - 7:00am





N550 Gannon Road Lodi, WI 53555 (608) 592-5607

www.crystallakecampground.com

One of the Best Campgrounds in Wisconsin!

Amenities Include: Fishing, Swimming, Boating on 700 acre lake \* 300' Sandy Beach \* Land & Water Toys \* Olympic Size Swimming Pool \* Planned Activities

There is simply a resort for everyone with Crystal Lake RV Park.



#### **NEW LISBON**

LIL YELLOW RIVER LLC, N7989 HWY 80, New Lisbon, 53950 608-562-5355, 608-562-3027, www.mwt.net/~wehman, Season: Owner/Manager: Wehman, Irvin, Pearl & Irvin Jr Sites and Services: 100 Total Sites

#### **OXFORD**

COON'S DEEP LAKE CAMPGROUND, 348 Fish Lane, Oxford, 53952 608-586-5644, Fax: 608 519-4660, www.deeplakecampground.com, Email: coonsdeeplake@gmail.com, Season: 4/15-10/15, Owner/Manager: Maida Swenson-Fortune, Driving Directions: from Portage, N on 51, I-39 to exit 106, Oxford/Montello, W on 82 8 1/2 miles, turn N on County G 1/8 mile, turn W on Fish

Lane, 1/2 mile on right, 2019 Rate Range: \$25.00 - \$30.00 WACO Satisfaction Guarantee - Near famous Wisconsin Dells

Sites and Services: 62 Total Sites, 55 Full Hookups, 5 Water/Elec Hookups, 2 Water Only Hookups, 5 Overnight Sites, Dump station, Free showers, LP gas, Laundry, WIFI/ Hot spots, Wood for sale,

Recreation: Swimming beach, Playground, Game room, Fishing

To Rent: Non-motorized watercraft Nearby: Restaurant, Bait, Boat launch Restrictions: Quiet Time: 10PM, No Fireworks

#### **PARDEEVILLE**

DUCK CREEK CAMPGROUND, W6560 Cty Hwy G, Pardeeville, 53954 608-429-2425, Fax: 608-429-4448, www.duckcreekcampground.com

Email: duckcrcg@frontier.com, Season: April-October, Owner/Manager: Denny Endres & Kristi Mlodzik, Driving Directions: from Wyocena, 1 mile West of Rt 22 on Cty G, 2019

**WACO Satisfaction Guarantee - Shaded and Open Sites** 

Limited Accessibility for people with disabilities. Please call for specifics. Sites and Services: 133 Total Sites, 16 Full Hookups, 133 Water/Elec Hookups, 2 Pull Throughs, 81 Seasonal Sites, 48 Overnight Sites, Dump station, Pay showers, Groceries, Laundry, Restaurant/bar, WIFI/Hot Spots, Wood for sale, ATM, Credit cards accepted Recreation: Swimming beach, Pond, Playground, Pavilion/Rec hall, Game room, Wagon rides, Outdoor movies, Fishing, Bait, Trails, Themed weekends, Planned

To Rent: Rentals w/bathroom, 4 Sleeping cabins

Nearby: Golf courses, Casinos, Amish Shops, On Bike Route

Restrictions: Reservations Required, Quiet Time: 11:00 PM- 8:00 AM, Limit 2 pets per

site - See ad page 19

INDIAN TRAILS CAMPGROUND, W6445 Haynes Rd, Pardeeville, 53954 608-429-3244, www.indiantrailscampground.com, Season: 4/15-10/15,

Email: itcinfo@indiantrailscampground.com, Owner/Manager: Myrna, Dave & Tiffany, Driving Directions: from Pardeeville, 1 mile N on Hwy 22, then 1 mile West on Haynes Rd, 2019 Rate Range: \$46.00 - \$146.00

**WACO Satisfaction Guarantee - Your Family Destination Campground** 

Limited Accessibility for people with disabilities. Please call for specifics.

Sites and Services: 333 Total Sites, 173 Full Hookups, 333 Water/Elec Hookups, 34 Pull Throughs, 150 Seasonal Sites, 177 Overnight Sites, Dump station, Free showers, LP gas, Groceries, Laundry, Restaurant/bar, Snack bar, WIFI/Hot Spots, Wood for sale, ATM, Credit cards accepted

Recreation: Indoor pool, Swimming pool, Swimming beach, Pond, Playground, Ball diamond, Pavilion/Rec hall, Game room, Outdoor movies, Fishing, Bait, Trails, Themed weekends, Planned activities, Kayak & Canoe river trips, Teardrop rentals, Bike rentals, 2 outdoor heated pools

To Rent: Sleeping cabins, Rentals w/bathroom, Rentals ADA compliant, Non-motorized watercraft, Kids Tipi, Teardrop campers, Bikes

**Nearby:** Wisconsin Dells, Circus World Museum, Ice Age Trail

**Restrictions:** Reservations Required, Quiet Time: 11:00 PM - 8:00 AM, NO CARRY IN FIREWOOD = See ad page 24

PRIDE OF AMERICA CAMPING RESORT, W7520 W Bush Rd, Pardeeville, 53954, **800-236-6395**, **www.camppoa.com**, Email: info@camppoa.com, Season: 4/13-10/21, Owner/Manager: Mike Hagen, Driving Directions: from Portage 2 miles SE on 16/51, go left on Cty Trk P for 1.6 miles, go right on Cty Trk G for .6 mile, go left on West Bush Rd, driveway on left, 2019 Rate Range:\$35.00 - \$75.00

**WACO Satisfaction Guarantee - Paved Roads** 

Sites and Services: 399 Total Sites, 33 Pull Throughs, 250 Seasonal Sites, 122 Overnight Sites, Dump station, Free showers, LP gas, Groceries, Laundry, Restaurant/bar, Snack bar, WIFI/Hot Spots, Wood for sale, ATM, Credit cards accepted

Recreation: Swimming pool, Swimming beach, Pond, Playground, Pavilion/Rec hall, Game room, Wagon rides, Jumping pillow, Fishing, Bait, Themed weekends, Planned activities, Spray ground, Gem mining, Laser tag, Gaga ball

To Rent: Sleeping cabins, Rentals w/bathroom, Rentals w/kitchenette, Housekeeping rentals, Non-motorized watercraft, Pedal carts, Golf carts, Stand Up Paddle Boards

Nearby: Wisconsin Dells, Ice Age Trail, Golf

Restrictions: Quiet Time: 11:00 PM

GPS Coordinates: N 43 31.36, W 89 22.54 - See ad page 1



#### **PLOVER**

RIDGEWOOD ON THE RIVER, 4800 River Ridge Rd., Plover, 54467

715-344-8750, www.ridgewoodontheriver.us, Season: May - October, Email: info@ridgewoodontheriver.us, Owner/Manager: Michael & Kathleen Langlois, Driving Directions: from US 39 take Hwy 54/B, exit travel W on Hwy 54 - 7 miles. Campground on River Ridge Road exit and located directly on the Wisconsin River.

2019 Rate Range: \$2,000 - \$2,800

"The Northwoods Just Got a Little Closer" Sites and Services: 113 Total Sites, 113 Water/Elec

**Recreation:** Swimming beach, Playground, Fishing, Private boat slips, Private boat landing, Snowmobile trails, Beach on spring-fed lake, River access to two waterfront restaurants. Clean resort style bath-house with laundry.

To Rent: Waterfront camper unit rental. Riverfront, lakefront and interior sites and overnight sites,

Nearby: Golden Sands Speedway, Sentry World Class Golf Course, Crossroads Commons Shopping and Restaurant Center, University of Wisconsin Stevens Point. Restrictions: Reservations Required Quiet Time: 10:30 PM - 10:00 AM

**GPS Coordinates:** 44.4495-89.623

#### **PORTAGE**

**SKY HIGH CAMPING RESORT,** N5740 Sky High Dr, Portage, 53901 608-742-2572, www.skyhighcampingresort.com, Season: Year Round,

Email: info@skyhighcampingresort.com, Owner/Manager: Barb & Eric Anderson, Driving Directions: from I-90/94, exit 106, Hwy 33, W 1/2 mile to Cty W, left 1 1/2 miles to Rowley Road, left 1 1/2 miles to Sky High Drive, 2019 Rate Range: \$28.00 - \$52.00

Tenting to Large RV's

Sites and Services: 245 Total Sites, 144 Full Hookups, 89 Water/Elec Hookups, 26 Pull Throughs, 112 Seasonal Sites, 121 Overnight Sites, Dump station, Free Showers, Offsite storage, LP gas, Groceries, Laundry, Public phone, Restaurant/bar Snack bar, WIFI/Hot Spots, Wood for sale, ATM, Credit cards accepted

Recreation: Swimming pool, Playground, Ball diamond, Pavilion/Rec hall, Game room, Wagon rides, Outdoor movies, Trails, Themed weekends, Planned activities, 9 Holes Big Ball Golf, 9 Holes Mini-Golf

To Rent: Sleeping cabins, Rentals w/bathroom, Rentals w/kitchenette, Rentals ADA compliant, Pedal carts, Golf carts

Nearby: Wisconsin Dells, Devil's Lake, Lake Wisconsin

Restrictions: Quiet Time: 11 PM to 8 AM

GPS Coordinates: Lat 43°48799 Long 89°51207 - See ad page 28

#### **POYNETTE**

LAKE WISCONSIN CAMPGROUND, N3204 Cty Rd V, Poynette, 53955 608-635-0348, www.LakeWisconsinCampground.com, Season: 4/15-10/15, Email: info@lakewisconsincampground.com, Owner/Manager: Blake R. Young, Driving Directions: from I90/W39 to Exit 115, toward Lake Wisconsin/Poynette. Head West 5 miles to Cty Rd. V. Turn right. Campground is on the right,

2019 Rate Range: \$2000.00 - \$2300.00/Seasonal

Sites and Services: 150 Total Sites, 30 Full Hookups, 111 Water/Elec Hookups, 3 Pull Throughs, 141 Seasonal Sites, 9 Overnight Sites, Dump station, Free showers, Recreation: Playground, Pavilion/Rec hall, Game room, Fishing, Slip rentals, Free boat launch Restrictions: Quiet Time: 11pm - 7am

SILVER SPRINGS CAMPGROUND, LLC, N5048 Ludwig Rd, Rio, 53960 920-992-3537, Fax: 920-992-3534, www.silverspringscamp.com,

Email: fun4u@sscamprio.com, Season: 4/15 to 9/30, Owner/Manager: Michael & Rebecca Henry, Driving Directions: North of Rio about 4 miles off of Hwy 16, 2019 Rate Range: \$40.00 - \$145.00

**WACO Satisfaction Guarantee - Family And Group Camping** 

Limited Accessibility for people with disabilities. Please call for specifics. Sites and Services: 285 Total Sites, 5 Full Hookups, 140 Water/Elec Hookups, 140 Seasonal Sites, 145 Overnight Sites, Dump station, Pay showers, LP gas, Groceries, Laundry, Snack bar, WIFI/Hot Spots, Wood for sale, ATM, Credit cards accepted Recreation: Swimming pool, Swimming beach, Pond, Playground, Pavilion/Rec hall, Game room, Fishing, Bait, Trails, Themed weekends, Planned activities, Friday Night indoor movies, DJ/Band most weekends

To Rent: Sleeping cabins, Rentals w/bathroom, Rentals w/kitchenette, Non-motorized watercraft Nearby: Wisconsin Dells - 45mins

GPS Coordinates: N43°28.082 W89°10.334 - See ad page 25

SLEEPY DRAGON CAMPGROUND, N4003 Traut Road, Rio, 53960 **920-992-5157**, www.sleepydragoncampground.com, Season: 4/12 to 10/14, Email: sleepydragoncampground@gmail.com, Owner/Manager: Victor Chacon Jr., Driving Directions: from Jct of US 16 & CR-B, W 3 miles on CR-B to Traut Rd S 1 1/4 miles, 2019 Rate Range: \$20.00 - \$60.00

Wooded 90 Acres 135 Sites

Sites and Services: 135 Total Sites, 81 Full Hookups, 50 Water/Elec Hookups, 2 Elec Only Hookups, 2 Water Only Hookups, 8 Pull Throughs, 70 Seasonal Sites, 65 Overnight Sites, Dump station, Pay showers, Offsite storage, LP gas, Groceries, Snack bar, WIFI/Hot Spots, Wood for sale, Credit cards accepted

Recreation: Swimming pool, Playground, Pavilion/Rec hall, Game room, Outdoor movies, Trails, Planned activities, 9 hole chip-N-putt, Horseshoes, Volleyball, Basketball, Tetherball, BINGO

To Rent: Rentals w/bathroom, Pedal carts

Nearby: Madison, Poynette, Mud Lake

Restrictions: Reservations Required, Quiet Time: 10 PM - 8 AM GPS Coordinates: Latitude. 43°422680, Longitude. 89°304420

WILLOW MILL CAMPSITE, LLC, N5830 Co Hwy SS, Rio, 53960

920-992-5355, 800-582-0393, www.willowmillcampsite.com,

Email: abanes@centurylink.net, Season: 5/1 to 10/1, Owner/Manager: Derrick & Kristen Banes, Driving Directions: from Hwy 16, turn at Mobil gas station-Rio, go through town, turn right on Rio Street, turn left on Cty Hwy SS, 2 miles down on SS on the right, 2019 Rate Range: \$38.00 - \$40.00

WACO Satisfaction Guarantee - Planned Activities, Clean Facilities, Cabin Rental Sites and Services: 220 Total Sites, 220 Water/Elec Hookups, 170 Seasonal Sites, 50 Overnight Sites, Dump station, Pay showers, LP gas, Groceries, Laundry, Public Phone, WIFI/Hot Spots, Wood for sale, ATM, Credit cards accepted

Recreation: Swimming pool, Pond, Playground, Pavilion/Rec hall, Game room, Fishing, Bait, Planned activities, Paddle boats & Canoes to rent

To Rent: Sleeping cabins, Non-motorized watercraft, Cabin w/kitchen

Nearby: Wisconsin Dells, Madison Zoo, Baraboo Circus Restrictions: Reservations Required, Quiet Time: 11:00 PM, Pets on a leash & clean

up after

GPS Coordinates: Lat 43°48990 Long 89°22665 - See ad page 30

#### **STEVENS POINT**

VISTA ROYALLE CAMPGROUND - See listing page 20

RIVER'S EDGE CAMPGROUND, 3368 Campsite Dr., Stevens Point, 54482 715-344-8058, Fax: 715-341-1054, www.riversedgewisconsin.com,

Email: camp@riversedgewisconsin.com, Season: 4/15 to 10/15, Owner/Manager: Sarah & Troy, Driving Directions: coming Hwy 51 North, exit 163, right on Casimir RD, left on North 2nd St, first stop sign, go straight 2.2 miles on sunset, left on Maple Dr, right on Campsite Dr., 2019 Rate Range: \$35.00 - \$80.00

**WACO Satisfaction Guarantee - On beautiful Wisconsin River** 

Sites and Services: 265 Total Sites, 60 Full Hookups, 192 Water/Elec Hookups, 60 Pull Throughs, 120 Seasonal Sites, 142 Overnight Sites, Dump station, Pay showers, Offsite storage, LP gas, Groceries, Laundry, Restaurant/bar, Snack bar, Wood for sale, ATM, Credit cards accepted

Recreation: Swimming pool, Swimming beach, Pond, Playground, Pavilion/Rec hall, Game room, Jumping pillow, Outdoor movies, Fishing, Bait, Boat launch, Trails, Snowmobile trails, Themed weekends, Planned activities, Firetruck rides

To Rent: Rentals w/bathroom, Rentals w/kitchenette, Motorized watercraft, Pedal carts, Golf carts, bikes, pontoon

**Nearby:** 4 Golf Courses

Restrictions: Quiet Time: 11 PM to 8 AM

#### WISCONSIN DELLS

AMERICAN RESORT CAMPGROUND, 400 Co Rd A, Wisconsin Dells, 53965 800-433-3557, www.americanworld.com, Email: info@americanworld.com

Owner/Manager: Rich Makowski, 2019 Rate Range: \$29.00 - \$199.00

Sites and Services: 74 Total Sites, 45 Full Hookups, Recreation: Indoor pool, Playground, Game Room, Free Mount Olympus water and theme park plus Timbavati Park Tickets included free with stay

To Rent: Sleeping cabins, Tree Houses to rent

ARROWHEAD RV CAMPGROUND, W1530 Arrowhead Road.

Wisconsin Dells, 53965, 608-254-7344, 800-955-4188, Season: 4/15 to 10/15, www.rvonthego/wisconsin/arrowhead-rv-campground.com, Owner/Manager: Joe Geary. Driving Directions: from I-90/94, exit 85, 1 mile W on Hwy 12-16, then 1 mile S on Arrowhead Road, Campsite Prices Vary

#### Large, Wooded, Quiet Sites

Limited Accessibility for people with disabilities. Please call for specifics.

Sites and Services: 360 Total Sites, 30 Full Hookups, 60 Water/Elec Hookups, 8 Pull Throughs, 203 Seasonal Sites, Dump station, Free showers, Offsite storage, LP gas, Groceries, Laundry, Snack bar, WIFI/Hot Spots, Wood for sale, Credit cards accepted Recreation: Swimming pool, Playground, Pavilion/Rec Hall, Game Room, Wagon rides, Jumping Pillow, Outdoor movies, Trails, Themed Weekends, Planned Activities, Tennis 2, Basketball, Horseshoes, Volleyball, Mini Golf, Soccer Field

To Rent: Sleeping cabins, Rentals w/bathroom, Rentals w/kitchenette, Golf carts **Restrictions:** Quiet Time: 11PM to 7AM, Pets on sites limited, Reservations Preferred, Walk in welcome Space available, No Smoking in Rental Units

**BLUE LAKE COMMUNITY SEASONAL CAMPGROUND, 3531 County** Road G, Wisconsin Dells, 53965, 608-856-4376, Season: April 15 - October 15, www.

bluelakecampgrounddells.com, Email: magimae@mags.net, Owner/Manager: Mark, Driving Directions: From Wisconsin Dells: WI-23W about 7miles, Left on HWY G for 6.5 miles. From Interstate 39-Exit 106 West on HWY 82 towards Oxford 9 miles -turn Left going South on Cty HWY G, 2.5 miles.

#### Wisconsin Dells, Jordan Lake, Parker Lake

Sites and Services: 50 Total Sites, 25 Full Hookups, 25 Water/Elec Hookups, 50 Seasonal Sites, 3 Overnight Sites, Dump station, Free showers, Offsite storage, Laundry, WIFI/Hot Spots, Wood for sale,

Recreation: Pond, Pavilion/Rec hall, Game room, Kayaking on Blue Lake

To Rent: Sleeping cabins, Overnight camper rental

Restrictions: Quiet Time: 11:00 pm



N5830 Cty Hwy SS • Rio, Wisconsin • (920) 992-5355 1-800-582-0393 · www.willowmillcampsite.com

BONANZA CAMPGROUND & RV RESORT, 1770 Wisconsin Dells Pkwy, Wisconsin Dells, 53965, 608-254-8124, 800-438-8139, Season: 4/15 to 10/31, www.bonanzacamping.com, Email: info@bonanzacamping.com, Owner/ Manager: Colleen, Driving Directions: from 90/94 exit 92, follow 12 West 3 miles 2019 Rate Range: \$40.00 - \$60.00

Sites and Services: 200 Total Sites, 50 Full Hookups, 50 Pull Throughs, 25 Seasonal Sites, 125 Overnight Sites, Dump station, Free showers, LP gas, Groceries , Laundry, WIFI/Hot Spots, Wood for sale, ATM, Credit cards accepted

Recreation: Swimming pool, Playground, Pavilion/Rec hall, Game room,

**To Rent:** Sleeping cabins

Nearby: Noah's Ark, Mt. Olympus, Downtown Wisc. Dells

Restrictions: Quiet Time: 11PM -8AM

EDGE 'O DELLS CAMPING & RV RESORT, N555 US Hwy 12 & 16, Wisconsin Dells, 53965, 608-253-4275, Fax: 608-253-5959, Season: 4/1 to 10/15, www.edgeodells.com, Email: camping@edgeodells.com, Owner/Manager: Ken Roberts / Terri Erickson, Driving Directions: Exit #85 off 190/94, travel West on US Hwy 12 & 16 1/2 mile. Located on left side of road, 2019 Rate Range: \$20.00 - \$105.00

#### West of Wisconsin Dells on Hwy 12 & 16

Sites and Services: 78 Total Sites, 24 Full Hookups, 54 Water/Elec Hookups, 57 Pull Throughs, 16 Seasonal Sites, 62 Overnight Sites, Dump station, Free showers, Laundry, Restaurant/bar, WIFI/Hot Spots, Wood for sale, ATM, Credit cards accepted Recreation: Swimming pool, ATV trails, Snowmobile trails, Live Music Thurs - Sun, Sand Volleyball Courts, Horseshoe Pits, Hot Tub

To Rent: Sleeping cabins, Rentals w/bathroom, Rentals w/kitchenette, Restrictions: Quiet Time: 12:00 am - 7:00am, Walk-ins Welcome, 21 years old + older ONLY, April thru October

#### HOLIDAY SHORES CAMPGROUND & RESORT, INC, 3900 River Rd,

Wisconsin Dells, 53965, 608-254-2717, www.holiday-shores.com,

Season: May-October, Fax: 608-253-3050, Owner/Manager: The Ward Family, Driving Directions: from downtown Dells, 4 miles N on Hwy 13 or River Rd, 2019 Rate Range: \$32.00 - \$52.00

#### 2200 Ft Shore Frontage

Limited Accessibility for people with disabilities. Please call for specifics.

Sites and Services: 600 Total Sites, 20 Full Hookups, 123 Water/Elec Hookups, 21 Pull Throughs, 350 Seasonal Sites, 150 Overnight Sites, Dump station, Free showers, Offsite storage, LP gas, Groceries Laundry, Snack bar, WIFI/Hot Spots, Worship service, Wood for sale, ATM, Credit cards accepted

Recreation: Swimming pool, Swimming beach, Playground, Pavilion/Rec hall, Game room, Outdoor movies, Fishing, Bait, Boat launch, Themed weekends, Planned activities, Fire truck rides, 2 Pools, Club 21

To Rent: Sleeping cabins, Rentals w/bathroom, Rentals w/kitchenette, Motorized watercraft, Non-motorized watercraft, Golf carts, Motel units, Parasailing **Nearby:** Free passes to Chula Vista Water Park, Wisconsin Dells attractions discount coupons Restrictions: Reservations Required, Quiet Time: 10:30 pm - 8:00 am, No pets in rental units, No wood brought in = See ad page 34

RIVER BAY PREMIER CAMPING RESORT, P. O. Box 456, Wisconsin Dells, 53965, 608-254-7193, www.myriverbay.com, Season: 4/15 to 10/15, Email: reservations@myriverbay.com, Owner/Manager: Rhonda Oines, Driving Directions: from exit 85 off 90-94, W 3 miles on Hwy 12, right on 63rd St, left at stop sign on Hwy N, River Bay is 1st right

#### On The Wisconsin River

Sites and Services: 280 Total Sites, 30 Full Hookups, 75 Water/Elec Hookups, 25 Pull Throughs, Dump station, Pay showers, LP gas, Groceries, Laundry, Restaurant/bar, Snack bar, WIFI/Hot Spots, Wood for sale, ATM, Credit cards accepted

Recreation: Swimming pool, Playground, Game room, Skate park, Fishing, Bait, Boat launch, Fish cleaning house, Themed weekends, Princess Kay Paddle Wheel, **Boat-Book events** 

To Rent: Sleeping cabins, Rentals w/bathroom, Rentals w/kitchenette, Motorized watercraft, Non-motorized watercraft, Pedal carts, Golf carts, Family condos, Pontoons

Nearby: Horseback riding, Golf, Dells attractions

Restrictions: Reservations Required, Quiet Time: 11:00 PM GPS Coordinates: Lat 43.62748 Long -89.770958 - See ad page 35

30 www.wisconsincampgrounds.com

SHERWOOD FOREST CAMPING & R.V. PARK, 2852 Wisconsin Dells

Parkway, Wisconsin Dells, 53965, 608-254-7080, 877-474-3796,

Fax: 608-254-7234, www.sherwoodforestcamping.com, Email: info@sherwoodforestcamping.com, Season: 5/1 to 10/15, Owner/Manager: Bradley and Becky Gussel, Driving Directions: from I90/94 exit 87, east to Hwy's 12 & 16, Northwest 3 blocks

#### **WACO Satisfaction Guarantee - Near All Area Attractions**

Limited Accessibility for people with disabilities. Please call for specifics.

Sites and Services: 185 Total Sites, 46 Full Hookups, 133 Water/Elec Hookups, 25 Pull Throughs, 36 Seasonal Sites, 181 Overnight Sites, Dump station, Free showers, Offsite storage, LP gas, Groceries, Laundry, Public phone, Snack bar, WIFI/Hot Spots, Wood for sale, ATM, Credit cards accepted

Recreation: Swimming pool, Playground, Pavilion/Rec hall, Game room, Wagon rides, Outdoor movies, Trails, Themed weekends, Planned activities, Splash pad

To Rent: Sleeping cabins Rentals w/bathroom, Pedal carts Nearby: Boat & Duck Tours, Water parks, Mini-golf parks

Restrictions: Quiet Time: 10 PM - 7 AM

**STAND ROCK CAMPGROUND,** N570 County Rd N, Wisconsin Dells, 53965 608-253-2169, www.standrock.com, Email: cvohaska@gmail.com, Season: 4/15-10/15, Owner/Manager: Bill & Cheryl Vohaska, Driving Directions: from I-90/94 exit #85, Hwy 12/16 E to 60th St, 1/10 mile, turn left, 2019 Rate Range:\$46.00 - \$49.00

#### **WACO Satisfaction Guarantee - Quiet Family Camping**

Sites and Services: 275 Total Sites, 175 Seasonal Sites, Dump station, Free showers, LP gas, Groceries, Laundry, Restaurant/bar, Snack bar, WIFI/Hot Spots, Wood for sale, Credit cards accepted

Recreation: Swimming pool, Pond, Playground, Pavilion/Rec Hall, Game Room, Fishing, Bait, Trails

Nearby: Dells attractions, Boat launch, Water parks

Restrictions: Reservations Required, Quiet Time: 10 PM - 7 AM, No Motorized cycles, ATV'S or Scooters

#### WANNA BEE CAMPGROUND & RV RESORT, E10096 Trout Rd,

Wisconsin Dells, 53965, 608-253-3122, www.wannabeecampground.com, Email: wannabeeinthedells@gmail.com, Season: 4/15 to 10/20, Owner/Manager: Jeff & Abigail Campbell, Driving Directions: from I-90/94, exit #87, right at light-Trout Rd, follow signs for 1 1/2 miles, 2019 Rate Range: \$29.00 - \$45.00

#### **Mostly Wooded, Quiet Camping**

Sites and Services: 118 Total Sites, 23 Full Hookups, 39 Water/Elec Hookups, 4 Pull Throughs, 15 Seasonal Sites, 92 Overnight Sites, Dump station, Free showers, LP gas, Laundry, Restaurant/bar, Wood for sale, ATM, Credit cards accepted

Recreation: Swimming pool, Playground, Pavilion/Rec hall, Game room, Volleyball, Horse shoes, basketball court

To Rent: Sleeping cabins, Rentals w/bathroom, Rentals w/kitchenette, Pedal carts, Mini golf Nearby: Water/Amusement Parks, Shopping, Golf

Restrictions: Quiet Time: 10:30 pm to 8:00 am, No Pets Allowed in Cabins

GPS Coordinates: Lat: 43.608584, Long: -89.2883963

**DELL PINES CAMPGROUND,** E10562 Shady Lane Road, Baraboo, 53913 608-356-5898, Fax: 608-356-5169, www.dellpines.com, Season: 4/19 to 10/13, Email: camp@dellpines.com, Owner/Manager: Rob & Kara Traxler, Driving Directions: from I-90/94 exit 92 left to Baraboo, Exit 214 Left to stop light. Left on Business 12 Cty Trunk BD 1Mile, Left on Shady Lane Rd. Campground on right side 3/4 Mile, 2019 Rate: Campsites \$41.00 - 57.00, Rentals \$75.00 - 155.00

WACO Satisfaction Guarantee - Friendly, Fully Handicapped Facilities Sites and Services: 151 Total Sites, 54 Full Hookups, 97 Water/Elec Hookups, 8 Pull

Throughs, 35 Seasonal Sites, 116 Overnight Sites, Dump station, Free showers, Offsite storage, LP gas, Groceries, Laundry, WIFI/Hot Spots, Wood for sale, Credit cards accepted Recreation: Swimming pool, Playground, Pavilion/Rec hall, Game room, Trails,

Themed weekends, Planned activities, Fun & Family friendly campground To Rent: Sleeping cabins Rentals w/bathroom, Rentals w/kitchenette, Pedal carts, Golf carts Nearby: Wisconsin Dells, Mirror Lake State Park, Devils Lake State Park

Restrictions: Quiet Time: 11PM - 7AM, No motorcycles, No pets or smoking in Rentals

#### WISCONSIN DELLS KOA, S235A Stand Rock Road, Wisconsin Dells, 53965 608-254-4177, 800-254-4177, Fax: 608-254-4177, www.wisdellskoa.com,

Email: wd.koa@frontier.com, Season: 4/21-10/15, Driving Directions: I-90/94 from East take exit 87 Hwy 13 N, left at third stop light on Stand Rock Road; from West take exit 85, left on Hwy 12, left on Cty A, right on Stand Rock Road, before bridge, 2019 Rate Range: \$38.00 - \$95.00

WACO Satisfaction Guarantee - Great People, Great Camping, Great Location Limited Accessibility for people with disabilities. Please call for specifics.

Sites and Services: 131 Total Sites, 68 Full Hookups, 5 Water/Elec Hookups, 30 Elec Only Hookups, 6 Water Only Hookups, 21 Pull Throughs, 109 Overnight Sites, Dump station, Free showers, LP gas, Groceries, Laundry, Cable/tv/hookup, Snack bar, WIFI/ Hot Spots, Wood for sale, ATM, Credit cards accepted

Recreation: Playground, Pavilion/Rec hall, Game room, Outdoor movies, Planned activities, Free WIFI, Free shuttle to casino

To Rent: Sleeping cabins, Rentals w/bathroom, Housekeeping rentals, Pedal carts,

Nearby: Noah's Ark, Mt Olympus, Ho-Chunk Casino

Restrictions: Quiet Time: 10 PM - 8 AM, No pets in Rental Units

**GPS Coordinates:** Lat. 43.635956, Long. 89.785472



# SET YOUR SITES ON FUN!

Everyone's a happy camper when they're sleeping under the stars in Wisconsin Dells. With over 3,200 campsites, including rustic wooded sites, RV hookups and specialty cabins, the Dells gives campers all of the fresh air, scenic views and outdoor fun they want along with the amenities they need. And, don't forget about all of the rides, slides and attractions nearby that make Wisconsin Dells "The Waterpark Capital of the World!®"

Al's Fox Hill RV Park & Campground

(608) 356-5890 or (888) 236-9445 foxhillrvpark.com

**American Resort & Treehouses** (608) 253-4451 or (800) 433-3557 americanworld.com

**Arrowhead Resort Campground** (608) 254-7344 or (800) 955-4188 arrowheadcampresort.com

Baraboo Hills Campground, Inc (608) 356-8505 baraboohillscampground.com

**Bonanza Campground & RV Park** (608) 254-8124 or (800) 438-8139 bonanzacamping.com

**Dells Timberland Camping Resort** (608) 254-2429 or (800) 774-0535 dellstimberland.com

Ho-Chunk RV Resort & Campground (608) 666-2040 ho-chunkrvresort.com

**KOA - Wisconsin Dells** (608) 254-4177 or (800) 254-4177 wisdellskoa.com

**Red Oak Campground** (608) 356-7304 redoakcampground.com

River Bay Premier Camping Resort (608) 254-7193 or (800) 443-1112 dellsriverbay.com

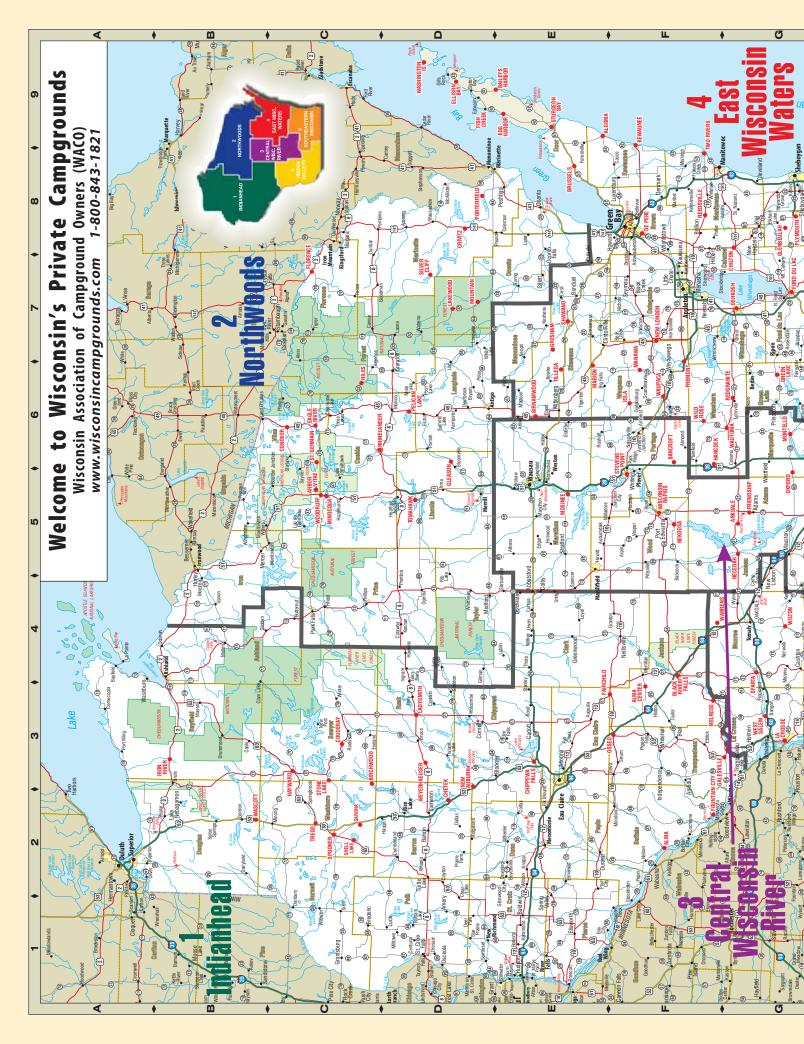
**Sherwood Forest** Camping & RV Park (608) 254-7080 or (877) 474-3796 sherwoodforestcamping.com

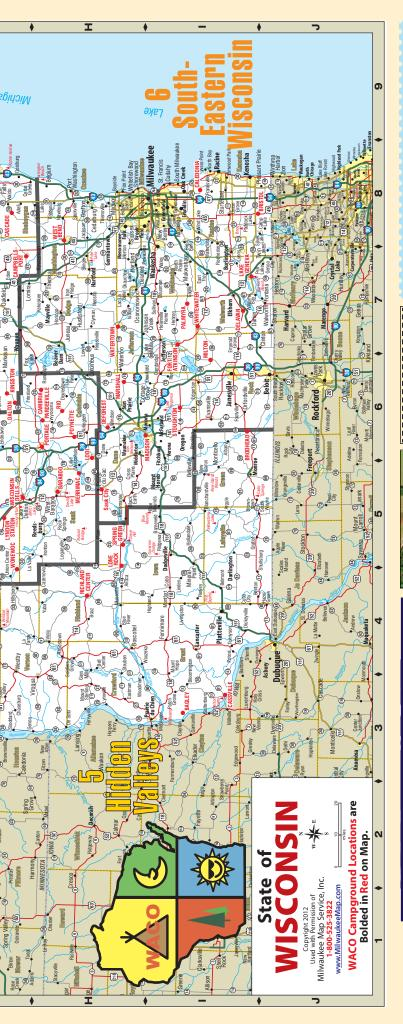
Yogi Bear™ Camp-Resort & Water Playground (608) 254-2568 or (800) 462-9644 dellsjellystone.com

**Yukon Trails Camping** (608) 666-3261 yukontrailscamping.com

Plan your camping getaway today at (800) 223-3557 or CampinTheDells.com









WIN!

February 1 - 3, 2019

Register to win \$500.00 in FREE CAMPING at the WACO booth!

NAME

**EMAIL ADDRESS** 

CELL PHONE

www.madisonrvshow.com



#### 1 NIGHT FREE WHEN YOU BUY 2 NIGHTS

SITES ONLY

Call 1-888-236-9445

www.foxhillrvpark.com

Offer not available on-line. Not valid on Holiday weekends or event weekends. Not valid with other offers.

#### Spring Lake Retreat & Campground

BUY 2 NIGHTS, GET 1 NIGHT FREE

Sites Only.

Call 920-349-CAMP (920-349-2267) www.springlakeretreat.org

**Dells Area Camping Adventure!** 90+ Acres of Nature to Explore! Groups | Events | Wedding **Unique Dells Area Discounts!** FREE DIY Maker Kit for Kids! Glamping Tents with AC!

#### MAY 19th & 20th, 2019

**WACO** member campgrounds support and appreciate all our armed forces do! We celebrate them with many members offering low or no cost camping! Some WACO members also offer discounts and free camping to other Hero's like paramedics, nurses, etc, so check out our website for more information. www.wisconsincampgrounds.com



**FOLLOW US ON** 








# HOLIDAY SHORES CAMPGROUND - RESORT



An Award Winning natural shoreline paradise on the beautiful Wisconsin River 3901 River Road - Wisconsin Dells, WI 53965 - (608) 254-2717 www.holiday-shores.com



























All Major Credit Cards Accepted

Great Shore Line and Pond Fishing
Snack Bar with Outdoor Observation Deck
Beach, Adult and Kiddie Pool Swimming
Boat Launch, Marina, Boat slips, Gas
Outdoor Movie Theatre
6 Fun Filled Playgrounds



Seasonal Sites, Tent Sites
Pull Through Sites For Big Rigs
Club 21, Sleeping Cabins
Fully Supplied Camp Store
Park Model Rentals & Sales
Boat Rentals, Sales & Service

The Ward Family







PRINCESS KAY: The only Paddlewheel Riverboat in the Dells. Call for scheduling & reservations

# Campground

Located on the Beautiful Wisconsin River, Log Cabin, Park Model, Family Condo Rental, Bayside Bar & Grill (Great Food!),

cruise at the same time you book your camping you'll receive special for sporting events, Store/Ice/Firewood/Bait, Fun Rentals, Overnight & Seasonal Sites, Boat Launch On Site,

Play Areas/Gameroom, Special Events, Heated Pool, Showers, amily Assist Room, Big Rig Sites (30-50 Amp Pull Throughs), Laundry Wooded Tent Sites, Pontoon Rentals, access to ATV & Snowmobile Trails

### The Princess Kay is the shining star of the Dells!

Enjoy beathtaking charters that include rehearsals, weddings and anniversaries, family and class reunions, graduation parties corporate meetings, staff parties, birthday celebrations, bachelor or bachelorette parties and so much more! Choose your cruise!







We accommodate tents to big rigs! Relax in your shady, beautifully wooded campsites-secluded, yet just minutes from the excitement of the Dells!

### **FAMILY PACKAGE:** WEEKDAY SPECIAL

2 ADULTS & 2 CHILDREN

• 3 nights camping W/E site Free fishing boat for 8 hours Free 8 hour 4 passenger golf cart rental

WACO Special: \$149 Regularly \$335

# **RENTAL PACKAGE**

April, May & September

#### **4 PEOPLE**

• 2 nights in a standard log cabin 2 free bundles of wood Free fishing boat for 8 hours

WACO Special: \$225 - Reg. \$340

### **Early or Late Season Camping Special**

April 15-May 15 or Sept. 15-Oct. 15 Leave camper on-site; can camp every day if you desire

# WACO Special: \$225 - Reg. up to \$900

Better yet...leave your camper on-site for fall & winter Sept. 15 to May 15: **\$599** 

# **Offseason Camping Special**

If you book your

April • May • September • October 2 ADULTS & 2 CHILDREN

- 2 nights camping W/E site
- Free fishing boat for 8 hours
  - Bundle of wood Smores package

WACO Special: \$75 - Reg. \$150

1 FREE NIGHT with purchase of 2 nights with purchase of 2 nights weekends. Not valid with any other special offer, discount or already on sale items. Not valid with existing reservations. Not redeemable for cash. Limit one per reservation. Other restrictions may apply.

W1147 River Bay Road • Lyndon Station, WI 53944 • Phone 608-254-7193 • 800-443-1112 10 minutes from Wisconsin Dells

email: reservations@dellsriverbay.com - www.dellsriverbay.com

YOGI BEAR JELLYSTONE PARK, S1915 Ishnala Rd, Wisconsin Dells, 53965 608-254-2568, 800-462-9644 Fax: 608-254-8071, www.dellsjellystone.com,

Email: reservations@dellsjellystone.com, Season: 5/10 to 9/15, Owner/Manager: Brent Gasser, Driving Directions: from I-90/94 take exits #92 or #89 and follow the Yogi Bear ™signs, 2019 Rate Range: \$39.00 - \$119.00

#### **WACO Satisfaction Guarantee - Best Value in Dells!**

Limited Accessibility for people with disabilities. Please call for specifics.

Sites and Services: 245 Total Sites, 45 Full Hookups, 150 Water/Elec Hookups, 8 Pull Throughs, 245 Overnight Sites, Dump station, Free showers, Offsite storage, LP gas, Groceries, Laundry, Restaurant/bar, Snack bar, WIFI/Hot Spots, Wood for sale, ATM, Credit cards accepted

Recreation: Swimming pool, Swimming beach, Playground, Pavilion/Rec hall, Game room, Wagon rides, Outdoor movies, Amusement rides, Fishing, Trails Themed weekends, Planned activities, Whirlpool, Activity pool, Water playground, New 2019: Sparkly clean renovated bathrooms

To Rent: Sleeping cabins, Rentals w/bathroom, Rentals w/kitchenette, Rentals ADA compliant, Housekeeping rentals, Non-motorized watercraft, Golf carts, Mini Golf, Kayaks

Nearby: Wisconsin Dells, Noah's Ark, Tommy Bartlett Show

Restrictions: Quiet Time: 10:30 PM

#### WISCONSIN RAPIDS

COZY-INN RV PARK, 2710 Plover Rd., Wisconsin Rapids, 54494 715-423-1220, Fax: 715-421-4783, www.cozy-inn.net, Email: wileman@yahoo.com, Season: Year Round, Owner/Manager: La Vonna & Steve Wileman, Driving Directions: from Hwy 51 take Plover exit West, 2019 Rate Range:\$35.00 **WACO Satisfaction Guarantee** 

Limited Accessibility for people with disabilities. Please call for specifics.

Sites and Services: 17 Total Sites, 17 Full Hookups, 1 Pull Through, 15 Seasonal Sites, 17 Overnight Sites, Dump station, Free showers, Laundry, Cable/tv/hookup, WIFI/ Hot Spots, Wood for sale, Credit cards accepted

Recreation: Pavilion/Rec hall, Boat launch, Trails To Rent: Rentals w/kitchenette, Motel units, Trailers Restrictions: Quiet Time: 10:00 PM

#### WONEWOC

CHAPPARAL CAMPGROUND LLC, S316 Dreamland Dr., Wonewoc, 53968 608-464-3200, www.chapparal.com, Email: chapparal@mwt.net, Season: 4/1-10/31, Owner/Manager: Dennis & Diane Plantenberg, Driving Directions: from Wisconsin Dells South on Hwy 23 to Hwy 33, West 18 miles, 2019 Rate Range: \$32.00 - \$45.00

#### WACO Satisfaction Guarantee - Mostly Wooded, Large Sites

Limited Accessibility for people with disabilities. Please call for specifics. Sites and Services: 101 Total Sites, 35 Full Hookups, 66 Water/Elec Hookups, 16 Pull Throughs, 35 Seasonal Sites, 66 Overnight Sites, Dump station, Pay showers, Laundry, Restaurant/bar, WIFI/Hot Spots, Wood for sale, Credit cards accepted Recreation: Swimming pool, Swimming Beach, Pond, Playground, Pavilion/Rec hall, Fishing, Trails, ATV trails, Themed weekends, Planned activities, First launch Cable Park in Wisconsin

To Rent: Sleeping cabins, Rentals w/bathroom, Rentals w/kitchenette, Golf carts, Bikes Nearby: Wisconsin Dells, Lake Redstone, Ho Chunk Casino

Restrictions: Reservations Required, Quiet Time: 10:00 PM, No wood brought in

The Wisconsin Association of Campground Owners honors Veterans, EMT's, Paramedics, Firefighters & Police Officers on Armed Forces Day during their Heroes Weekend, May 19th & 20th, 2019 by supplying deals, promotions, and offers.

#### $\star\star\star\star\star$ Participating Campgrounds $\star\star\star\star\star$

Al's Fox Hill RV Park and Campground • Annie's Campground Buffalo Lake Camping Resort • Camp 10 Campground • Camping In the Clouds Champions Riverside Resort • Crazy Horse Campground Deerhaven Campground • Dell Pines Campground • Duck Creek Campground **Evergreen Campsites • Grand Valley Campground** 

Green Acres Family Campground, LLC • Happy Acres Kampground • Hickory Oaks Indian Trails Campground • Jellystone Park Warrens • Lake Arrowhead Campground Maple View Campsites • Merry Mac's Campground • Milton KOA/Hidden Valley Resort Oasis Campground & Waterpark • O'Neil Creek Campground • Pelican Lake Campground Pineland Camping Park • Pride of America Camping Resort • River's Edge Campground Scenic Ridge Campground • Silver Springs Campground, LLC • Sky High Camping Resort

Sleepy Dragon Campground • Stoney Creek RV Resort • Terrace View Campsites Treeland Farm RV Park • Vista Royalle Campground • Weaver's Resort & Campground Wilderness Campground • Willow Mill Campsite, LLC

Please see participating campgrounds website for details.

EAST WISC	DK	81	
WATERS	Listing Page	Total Sites	See Pa
Ahnapee River Trails Campground, Algoma	37	65	
Annie's Campground, Gresham	39	200	
Apple Creek Campground, De Pere	38	155	
Baileys Woods Campground, Baileys Harbor	37	85	
Beach Harbor Resort and Campground, Sturgeon Bay	44	12	
Beantown Campground, Baileys Harbor	37	78	
Bear Lake Campground, Manawa	41	200	
Benson's Century Camping Resort, Campbellsport	37	250	3
Blue Top Resort, Fremont	39	60	
Breezy Hill Campground Fond Du Lac/Eden, Fond Du Lac	39	170	
Camp 10 Campground, Reedsville	42	89	
Circle R Campground, Oshkosh	41	125	
Deerhaven Campground, Waupaca	45	54	
Egg Harbor Campground & RV Resort, Egg Harbor	38	160	
			-
Evergreen Campsites, Wild Rose	45	431	-
Farmer Gene's Campground LLC, Marion	41	500	
Fish Creek Campground, Fish Creek	39	80	<u> </u>
Flanagans Pearl Lake Campsites, Redgranite	42	250	4
Frontier Wilderness Campground, Egg Harbor	38	240	
Grand Valley Campground, Kingston	41	221	3
Green Lake Campground, Green Lake	39	350	
Harbour Village Resort, Sturgeon Bay	44	200	
Hickory Oaks, Oshkosh	41	77	
Hoeft's Resort & Campground, Inc., Cascade	37	179	
Hucklberry Acres Campgrounds, New London	41	176	
Hy-Land Court, Ellison Bay	38	41	
lola Pines Campground, Inc., Iola	41	80	
Kalbus Country Harbor, Inc., Oshkosh	42	83	
Kewaunee RV & Campground, LLC, Kewaunee	41	74	
Lake of the Woods, Wautoma	45	300	4
Lakeview Campground, Chilton	38	150	
Maple View Campsites, Kewaunee	41	100	
Oakwood Bar - Restaurant & Campground, Wild Rose	45	103	
Pine Grove Campground, LLC, Shawano	44	251	
Plymouth Rock Camping Resort, Plymouth	42	670	4
Quietwoods South Camping Resort, Brussels	37	250	
Rose's Enchanted Forest Campground, LLC, Wild Rose	45	67	
Rustic Timbers Door County Camping, Egg Harbor	38	211	
Sleepy Hollow Farm Campground, Oshkosh	42	199	
Tilleda Falls Campground, Tilleda	44	45	
Tranquil Timbers Camping Resort, Sturgeon Bay	44	276	4
Village Inn on the Lake Hotel & RV Resort, Two Rivers	45	28	
Wagon Trail Campground LTD, Ellison Bay	39	145	
Washington Island Campground, Washington Island	45	94	
Waupaca S'more Fun Campground, Waupaca	45	115	4
Waupaca 3 more run campground, waupaca Westward Ho RV Resort & Campground, Glenbeulah	39	322	4
Wildlife Campgrounds, Birnamwood	37	150	
		232	
Wolf River Campground, New London	41		4
Yogi Bears Jellystone Fremont, Fremont	39	320	4

### **ALGOMA**

AHNAPEE RIVER TRAILS, E 6053 W. Wilson Road, Algoma, 54201

920-487-5777, www.ahnapee.com, Email: ahnapee@outlook.com, Season: May to 10/15, Owner/Manager: Joe & Sandy Weimer, Driving Directions: from Hwy 42 N 3.6 miles to Washington Rd .6 mile to Cty M, left on M, one mile to Wilson Rd, 2019 Rate Range: \$28.00 - \$38.00

### **WACO Satisfaction Guarantee - Gateway to Door County**

Sites and Services: 65 Total Sites, 47 Water/Elec Hookups, 3 Pull Throughs, Dump station, Free showers, Groceries, Laundry, WIFI/Hot Spots, Wood for sale, Credit cards accepted

Recreation: Swimming pool, Playground, Game room, Fishing, Trails, Lounge, Kayaks to rent

To Rent: Non-motorized watercraft, Canoes, Kayaks Restrictions: Quiet Time: 11:00 PM to 7:00 AM

### **BAILEYS HARBOR**

BAILEYS WOODS, 2701 County Hwy EE, Baileys Harbor, 54202

262-470-7091, Season: May 15 - Oct 31, Owner/Manager: Chuck & Ginny Terpstra, Driving Directions: Hwy 57 North to Bailey Harbor, West on Hwy F, 1/2 mile on Hwy EE, 2019 Rate Range: \$15.00 - \$30.00

Sites and Services: 85 Total Sites, Dump station, Free showers, Laundry, WIFI/Hot

Spots, Credit cards accepted **Recreation:** Playground

Nearby: Swimming, Boat launch, Bait and cleaning house Restrictions: Quiet Time: 10:00 PM - 7:00 AM, Pets on leash

BEANTOWN CAMPGROUND, 8400 Cty Rd F, PO Box 433, Baileys Harbor,  $54202, \bm{920\text{-}839\text{-}1439}, Fax: 920\text{-}839\text{-}9251, \bm{www.beantowncampground.com,}$ Email: jbench1962@yahoo.com, Owner/Manager: John Anderson, Driving

Directions: from 8398 Hwy F, 1 mile west off 57 Baileys Harbor,

2019 Rate Range: \$25.00 - \$98.00 **WACO Satisfaction Guarantee** 

Sites and Services: 78 Total Sites, 60 Full Hookups, 12 Water/Elec Hookups, 47 Pull Throughs, 15 Seasonal Sites, 63 Overnight Sites, Dump station, Free showers, Groceries, Laundry, Cable/tv/hookup, Snack bar, WIFI/Hot Spots, Wood for sale, Credit cards accepted

Recreation: Swimming pool, Playground, Pavilion/rec hall, Game room,

Snowmobile trails, Horseshoes, Bocce Ball

To Rent: Sleeping cabins, Rentals w/bathroom, Rentals w/kitchenette,

Housekeeping rentals

**Nearby:** Wineries, Micro Brews, Farm Markets

### **BIRNAMWOOD**

WILDLIFE CAMPGROUND, 183327 Schwede Ln, Birnamwood, 54414 715-449-3617, www.wildlifecampgrounds.com, Email: wildlife46@juno.com,

Season: Year Round, Owner/Manager: David & Patricia Schwede, Driving Directions: from North side of Mayflower Lake at the end of Schwede Lane. Cty N 2 miles West of Hwy 45 to Cty D, 1/2 mile South to Willow Lane. Or Hwy 29 to Cty D North, (Mile Marker 190) 5 miles, pass Mayflower Lake to Willow Lane.

Partial wooded sites

Sites and Services: 150 Total Sites, Dump station

Recreation: Swimming beach, Playground, Ball diamond, Fishing boat launch,

Snowmobile trail runs through campground

Nearby: Mt Bay Hiking & Bike trail, Golf course, Casino

Restrictions: Quiet Time: 10 PM No ATV's

### **BRUSSELS**

**QUIETWOODS SOUTH CAMPING RESORT, 9245** Lovers Lane, Brussels, 54204, 920-825-7065, 920-495-7065, Email: qws@centurytel.net,

www.quietwoodscamping.com, Season: 4/20 to 10/28, Owner/Manager: Chris & Mike Marchant, 2019 Rate Range: \$50.00 - \$160.00

WACO Satisfaction Guarantee - Shaded and open sites.

Sites and Services: 250 Total Sites, 30 Full Hookups, 220 Water/Elec Hookups, 50 Pull Throughs, 125 Seasonal Sites, 125 Overnight Sites, Dump station, Free showers, Offsite storage, Groceries, Laundry, Restaurant/bar, Snack bar, WIFI/Hot Spots, Wood for sale, ATM, Credit cards accepted

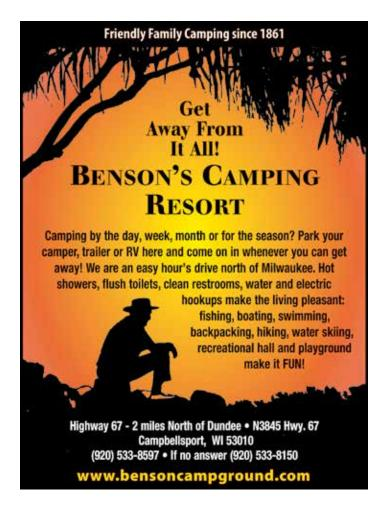
Recreation: Swimming pool, Pond, Playground, Ball diamond, Pavilion/Rec hall, Game room, Wagon rides, Outdoor movies, Fishing, ATV trails, Planned activities, Waterslide, Splash pad, Gaga ball

**To Rent:** Rentals w/bathroom, Rentals w/kitchenette, Pedal carts, Jumping

Nearby: Farm markets, Golf courses, Shopping

Restrictions: Reservations Required, Quiet Time: 11:00 PM - 8:00AM, Pet friendly

East Wisconsin Waters • 2019



### CAMPBELLSPORT

BENSON'S CENTURY CAMPING RESORT, N3845 State Road 67,

Campbellsport, 53010, 920-533-8597, 920-533-8150, Season: Mid May-10/15, www.bensonscampground.com, Owner/Manager: Nancy Benson, Driving Directions: from Milwaukee 45 North to hwy 67, 2 miles North of Dundee 2019 Rate Range: \$25.00- \$75.00

### Shaded and open sites

Limited Accessibility for people with disabilities. Please call for specifics.

Sites and Services: 250 Total Sites, Dump station, Pay showers, LP gas, Groceries, Wood for sale, ATM

Recreation: Swimming beach, Playground, Game room, Outdoor movies, Fishing Boat launch, Planned activities

To Rent: Boats & Canoes

Nearby: Road America, EAA Fly In, Wade House

Restrictions: Quiet Time: 11:00 PM, Tents & Pets Welcome (Must be kept on leash) See ad this page

### **CASCADE**

HOEFT'S RESORT & CAMPGROUND, INC. W9070 Crooked Lake Dr, Cascade, 53011, 262-626-2221, www.hoeftsresort.com, Email: hoeftsresort@aol.

com, Season: 5/1-10/15, Owner/Manager: Paul Hoeft, Driving Directions: 12 miles from Kewaskum on 45, N to 67, right 1/2 mile on SS and follow signs, 2019 Rate Range: \$34.00 - \$38.00

**WACO Satisfaction Guarantee - Northern Kettle Moraine Area** 

Limited Accessibility for people with disabilities. Please call for specifics.

Sites and Services: 179 Total Sites, 126 Seasonal Sites, 53 Overnight Sites, Dump station, Pay showers, Groceries, Laundry, Restaurant/bar, Snack bar, WIFI/Hot Spots, Wood for sale, ATM, Credit cards accepted

**Recreation:** Swimming beach, Playground, Game room, Fishing, Bait, Boat launch, Trails, Basketball court

To Rent: Housekeeping rentals, Non-motorized watercraft, Basketball court

Nearby: Road America, Golfing

Restrictions: Quiet Time: 10 PM - 8 AM, 7 1/2 hp limit on lake



### **CHILTON**

LAKEVIEW CAMPGROUND, N4475 Ledge Road P.O. Box 83, Chilton, 53014 920-439-1495, www.lakeviewrvparkandcabins.com, Season: 4/1 - 11/1, Email: lakeviewrvparkandcabins@gmail.com, Owner/Manager: Mike & Carol, Driving Direction: 1 1/2 miles South of town of Stockbridge. Just 25 minutes from Appleton, 20 Fond Du Lac, and Manitowoc East side of Lake Winnebago 2019 Rate Range: \$26.00 - \$43.00

### WACO Satisfaction Guarantee - Over Looking Lake Winnebago

Sites and Services: 150 Total Sites, 150 Water/Elec Hookups, 5 Elec Only Hookups, 73 Seasonal Sites, 63 Overnight Sites, Dump station, Pay showers, Offsite storage, Groceries, Laundry, Restaurant/Bar, Snack bar, WIFI/Hot Spots, Wood for sale, ATM, Credit cards accepted

Recreation: Swimming pool, Playground, Pavilion/Rec hall, Game room, Fishing, Snowmobile trails, Themed weekends, Planned activities, Disc & Mini golf, Shuffleboard, Basketball, Volleyball, Dog exercise-park, Nearby lake access, Gaga ball Nearby: Boat Launch, Golf, Hiking trail

Restrictions: Quiet Time: 11:00 PM

### **DE PERE**

APPLE CREEK, N3831 County Rd U, De Pere, 54115, 920-532-4386, Fax: 920-532-0133, www.applecreekcamping.com, Season: April to Nov, Email: mail@applecreekcamping.com, Owner/Manager: Pam Packee, Driving Directions: from Green Bay/Appleton-Hwy 41 to exit 154 (County Road U) NW 1/4 mile, 2019 Rate Range: \$30.00 - \$40.00

### WACO Satisfaction Guarantee - Shaded and Open Sites

Sites and Services: 155 Total Sites, 155 Water/Elec Hookups, 10 Pull Throughs, 20 Seasonal Sites, 135 Overnight Sites, Dump station, Pay showers, LP gas, Groceries, Laundry, Snack bar, WIFI/Hot Spots, Wood for sale, ATM, Credit cards accepted

Recreation: Pond, Playground, Pavilion/rec hall, Game room, Wagon rides, Planned activities, Heated swimming pool, Adjoining golf course, Lambeau Field To Rent: Sleeping cabins, Rentals w/bathroom, Rentals w/kitchenette

Nearby: Lambeau Field, Golf Course, Oneida Casino

Restrictions: Quiet Time: 10:30PM - 7:30AM must be 21 yrs. to rent site

GPS Coordinates: 44°356414-88°189934

### **EGG HARBOR**

EGG HARBOR & RV RESORT, 8164 State Hwy 42, Egg Harbor, 54209 920-868-3278, www.eggharborcampground.com, Season: Mid May-Mid October, Email: eggharborcampground@gmail.com, Owner/Manager: Mike andDebbie Armbruster, Driving Directions: 1 mile N of Egg Harbor on Hwy 42, 2019 Rate Range: \$37.00 - \$89.00

### **WACO Satisfaction Guarantee Wooded - Big Rig Friendly**

Sites and Services: 160 Total Sites, 117 Full Hookups, 28 Water/Elec Hookups, 30 Pull Throughs, 60 Seasonal Sites, 100 Overnight Sites, Dump station, Free showers, Groceries, Laundry, WIFI/Hot Spots, Wood for sale, Credit cards accepted Recreation: Swimming pool, Playground, Pavilion/Rec hall, Game room, Themed weekends, Trails

To Rent: Sleeping cabins, A-Frames/Cabins **Nearby:** Beaches, Shopping, Restaurants

Restrictions: Quiet Time: 10:30 PM, Must be 21 to rent site

FRONTIER WILDERNESS, 4375 Hillside Road, Egg Harbor, 54209

920-868-3349, Fax: 920-868-9601, www.frontierwildernesscampground.com, Email: frontierwildernesscampground@yahoo.com, Season: 5/1 to 10/31, Owner/ Manager: Todd Rasmussen, Driving Directions: from Sturgeon Bay 11 miles N on 42, turn right after Frontier Wilderness sign,

2019 Rate Range: Camping \$39.00 - \$42.00, Cabins: \$50.00 - \$110.00

### **WACO Satisfaction Guarantee - Beautiful Family Oriented**

Limited Accessibility for people with disabilities. Please call for specifics.

Sites and Services: 240 Total Sites, 5 Pull Throughs, 180 Seasonal Sites, 55 Overnight Sites, Dump station, Pay showers, LP gas, Groceries, Laundry, WIFI/Hot Spots, Wood for sale, ATM, Credit cards accepted

Recreation: Playground, Pavilion/rec hall, Game room, Planned activities, Heated Indoor Swimming pool

To Rent: Sleeping cabins, Bikes Nearby: Beaches, Shopping, Golf

### RUSTIC TIMBERS DOOR COUNTY CAMPING, 4906 Court Road,

Egg Harbor, 54209, 920-868-3151, Fax: 920-868-9861, Season: 5/15 to 10/31, www.rustictimbersdoorcountycamping.com, Email: rustictimbersdcc@gmail. com, Owner/Manager: Sherrie Patten, Driving Directions: from Sturgeon Bay N on Hwy 42, 10 miles to Sunnypoint Road, right 1/4 mile to Court Road, then left 1/2 mile, 2019 Rate Range: \$42.00 - \$200.00

### **WACO Satisfaction Guarantee - Near Green Bay Waters**

Sites and Services: 211 Total Sites, 75 Full Hookups, 200 Water/Elec Hookups, 40 Pull Throughs, 120 Seasonal Sites, 160 Overnight Sites, Dump station, Free showers, Offsite storage, LP gas, Groceries, Laundry, Restaurant/bar, Snack bar, WIFI/Hot Spots, Wood for sale, ATM, Credit cards accepted

Recreation: Swimming pool, Playground, Pavilion/Rec hall, Game room, Wagon rides, Jumping pillow, Outdoor movies, Themed weekends, Planned activities To Rent: Sleeping cabins, Rentals w/bathroom, Rentals w/kitchenette, Pedal carts,

Nearby: Beach, Shopping, Boating

Restrictions: Quiet Time: 11:00 PM - 7:30AM, Pet Friendly

### **ELLISON BAY**

HY-LAND COURT, 11503 HWY 42, Ellison Bay, 54210, 920-854-4850 www.hylandcourt.com, Email: camp@hylandcourt.com, Season: May 1 - November 1, Owner/Manager: Cameron Hilander, Driving Directions: located on Hwy 42, 2 miles North of Sister Bay, 2019 Rate Range: \$38.00 - \$45.00

WACO Satisfaction Guarantee - Quiet, Wooded, Landscaped, Spacious Sites Sites and Services: 41 Total Sites, 31 Full Hookups, 10 Water/Elec Hookups, Dump station, Free showers, Laundry, Cable/tv/hookup, WIFI/Hot Spots, Wood for sale Recreation: Parkwide-WI-FI, fire-rings, Ice, picnic tables. nearby beaches & parks

Nearby: Water Activities, Town and County/State Parks, Shopping Restrictions: Quiet Time: 10 PM, Reservations preferred

GPS Coordinates: Long: N45°10.864' Lat: W087°07.625'

WAGON TRAIL LTD, 1190 County Rd ZZ, Ellison Bay, 54210

920-854-4818, www.wagontrailcampground.com, Season: Mid May-Mid Oct, Email: wtc@wagontrailcampground.com, Owner/Manager: Tim & Kathy Guckenberg, Driving Directions: from Sister Bay, 6 miles NE on Cty Rd ZZ, 2019 Rate Range: \$30.00 - \$120.00

### WACO Satisfaction Guarantee - Wooded, by Lake Michigan

Sites and Services: 145 Total Sites, 12 Full Hookups, 123 Water/Elec Hookups, 9 Pull Throughs, 60 Seasonal Sites, 85 Overnight Sites, Dump station, Free showers, LP gas, Groceries, Laundry, WIFI/Hot Spots, Wood for sale, Credit cards accepted Recreation: Playground, Game room, Bait, Fish cleaning house, Trails, Horseshoes,

Volleyball, Hiking trails, Beach nearby

To Rent: Sleeping cabins, Rentals w/bathroom, Rentals w/kitchenette, Yurts

Nearby: Swimming beach, Boat launch, Swedish bakery

Restrictions: Quiet Time: 10 PM to 8 AM, 21 yrs. to rent site, No wood gathering

#### **FISH CREEK**

FISH CREEK CAMPGROUND, 3709 Cty Rd F P.O. Box 665, FISH CREEK, 54212,

920-495-2267, www.fishcreekcampground.com, Email: info@fishcreekcampground.com, Season: 5/1 to Mid-October, Owner/Manager: Bob Polomis & Annie Yang, Driving Directions: from Hwy 42 to Fish Creek. Right on Cty. Rd. F, 3/4 mile ahead on right, 2019 Rate Range: \$28.00 - \$34.00

### **Quiet Family Campground**

Sites and Services: 80 Total Sites, 71 Water/Elec Hookups, 26 Pull Throughs, 27 Seasonal Sites, 53 Overnight Sites, Dump station, Free showers, Laundry, WIFI/Hot Spots, Wood for sale, Credit cards accepted

Recreation: Playground, Pavilion/Rec hall, Game room, Fish cleaning house, Basketball court, Shuffleboard

Nearby: Fish Creek, Peninsula State Park, Northern Sky Theater

Restrictions: Quiet Time: 10 PM to 7 AM

### **FOND DU LAC**

BREEZY HILL FOND DU LAC/EDEN, N4177 Cearns Lane, Fond Du Lac, 54937, 920-477-2300, www.breezyhillcamp.com, Season: Year Round, Email: breezyhillcampground@gmail.com, Owner/Manager: Jon & Jennifer Wiltzius, Driving Directions: Take HWY 41 to Exit 92. Drive 1 1/2 miles East on CR B. Turn North on Cearns Lane by Breezy Hill Sign

### WACO Satisfaction Guarantee - Heated Pool, 2 Jumping Pillows, 2 Catch & release fishing ponds, Swimming pond

Limited Accessibility for people with disabilities. Please call for specifics.

Sites and Services: 170 Total Sites, 70 Full Hookups, 53 Water/Elec Hookups, 40 Pull Throughs, 47 Seasonal Sites, Dump station, Free showers, Offsite storage, LP gas, Groceries, Laundry, Snack bar, WIFI/Hot Spots, Wood for sale, ATM, Credit cards accepted

Recreation: Swimming pool, Swimming beach, Pond, Playground, Pavilion/rec hall, Game room, Wagon rides, Jumping pillow, Outdoor movies, Fishing, Bait, Trails, Themed weekends, Planned activities, 2 Catch & Release fishing ponds

To Rent: Sleeping cabins, Rentals w/bathroom, Pedal carts

Nearby: EAA Air Venture, Lakeside Park (Walleye Weekend), Kettle Moraine

Restrictions: Quiet Time: 10:00 PM - 8:00 AM, Pets on leash GPS Coordinates: Lat: 43°689265 Long 88°411578

### **FREMONT**

BLUE TOP RESORT, 1460 Wolf River Drive, Fremont, 54940 920-446-3343, www.bluetopresort.com, Email: bluetopresort@gmail.com, Season: April 15 - October 31, Owner/Manager: Reid & Alecia Raschke, Driving Directions: Hwy 41 North to Hwy 45 North on Hwy 10 West to Hwy 110 West, 11/2 miles past Fremont Bridge, 2019 Rate Range: \$26.00 - \$200.00

### WACO Satisfaction Guarantee - Grassy, Shady, Lake side, clean

Sites and Services: 60 Total Sites, 8 Water/Elec Hookups, 16 Elec Only Hookups, 4 Pull Throughs, 34 Seasonal Sites, 26 Overnight Sites, Dump station, Free showers, Offsite storage, Laundry, WIFI/Hot Spots, Wood for sale

Recreation: Swimming beach, Pond, Playground, Fishing Bait, Boat launch, Fish cleaning house, Horseshoes, Basketball, Sand Volleyball

To Rent: Motorized watercraft, 5 Cottages (Sleep 2-7), Rentals w/bathrooms, Rentals w/kitchenete, Fishing boats, Kayak, Paddle boards, Pontoons

Nearby: Golf Course, Tubing, Petting Zoo Restrictions: Quiet Time: 11PM - 8AM

YOGI BEARS JELLYSTONE FREMONT, E6506 Hwy 110, PO Box 497, Fremont, 54940, 920-446-3420, 800-258-3315, Fax 920-446-3450, Season: Mid-April to Mid-October, www.fremontjellystone.com, Owner/Manager: Kristina

Email: fremontry\_mgr@equitylifestyle.com, Driving Directions: from Appleton, go 22 miles W on US Hwy 10, 2019 Rate Range: \$27.00 - \$165.00

### WACO Satisfaction Guarantee - On beautiful Partridge Lake

Limited Accessibility for people with disabilities. Please call for specifics.

Sites and Services: 320 Total Sites, 88 Full Hookups, 155 Water/Elec Hookups, 40 Pull Throughs, 57 Seasonal Sites, 218 Overnight Sites, Dump station, Free showers, Offsite storage, LP gas, Groceries, Laundry, Restaurant/bar, Snack bar, WIFI/Hot Spots, Wood for sale, Credit cards accepted

Recreation: Swimming pool, Pond, Playground, Pavilion/rec hall, Game room, Wagon rides, Outdoor movies, Fishing Bait, Boat launch, Fish cleaning house, Trails, Themed weekends, Planned activities

To Rent: Sleeping cabins, Rentals w/bathroom, Rentals w/kitchenette, Rentals ADA compliant, Motorized watercraft, Non-motorized watercraft, Golf carts,

Housekeeping cottages with full bathroom, Pontoons

**Nearby:** Wolf River tubing, golf courses, canoe trips

Restrictions: Reservations Required, Quiet Time: 11:00 PM to 8:00 AM, 2 night minimum-Holiday 3 nights

### **GLENBEULAH**

WESTWARD HO RV RESORT & CAMPGROUND, N5456 Division Rd, Glenbeulah, 53023, 920-234-0133, 248-327-2367, Season: Mid-April to Mid-Oct., www.westwardhocampresort.com, Email: westwardho@suncommunities.com Owner/Manager: Tiffanie Butzen, Driving Directions: from Fond du Lac, 18 miles E on Hwy 23, S on Cty G, E on Cty T, 2019 Rate Range: \$31.00 - \$151.00

WACO Satisfaction Guarantee - Cabins, VIP, Rustic

Limited Accessibility for people with disabilities. Please call for specifics.

Sites and Services: 322 Total Sites, 12 Full Hookups, 99 Water/Elec Hookups, 3 Pull Throughs, 200 Seasonal Sites, 110 Overnight Sites, Dump station, Free showers, LP gas, Groceries, Laundry, Restaurant/bar, Snack bar, Worship service, Wood for sale, Public phone, ATM, Credit cards accepted

Recreation: Swimming pool, Playground, Pavilion/Rec hall, Game room, Outdoor movies, Trails, Themed weekends, Planned activities, Petting Farm, Saturday entertainment, Liquor Bar, Miniature golf

To Rent: Sleeping cabins, Rentals w/bathroom, Rentals w/kitchenette Cabins

Nearby: Wade House, EAA, Ice Age Museum

Restrictions: Quiet Time: 11pm-8am, No pets in VIP Rentals

### **GREEN LAKE**

GREEN LAKE, W2360 Hwy 23, Green Lake, 54941, 920-294-3543

Fax: 920-294-0650, www.greenlakecampground.com, Season: 4/13-10/21, Email: camp@greenlakecampground.com, Owner/Manager: Rick Pierce/Greg, Driving Directions: 1 mile W of Green Lake on Hwy 23,

2019 Rate Range: \$41.00 - \$150.00

### **WACO Satisfaction Guarantee - Nine Hole Golf Course**

Sites and Services: 350 Total Sites, 19 Full Hookups, 132 Water/Elec Hookups, 15 Pull Throughs, 195 Seasonal Sites, Dump station, Free showers, LP gas, Groceries, Laundry, Cable/tv/hookup, WIFI/Hot Spots, Wood for sale, Public phone, ATM, Credit cards accepted

Recreation: Swimming beach, Pond, Playground, Pavilion/Rec hall, Wagon rides, Outdoor movies, Fishing Bait, Trails, Themed weekends, Planned activities, Nine-Hole Golf Course, Four swimming pools

To Rent: Sleeping cabins, Rentals w/bathroom, Rentals w/kitchenette, Paddle Boards, Mini Golf

Nearby: 7 boat landings, 3 golf courses, Excellent restaurants

Restrictions: Ouiet Time: 11 PM

### **GRESHAM**

ANNIE'S CAMPGROUND, W12505 Roosevelt Road, Gresham, 54128, 715-787-3632, www. campground.com, Season: Year Round - Water off Mid-Oct. to Mid-April, Email: reservations@anniescampground.com, Owner/Manager: Ann M. Retzlaff, Driving Directions: halfway between Green Bay and Wausau, 2 miles North of Hwy 29 between Shawano and Wittenberg on Roosevelt Road, 2019 Rate Range: \$28.00 - \$52.00

### WACO Satisfaction Guarantee - Year Round, 155 acres Spacious, Brewery

Sites and Services: 200 Total Sites, 92 Water/Elec Hookups, 28 Pull Throughs, 80 Seasonal Sites, 120 Overnight Sites, Dump station, Free showers, Offsite storage, LP gas, Groceries, Laundry, Restaurant/bar, Snack bar, WIFI/Hot Spots, Wood for sale, Public phone, ATM, Credit cards accepted

Recreation: Swimming beach, Pond, Playground, Pavilion/Rec hall, Game room, Wagon rides, Jumping pillow, Space ball, Fishing, Bait, Trails, Snowmobile trails, Themed weekends, Planned activities, Indoor playground waterfall, Petting Zoo, Inflatable water park, Craft beers, Kids Camp June - August

To Rent: Sleeping cabins, Rentals w/bathroom, Rentals w/kitchenette, Rentals ADA compliant, Non-motorized watercraft, Pedal carts, Golf carts, Bikes, Trikes

Nearby: Whitewater Rafting, 3 Casinos, 3 Golf Courses

Restrictions: Quiet Time: 11 PM - 8 AM, Non-aggressive breeds < 65 exceptions

**GPS Coordinates:** N44° 50.363 W 088° 52.796



N5048 Ludwig Rd Rio, WI 53960 (920) 992-3537 silverspringscamp.com

Third Generation Owners Celebrating 50 Years in Business!

Pool - Beach - Inflatable Water Toys - Heated Pool - Playground - Camp Store Snack Shack - Arcade - Themed Weekends & Activities with a Band or DJ - Fishing Hiking Path - WiFi - Dump Stations - Full Hook-Up Sites - Water & Electric Sites - Cabins

Located: 45 Minutes North of Madison, between Columbus and Portage off of Hwy 16



### **IOLA**

IOLA PINES, INC., 100 Fairway Dr., Iola, 54945, 715-445-3489

www.iolapines.com, Season: 5/1-11/30, Owner/Manager: Eugene & Kristie Corazalla, Driving Directions: from Iola, County G & J, East 1/2 miles 2019 Rate Range: \$22.00 - \$30.00

WACO Satisfaction Guarantee - Shaded and open sites.

Sites and Services: 80 Total Sites, 2 Full Hookups, 78 Water/Elec Hookups, 3 Pull Throughs, 30 Seasonal Sites, 50 Overnight Sites, Dump station, Free showers, Groceries, WIFI/Hot Spots, Wood for sale

Recreation: Swimming pool, Playground, Pavilion/Rec hall, Game room, Outdoor movies, Snowmobile trails, Themed weekends, Planned activities

**Nearby:** Fishing, Golf, Dining Restrictions: Quiet Time: 11:00pm

### KEWAUNEE

KEWAUNEE RV &, LLC, 333 Terraqua Drive, Kewaunee, 54216, 920-388-4851 800-274-9684, www.kewauneerv.com, Season: 5/1- First Weekend in October, Owner/Manager: Kelly & Michael Remme, Driving Directions: from Kewaunee, N on Hwy 42 1.2 miles, left side (W), 2019 Rate Range: \$26.00 - \$45.00

WACO Satisfaction Guarantee - Large Pull Thru Sites

Sites and Services: 74 Total Sites, 50 Full Hookups, 24 Water/Elec Hookups, 64 Pull Throughs, 24 Seasonal Sites, 50 Overnight Sites, Dump station, Free showers, Offsite storage, LP gas, Laundry, WIFI/Hot Spots, Wood for sale

Recreation: Swimming pool, Playground, Game room, Barrel train rides

To Rent: Sleeping cabins, 4 Sleeping cabins

Nearby: Green Bay, Door County, Manitowoc/Two Rivers

Restrictions: Quiet Time: 11 PM - 7 AM

MAPLE VIEW CAMPSITES, N1267 Norman Road, Kewaunee, 54216

920-776-1588, Fax: 920-776-1009, www.mapleviewcampground.com,

Season: 5/1-10/15, Owner/Manager: Stan & Joyce LaCrosse, Driving Directions: from Kewaunee, 5 miles S on Hwy 42, then 3 miles W on Hwy G to Norman, left 500'S on Norman Rd., 2019 Rate Range: \$28.00 - \$50.00

### **WACO Satisfaction Guarantee**

Limited Accessibility for people with disabilities. Please call for specifics.

Sites and Services: 100 Total Sites, 25 Full Hookups, 65 Water/Elec Hookups, 5 Pull Throughs, 50 Seasonal Sites, 45 Overnight Sites, Dump station, Free showers, Offsite storage, Laundry, Wood for sale

Recreation: Swimming beach, Pond, Playground, Pavilion/rec hall, Wagon rides, Fishing

To Rent: Sleeping cabins, Non-motorized watercraft, Pedal carts

**Nearby:** Lake Michigan boat launch & fishing, Bay Beach Wildlife Sanctuary and Amusement Park, Lambeau Field

Restrictions: Quiet Time: 11:00pm

### KINGSTON

GRAND VALLEY CAMPGROUND, W5855 County Rd BH, Dalton, 53926, 920-394-3643, www.grandvalleycampground.com, Season: 4/1 to 11/30, Email: info@grandvalleycampground.com, Owner/Manager: The Stefan Family, Driving Directions: 2 1/2 miles W of Kingston on Cty B, or 5 miles S of Montello on Hwy 22, then 7 1/2 miles E on Cty B, 2019 Rate Range: \$40.00 - \$45.00

### **WACO Satisfaction Guarantee - Fun Family Campground**

Sites and Services: 221 Total Sites, 152 Seasonal Sites, 69 Overnight Sites, Dump station, Free showers, LP gas, Groceries, Laundry, Snack bar, WIFI/Hot Spots, Wood for sale, ATM, Credit cards accepted

Recreation: Swimming pool, Swimming beach, Playground, Pavilion/Rec hall, Game room, Wagon rides, Fishing, Themed weekends, Planned activities, Heated swimming pool, Mini Golf, Horseshoes, Volleyball, Basketball, Shuffleboard, Gaga Ball, Dog park, Rec. field

To Rent: Pedal carts, Rental units

Nearby: Grand River Marsh Wildlife Refuge, Princeton flea market, Green Lake, **Amish Stores** 

Restrictions: Quiet Time: 10:30 PM to 8:00 AM No Fireworks - See ad page 38

### MANAWA

BEAR LAKE CAMPGROUND, N4715 Hwy 22-110, Manawa, 54949,

920-596-3308, Fax: 920-596-BEAR, www.bearlakecampground.com, Email: bearlkcg@wolfnet.net, Owner/Manager: Bridget Conroy-Bailey & Ryan Conroy, Driving Directions: 10 miles E of Waupaca on Hwy 22-110,

2019 Rate Range: \$25.00 - \$35.00

### WACO Satisfaction Guarantee - Lakeside, 100% shaded

Sites and Services: 200 Total Sites, 10 Pull Throughs, 60 Seasonal Sites, Dump station, Pay showers, Offsite storage, Groceries, Laundry, Restaurant/bar, Snack bar, Wood for sale, ATM, Credit cards accepted

Recreation: Swimming beach, Playground, Ball diamond, Game room, Fishing, Bait, Boat launch, Themed weekends

To Rent: Non-motorized watercraft, Row boats, Paddle boats

**Nearby:** Tubing-canoeing, fine dining

Restrictions: Reservations Required, Quiet Time: 11:00 PM

East Wisconsin Waters • 2019

### MARION

FARMER GENE'S CAMPGROUND LLC, N11301 Kinney Lake Road, Marion, 54950, **715-754-5900,** Fax: 715-754-5793, www.farmergenescampground.com, Season: Year Round, Email: info@farmergenescampground.com, Owner/Manager: Gene Gagas/Brenda Zdroik

### **WACO Satisfaction Guarantee - Full Service**

Limited Accessibility for people with disabilities. Please call for specifics.

Sites and Services: 500 Total Sites, 500 Water/Elec Hookups, 315 Seasonal Sites, 185 Overnight Sites, Dump station, Pay showers, LP gas, Laundry, Restaurant/bar, Snack bar, WIFI/Hot Spots, Wood for sale, ATM, Credit cards accepted

Recreation: Swimming pool, Swimming beach, Playground, Wagon rides, Fishing, Bait, Boat launch, Snowmobile trails, Themed weekends, Planned activities, Free Kayaks, Boats, Bikes, Canoes, Activities

To Rent: Sleeping cabins, Non-motorized watercraft, Pedal carts, Golf carts Nearby: Shawano, Waupaca, Stevens Point, Wausau

Restrictions: Quiet Time: 11:00pm - 8:00am

#### **NEW LONDON**

HUCKLBERRY ACRES CAMPGROUND, E9005 Hucklberry Lane, New London, 54961, 920-982-4628, Email: hucklberryacres@reagan.com, www.hucklberryacrescampground@reagan.com, Owner/Manager: Holly & Jesse Koltz, Driving Directions: from Appleton, take 96 to Readfield, turn R on W; from Milwaukee, 41 to 45 N turn left on 96 to Readfield, turn R on W; from Green Bay, 54 to 45, 2019 Rate Range: \$28.00 - \$35.00

### **WACO Satisfaction Guarantee - Large Grassy Sites**

Limited Accessibility for people with disabilities. Please call for specifics. Sites and Services: 176 Total Sites, 8 Pull Throughs, 114 Seasonal Sites, Dump station, Free showers, Groceries, Restaurant/bar, Snack bar, Worship service, Wood for sale, ATM, Credit cards accepted

Recreation: Swimming beach, Pond, Playground, Pavilion/Rec hall, Game room, Wagon rides, Outdoor movies, Fishing, Bait, Trails, Snowmobile trails, Themed weekends, Planned activities

To Rent: Non-motorized watercraft

**Nearby:** EAA, Golf courses, Wolf River trips

Restrictions: Reservations Required, Quiet Time: 12 PM, No cancellations on holiday weekends, 3-day minimum, 1 night deposit on Credit Card - 3 day cancellation 2-day minimum on weekends

### WOLF RIVER CAMPGROUND, E8041 Cty Rd X, New London, 54961, 920-982-2458, Fax: 920-982-6122, www.wolfrivertrips.com,

Email: mrfwolfriver@gmail.com, Season: 4/15 to 10/15, Owner/Manager: Gary Flease, Mark Flease, Janet Koplien, Driving Directions: from New London take Cty X to Hwy 54W, turn S at Pine Tree Supper Club, 2019 Rate Range: \$31.00 - \$41.00

WACO Satisfaction Guarantee - Mostly wooded, many activities.

Sites and Services: 232 Total Sites, 40 Pull Throughs, 48 Seasonal Sites, Dump station, Pay showers, Laundry, Restaurant/bar, Snack bar, Wood for sale, ATM, Credit cards accepted

Recreation: Swimming beach, Pond, Playground, Pavilion/Rec hall, Game room, Fishing, Boat launch, Trails, Tubing, Canoeing, Float trips, Kayaks To Rent: Tubes, Canoes, kayaks

### **OSHKOSH**

CIRCLE R CAMPGROUND, 1183 Old Knapp RD, Oshkosh, 54902, 920-235-8909, Fax: 920-235-8925, www.circle-r-camp.com,

Email: info@circle-r-camp.com, Season: 5/1 to 10/15, Owner/Manager: Randy Streblow, Driving Directions: Off of Hwy 41 Exit 113 Go East 1 mile on "N" turn South 1 1/4 mile on Old Knapp Rd

Limited Accessibility for people with disabilities. Please call for specifics.

Sites and Services: 125 Total Sites, 40 Full Hookups, 85 Water/Elec Hookups, 30 Elec Only Hookups, 22 Pull Throughs, 40 Seasonal Sites, 85 Overnight Sites, Dump station, Free showers, Offsite storage, LP gas, Laundry, Restaurant/bar, Snack bar, WIFI/ Hot Spots, Wood for sale, ATM, Credit cards accepted

Recreation: Playground, Pavilion/Rec hall, Game room, Fishing nearby, Special events welcome

Nearby: EAA, CUSA, & RUSA Restrictions: Quiet Time: 11:00 PM

HICKORY OAKS, 3485 Vinland Rd, Oshkosh, 54901, 920-235-8076 www.hickoryoakscampground.com, Email: hickoryoaks@gmail.com, Season: 5/1 to 11/1, Owner/Manager: Robert Gallinger, Driving Directions: Exit 120 Algoma south to roundabout and left on Fernau, 1 mile to Vinland St, left 1/4 mile, 2019 Rate Range: \$26.00 - \$35.00

### **WACO Satisfaction Guarantee - Shaded and Open Sites**

Limited Accessibility for people with disabilities. Please call for specifics. Sites and Services: 77 Total Sites, 30 Water/Elec Hookups, 2 Elec Only Hookups, 3 Pull Throughs, 4 Seasonal Sites, 73 Overnight Sites, Dump station, Free showers, Offsite storage, LP gas, Laundry, WIFI/Hot Spots, Wood for sale, Public phone, Credit cards accepted

Recreation: Swimming beach, Pond, Pavilion/Rec hall, Fishing, Trails

To Rent: Sleeping cabins, Rentals w/bathroom, Rentals w/kitchenette, Non-motorized watercraft, Tubes

Nearby: EAA museum, Lifefest, State bike trail Restrictions: Quiet Time: 10:30 PM - 7 AM, No Fireworks GPS Coordinates: N44°03'43.8" W88°33'27.1"

# Come see for yourself... camp WACO today!



KALBUS COUNTRY HARBOR, INC., 5309 Lake Rd, Oshkosh, 54902

920-426-0062, Fax: 920-426-4162, www.kalbuscountryharbor.com

Email: kchinc@charter.net, Season: 5/1 to 10/31, Owner/Manager: Gerald L Kalbus, Driving Directions: From: 41 - exit #113 East to end of road (south) 1.6 miles to sign follow signs, just off Hwy 45, 2019 Rate Range: \$25.00 - \$55.00

WACO Satisfaction Guarantee - Lakeside, semi-wooded, grassy, gravel-sites Sites and Services: 83 Total Sites, 8 Full Hookups, 53 Water/Elec Hookups, 10 Elec

Only Hookups, 15 Pull Throughs, 18 Seasonal Sites, Dump station, Pay showers, Offsite storage, LP gas, Laundry, WIFI/Hot Spots, Wood for sale, Credit cards accepted

Recreation: Swimming beach, Fishing, Boat launch, Fish cleaning house

To Rent: Rentals w/bathroom

Nearby: EAA Air Museum, Country USA, Lifefest

Restrictions: Quiet Time: 11:00 PM

SLEEPY HOLLOW FARM CAMPGROUND, 1679 W. Waukau Ave, Oshkosh,

54902, **877-438-6531**, www.sleepyhollowfarm.com, Season: 5/1 to 10/15, Email: info@sleepyhollowfarm.com, Owner/Manager: Jeff Bartelsm, Driving Directions: Exit off Hwy 41 on Hwy 44, East Frontage Rd south to W. Waukau Ave, 2019 Rate Range: \$28.00- \$75.00

Sites and Services: 199 Total Sites, 48 Full Hookups, 130 Water/Elec Hookups, 26 Pull Throughs, 20 Seasonal Sites, Dump station, Pay showers, Offsite storage, Laundry,

Restaurant/bar, WIFI/Hot Spots, Wood for sale Recreation: Pond, Pavilion/rec hall, Trails To Rent: Sleeping cabins, Rentals w/bathroom

**Nearby:** EAA Museum, Outlet Malls, Lake Winnebago

Restrictions: Quiet Time: 10pm - 7am except for special events

### **PLYMOUTH**

PLYMOUTH ROCK CAMPING RESORT, N7271 Lando St, Plymouth, 53073 920-892-4252, 888-892-4252, Fax: 920-893-8452, Season: 4/15 to 10/15, www.plymouthrock-resort.com, Email: plymouthrock@equitylifestyle.com, Owner/Manager: Christina, Driving Directions: from Milwaukee I-43 N to Hwy 57 (exit 97) to Plymouth, exit 23 W to Hwy 67, N 3 miles, 2019 Rate Range: \$40 and up Wooded, Clean, Organized Activities

Sites and Services: 670 Total Sites, 27 Full Hookups, 166 Water/Elec Hookups, 1 Water Only Hookups, 42 Pull Throughs, 434 Seasonal Sites, 236 Overnight Sites, Dump station, Free showers, Groceries, Laundry, Cable/tv/hookup, Restaurant/bar, WIFI/Hot Spots, Wood for sale, Credit cards accepted

Recreation: Swimming pool, Playground, Ball diamond, Game room, Outdoor movies, Fishing, Bait, Themed weekends, Dance hall, Live entertainment- Holiday weekends

To Rent: Sleeping cabins, Rentals w/bathroom, Rentals w/kitchenette, Housekeeping rentals, Non-motorized watercraft, Golf carts

Nearby: Kettle Moraine Trail, Elkhart Lake, and Road America

Restrictions: Quiet Time: 10 pm - 8 am

### **REDGRANITE**

FLANAGAN'S PEARL LAKE CAMPSITES, W4585 S. Pearl Lake Rd.

Redgranite, 54970, 920-566-2758, www.pearllakecampsite.com, Email: pcflanagan@centurytel.net, Season: 4/15 to 10/15, Owner/Manager: Pat & Dianne Flanagan, Driving Directions: 3 miles N of Redgranite on Cty Trk EE, 2019 Rate Range: \$27.00 - \$40.00

**WACO Satisfaction Guarantee - Large Relaxing Shaded Sites** 

Sites and Services: 250 Total Sites, 80 Water/Elec Hookups, Dump station, Free showers, Groceries, Laundry, Restaurant/bar, Snack bar, WIFI/Hot Spots, Wood for sale, ATM, Credit cards accepted

Recreation: Swimming beach, Pond, Playground, Ball diamond, Pavilion/Rec hall, Game room, Planned activities

Nearby: Fishing, golf courses, fine dining - See ad page 43

### **REEDSVILLE**

CAMP 10 CAMPGROUND, 18279 Us Hwy 10, Reedsville, 54230, 920-754-4142, www.camp10campgroundlic.com, Season: 4/19 to 10/11, Email: camp10campground@gmail.com, Owner/Manager: Dan and Kristy Kalies, Driving Directions: 10 miles W of I-43 on Hwy 10 or 1.3 miles E of W on Hwy 10, 2019 Rate Range: \$38.00 - \$65.00

### **Open and Grassy**

Sites and Services: 89 Total Sites, 50 Seasonal Sites, 39 Overnight Sites, Dump station, Pay showers, LP gas, Groceries, Laundry, WIFI/Hot Spots, Wood for sale, ATM, Credit cards accepted

Recreation: Swimming beach, Pond, Playground, Pavilion/Rec hall, Game room, Themed weekends, Restricted Golf, Mini golf,

To Rent: Rentals w/bathroom

Nearby: Fishing, Casino, Ferry, Lambeau Field, and Race tracks

Restrictions: Quiet Time: 11:00pm-8:00am



# langans for all







Located 3 miles North of Redgranite on County Trunk EE. Reservations are highly suggested.

### **Our Facilities:**

- Large shaded W/E sites
- Wilderness sites
- Filtered/treated sand bottom pond
- Clean, sandy playground & bathing beach
- Convenience store
- Large modern arcade
- Snack, beer bar
- Entertainment
- Clean Flush Toilets & Showers
- Volleyball court
- 6 Horseshoe pits
- Softball diamond
- Mini golf

### **Nearby:**

- 3 champioship golf courses
- Fine dining
- 600 acres of public hunting & fishing land
- Scuba diving
- E.A.A. Convention

### email: pcflanagan@centurytel.net











### **SHAWANO**

PINE GROVE CAMPGROUND, LLC, N5999 Rd, Shawano, 54166,

715-787-4555, www.pinegrovecampgroundwis.com,

Email: pinegrovewis@frontiernet.net, Season: April 15 - Oct 31, Owner/Manager: Russ Zirbel & Zach Zirbel, Driving Directions: 13 miles West of Shawano, 1/2 mile North of Hwy 29, 2019 Rate Range: \$40.00 - \$46.00, Seasonal: \$2000 - \$2300

### WACO Satisfaction Guarantee - Shaded, Family Oriented

Sites and Services: 251 Total Sites, 18 Full Hookups, 87 Water/Elec Hookups, 146 Seasonal Sites, 105 Overnight Sites, Dump station, Pay showers, Offsite storage, LP gas, Groceries, Laundry, Restaurant/bar, WIFI/Hot Spots, Wood for sale, ATM Recreation: Swimming pool, Swimming beach, Pond, Playground, Pavilion/Rec hall, Game room, Wagon rides, Outdoor movies, Skate park, Fishing, Bait, Themed weekends, Planned activities, Blow up water slide, Bouncy house, Blow up archery, Basketball, Lake toys, Tiki hut, Splash pad

To Rent: Sleeping cabins, Rentals w/bathroom, Rentals w/kitchenette, Housekeeping rentals, Non-motorized watercraft, Golf carts

Nearby: 3 Large Casinos, Shawano Lake for great boating and fishing, Golfing Restrictions: Reservations Required, Quiet Time: 11:00 PM, 2 night minimum on weekends

GPS Coordinates: Long:44°8065 Lat:88°8695

### **STURGEON BAY**

BEACH HARBOR RESORT AND CAMPGROUND, 3662 N Duluth Avenue, Sturgeon Bay, 54230, 920-559-2628, 920-743-3191, Fax: 920-746-4049,

www.waterfrontdoorcounty.com, Email:stay@beachharborresort.com, Owner/ Manager: Jon & Patti Hanson, 2019 Rate Range: \$49.00 - \$179.00

Sites and Services: 12 Total Sites, 12 Overnight Sites, Restaurant/bar, WIFI/Hot Spots, Wood for sale, ATM

**Recreation:** Swimming beach, Boat launch, Fish cleaning house, Trails

**To Rent:** Sleeping cabins, Motorized watercraft

Nearby: Waterfront Marys Bar and Grill, Door County Boat Rental, Potowatomi State

Email: harbourvillagecampground@gmail.com, Owner/Manager: Anne, Driving Directions: on 42, right after you enter Carlsville,

HARBOUR VILLAGE RESORT, 5840 Hwy 42 North, Sturgeon Bay, 54235 920-743-0274, www.harbourvillageresort.net, Season: May - October,

2019 Rate Range: \$28.00 - \$70.00,

Rental Units: \$95.00-\$180.00

### **WACO Satisfaction Guarantee - Beautiful Door County Resort**

Sites and Services: 200 Total Sites, 70 Water/Elec Hookups, 10 Pull Throughs, 120 Seasonal Sites, 70 Overnights Sites, Dump station, Free showers, Offsite storage, LP gas, Groceries, Laundry, Public phone, Snack bar, WIFI/Hot Spots, Wood for sale, ATM, Credit cards accepted

Recreation: Swimming pool, Swimming beach, Pond, Playground, Ball diamond, Pavilion/Rec hall, Wagon rides, Jumping pillow, Space ball, Skate park, Fishing, Bait, Trails, Themed weekends, Planned activities, Waterslides, Activity pool, Swimming

To Rent: Rentals w/bathroom, Rentals w/kitchenette, Pedal carts, Golf carts, Bikes Nearby: Door County Winery, Door County Shops, Washington Island

Restrictions: Quiet Time: 11:00 PM - 8:00 AM

TRANQUIL TIMBERS CAMPING RESORT, 3668 Grondin Rd, Sturgeon Bay, 54235, **920-743-7115, 877-362-6236, 920-746-0804,** Season: 5/1 to 10/31,

www.tranquiltimbers.com, Email: tranquiltimbers@equitylifestyle.com, Owner/ Manager: Jackie Ginter, Driving Directions: from Green Bay 35 miles North on Hwy 57, 3 miles past 42/57 Jct, turn left on County Rd PD, go 2 miles, turn right on C to Grondin Road, turn left 3/4 mile

### WACO Satisfaction Guarantee - Mostly wooded, many activities

Limited Accessibility for people with disabilities. Please call for specifics.

Sites and Services: 276 Total Sites, 12 Full Hookups, 265 Water/Elec Hookups, 4 Pull Throughs, 195 Seasonal Sites, 70 Overnight Sites, Dump station, Free showers, Offsite storage, Laundry, WIFI/Hot Spots, Wood for sale, Public phone, Credit cards accepted

Recreation: Swimming pool, Playground, Pavilion/Rec hall, Game room, Wagon rides, Outdoor movies, Trails, Themed weekends, Planned activities, Wading pool To Rent: Sleeping cabins, Rentals w/bathroom, Rentals w/kitchenette, Pedal carts Nearby: Great fishing, Potawatomi State Park, Door County

Restrictions: Quiet Time: 11 PM to 8 AM, No pets in buildings/Rental Units GPS Coordinates: 44°847898 N - 87°404561 W

### YOGI BEAR'S JELLYSTONE PARK CAMP-RESORT DOOR COUNTY

3677 May Rd, Sturgeon Bay, 54235, 920-743-9001, Season: 5/17 to 9/2, www.doorcountyjellystone.com, Email: camp@doorcountyjellystone.com, Owner/Manager: Jim & Jill Kavicky, Driving Directions: from North Hwy 57-42, left on MM, left Cty C, right on Cty SB to May Rd - Follow Signs, 2019 Rate Range: \$43.00 - \$180.00

### WACO Satisfaction Guarantee - First Jellystone Park, 50th Year.

Limited Accessibility for people with disabilities. Please call for specifics.

Sites and Services: 275 Total Sites, 18 Full Hookups, 252 Water/Elec Hookups, 9 Pull Throughs, 100 Seasonal Sites, 175 Overnight Sites, Dump station, Free showers, Offsite storage, LP gas, Groceries, Laundry, Snack bar, WIFI/Hot Spots, Worship service, Wood for sale, ATM, Credit cards accepted

Recreation: Swimming pool, Playground, Ball diamond, Pavilion/Rec hall, Game room, Outdoor movies, Themed weekends, Planned activities, Pool Table, Ping Pong, DJ Saturday Nights

To Rent: Rentals w/bathroom, Rentals w/kitchenette, Pedal carts

Nearby: Sand beaches, boating & fishing, fish boils Restrictions: Quiet Time: 10:30 PM-7:00 AM, Pets on Leash

GPS Coordinates: Lat:44.8480 Long:87.5000

### **TILLEDA**

Riverside, semi-wooded.

TILLEDA FALLS CAMPGROUND, W13165 County RD D, Tilleda, 54978, 715-787-4143, www.tilledafalls.com, Email: camp@tilledafalls.com, Season:5/1 to 10/31, Owner/Manager: Bud Styer, Driving Directions: 15 miles W of Shawano on Hwy 29, then 1 mile North on Cty Rd D, 2019 Rate Range: \$25.00 - \$42.00

Limited Accessibility for people with disabilities. Please call for specifics.

Sites and Services: 45 Total Sites, 39 Water/Elec Hookups, 24 Seasonal Sites, 23 Overnight Sites, Dump station, Pay showers, Groceries, Restaurant/bar, Snack bar, WIFI/Hot Spots, Wood for sale, Public phone, Credit cards accepted

Recreation: Swimming beach, Pond, Playground, Game room, Fishing, Bait, Themed weekends, Planned activities, Crawfish Races

To Rent: Sleeping cabins, Non-motorized watercraft, Pedal carts, Fishing Poles, Rental House

Nearby: Whitewater rafting, State bike trail, Casino

Restrictions: Quiet Time: 11 PM-8 AM

### TWO RIVERS

VILLAGE INN ON THE LAKE HOTEL & RV PARK, 3310 Memorial Drive. Two Rivers, 54241, 920-794-8818, Fax: 920-794-1797, www.villageinnwi.com, Email: info@villageinnwi.com, Season: 4/1 to 11/1, Owner/Manager: Tonya Prosser, Driving Directions: 35 miles South of Green Bay - 90 miles North of Milwaukee, 2019 Rate Range: \$35.00 - \$50.00

### **WACO Satisfaction Guarantee - Overlooking Lake Michigan**

Sites and Services: 28 Total Sites, 28 Full Hookups, 28 Water/Elec Hookups, 12 Pull Throughs, Free showers, Laundry, Restaurant/bar, Snack bar, WIFI/Hot Spots, Wood for sale, ATM, Credit cards accepted

Recreation: Indoor pool, Swimming pool, Playground, Game room, Trails, Mini Golf To Rent: Rentals w/bathroom, Rentals w/kitchenette, Housekeeping rentals

Nearby: Lambeau Field, Mariner's Trail

Restrictions: Reservations Required, Quiet Time: 10:00 PM, No Tents

### **WASHINGTON ISLAND**

### WASHINGTON ISLAND CAMPGROUND, 745 Eastside Rd, Washington

Island, 54246, 920-847-2622, www.washingtonislandcampground.com, Season: May to Oct, Email: info@washingtonislandcampground.com, Owner/Manager: Mike Stults, Driving Directions: 5 miles from ferry dock, once off the ferry take Lobdells Pt Rd, 2019 Rate Range: \$26.00 - \$40.00

### **WACO Satisfaction Guarantee - All sites in woods**

Sites and Services: 94 Total Sites, 40 Water/Elec Hookups, 1 Pull Throughs, 7 Seasonal Sites, Dump station, Free, showers, Laundry, WIFI/Hot Spots, Wood for sale, ATM, Credit cards accepted

Recreation: Swimming beach, Pond, Playground, Fish cleaning house, Mini-Golf, Swimming Pond w/Sand Beach & Inflatable Toys

To Rent: Sleeping cabins, Rentals w/bathroom, Rentals w/kitchenette

Nearby: Beaches, Restaurants, Island location Restrictions: Quiet Time: 10:30 PM - 8:00 AM

### WAUPACA

**DEERHAVEN,** N3185 Butts Dr., Waupaca, 54981, 715-256-1412

www.deerhavencampground.com, Email: dhaven@charter.net, Season: 4/1 to 10/31, Owner/Manager: Joel & Virginia Minton, Driving Directions: 1 mile West on 54 from Hwy 10 interchange, turn right on Butts Dr, 1/4 mile to park. 2019 Rate Range: \$25.00 - \$40.00

### WACO Satisfaction Guarantee - Small quiet

Sites and Services: 54 Total Sites, 52 Full Hookups, 2 Elec Only Hookups, 47 Seasonal Sites, 7 Overnight Sites, Free showers, Laundry, Cable/tv/hookup, WIFI/Hot Spots, Wood for sale, Credit cards accepted

Nearby: Boat landing, Shopping, Golfing

Restrictions: Reservations Required, Quiet Time: 11:00pm

### WAUPACA S'MORE FUN CAMPGROUND, E2411 Holmes Rd. Waupaca, 54981 715-258-8010, www.waupacasmorefuncampground.com, Season: 5/1 to 10/7, Email: waupacacamp@gmail.com, Owner/Manager: Craig & Tammy Meyer, Driving Directions: from Hwy 10 go S on Hwy 22, 1/4 mile to Western Ave, then right on Western 1/4 mile to Holmes Rd, 2019 Rate Range: \$30.00 - \$37.00

### WACO Satisfaction Guarantee - Rolling hills, partly wooded.

Limited Accessibility for people with disabilities. Please call for specifics.

Sites and Services: 115 Total Sites, 12 Full Hookups, 63 Water/Elec Hookups, 3 Pull Throughs, 40 Seasonal Sites, 75 Overnight Sites, Dump station, Free showers, LP gas, Groceries, Laundry, Wood for sale, Credit cards accepted

Recreation: Swimming pool, Playground, Game room, Fishing, Bait

To Rent: Sleeping cabins, Yurt

Nearby: Chain-O-Lakes, Canoeing, Tubing Restrictions: Quiet Time: 11:00 PM - 7:00 AM

GPS Coordinates: lat44.343 long 89.104 - See ad page 44

### WAUTOMA

LAKE OF THE WOODS, N9070 14th. Ave., Wautoma, 54982

920-787-3601, 888-919-9109, Fax: 920-787-4743, www.lakeofthewoodswi.com Email: lakeofthewoods@diparks.com, Season: Year Round, Owner/Manager: Susan Scimeca, Driving Directions: from Wautoma take Hwy 22 South 8 miles, 1 mile West on Cty JJ, 1 mile South on 14th Ave, 2019 Rate Range: \$49.00 and up

### WACO Satisfaction Guarantee - Wooded year round facility

Limited Accessibility for people with disabilities. Please call for specifics.

Sites and Services: 300 Total Sites, 6 Full Hookups, 294 Water/Elec Hookups, 11 Pull Throughs, 210 Seasonal Sites, 75 Overnight Sites, Dump station, Free showers, LP gas, Groceries, Laundry, Restaurant/bar, Snack bar, WIFI/Hot Spots, Wood for sale, Public phone, ATM, Credit cards accepted

Recreation: Swimming pool, Swimming beach, Pond, Playground, Ball diamond, Pavilion/Rec hall, Game room, Outdoor movies, Fishing, Bait, Trails, ATV trails, Themed weekends, Planned activities, Live entertainment, Outdoor movie theater, Tennis, Shuffleboard, Basketball, Horseshoes, Volleyball

To Rent: Sleeping cabins, Rentals w/bathroom, Rentals w/kitchenette, Housekeeping rentals, Golf carts, Canoes, Paddleboats

Nearby: Golf courses, Horseback riding, Bowling

Restrictions: Quiet Time: 11:00 pm-8:00am - See ad page 42

### WILD ROSE

EVERGREEN CAMPSITES, W5449 Archer Lane, Wild Rose, 54984 920-622-3498, 866-450-CAMP(2267), Fax: 920-622-3598, Season: Year Round, www.evergreencampsites.com, Email: evergreencampsites@gmail.com, Owner/ Manager: Jim & Dawn Button, Driving Directions: from Wild Rose 5 miles East on "A", South on 24th to Archer Lane, 2019 Rate Range: \$49.00 and up

WACO Satisfaction Guarantee - Family oriented camping resort Limited Accessibility for people with disabilities. Please call for specifics.

Sites and Services: 431 Total Sites, 332 Full Hookups, 431 Water/Elec Hookups, 431 Elec Only Hookups, 431 Water Only Hookups, 30 Pull Throughs, 292 Seasonal Sites, 140 Overnight Sites, Dump station, Pay showers, Offsite storage, LP gas, Groceries, Laundry, Restaurant/bar, Snack bar, WIFI/Hot Spots, Wood for sale, ATM, Credit cards accepted

Recreation: Swimming pool, Swimming beach, Pond, Playground, Pavilion/Rec hall, Game room, Wagon rides, Jumping pillow, Fishing, Bait, Boat launch, Trails, Snowmobile trails, Themed weekends, Planned activities, 2 Heated pools, Splash Park, Waterslide, Train rides, Train depot

To Rent: Sleeping cabins, Rentals w/bathroom, Rentals w/kitchenette, Rentals ADA compliant, Housekeeping rentals, Motorized watercraft, Non-motorized watercraft, Pedal carts, Golf carts, Waterfront cottages, RV pop-up, bikes

Nearby: Chain O'Lakes, Golfing, Horseback riding

Restrictions: Quiet Time: 10:00PM - 8:00AM, Fee for golf carts brought in GPS Coordinates: Lat: N44°10.3722 Long: WO89°10.2313 - See ad page 3

### OAKWOOD BAR-RESTAURANT & CAMPGROUND, N5428 24th Avenue,

Wild Rose, 54984, 920-622-4361, 920-267-3066, Season: Year Round,

www.oakwoodcampsites.com, Email: info@oakwoodcampsites.com, Owner/ Manager: Richard Paulsen Carol Neuser - Managing Members, Driving Directions: 40 miles W of the Fox River Valley, 5 miles E of Wild Rose,

2019 Rate Range: \$25.00 - \$50.00

### Seasonal sites, Camping sites

Sites and Services: 103 Total Sites, Dump station, Pay showers, Laundry, Restaurant/ bar, Snack bar, WIFI/Hot Spots, Wood for sale, ATM, Credit cards accepted

Recreation: Swimming pool, Pond, Playground, Pavilion/Rec hall, Game room, Trails, Snowmobile trails, Planned activities, Band thru the year, Fireworks, Auction twice a year, Hay ride through out summer

To Rent: Cabins on Little Silver Lake

Nearby: Churches, Snowmobile Trails & Fishing

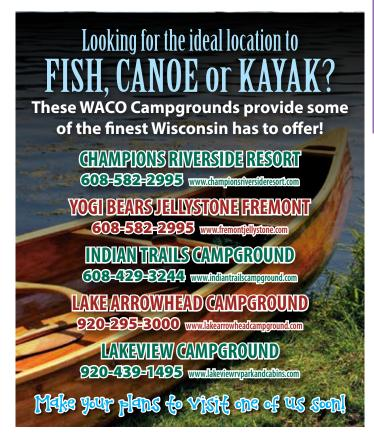
Restrictions: Quiet Time: 10:00 PM

ROSE'S ENCHANTED FOREST, LLC, W5695 S County Road A, Wild Rose, 54984, 920-622-3500, Email: rosesefc@hotmail.com, Owner/Manager: Richard & Kim Rose, Located on Wilson Lake.

Sites and Services: 67 Total Sites, 67 Water/Elec Hookups, 67 Seasonal Sites, Dump station, LP gas

Recreation: Swimming beach, Pavilion/Rec hall

**Nearby:** Wilson Lake permits motorized watercraft and fishing.









# Get out and camp in Wisconsin!

Annual Sites, Daily Sites, and Rental Cabins Available













Start your adventure NOW! (844) 819-4823

RVontheGo.com



Give us a call to schedule your visit 1-800-465-4495.



305 Manitowoc Street, P.O. Box 400, Reedsville, WI 54230 (800) 465-4495 • (920) 754-4175 • (920) 754-4630 fax

www.jimsgolfcars.com



HIDDEN VALLEYS	Listing Page	Total Sites	See Ad Page
Alana Springs Campground, LLC, Richland Center	49	35	
Boulder Creek Campground, Bagley	48	180	50
Champions Riverside Resort, Galesville	49	176	52-53
Crazy Horse Campground, Brodhead	48	197	
Fireside Campground, Lone Rock	49	80	
Jellystone Park Warrens, Warrens	54	572	56
Leon Valley Campground, Sparta	49	125	
Neshonoc Camping Resort, West Salem	54	285	46
Pettibone RV Park & Campground, La Crosse	49	163	
Pheasant Ridge Resort, Melrose	49	25	
Sleepy Hollow Campground, Fountain City	48	36	
Tunnel Trail Campground, Wilton	54	80	
Whitetail Bluff Camp & Resort, LLC, Cassville	48	120	
Wisconsin Riverside Resort, Spring Green	49	190	49

### **BAGLEY**

BOULDER CREEK CAMPGROUND, 11354 Cty X, Bagley, 53801

608-996-2201, www.bouldercreekcampground.com, Season: May to Oct,

Email: camp@bouldercreekcampground.com, Owner/Manger: Tom & Joy Levake, Manager: Samatha Esler, Driving Directions: 15 miles S of Prairie du Chien and 1 mile N of Bagley on Cty Rd X, 2019 Rate Range: \$20.00 - \$53.00

### **WACO Satisfaction Guaranteed - Shaded sites - Many Activities**

Sites and Services: 180 Total Sites, 70 Full Hookups, 100 Water/Elec Hookups, 7 Pull Throughs, 79 Seasonal Sites, 101 Overnight Sites, Dump station, Free showers, LP gas, Groceries, Laundry, Public phone, Restaurant/bar, WIFI/Hot Spots, Wood for sale, ATM, Credit cards accepted

Recreation: Swimming pond, Playgrounds, Public phone, Pavilion/Rec hall, Game room, Wagon rides, Jumping pillow, Outdoor movies, Space ball, Trails, ATV trails, Themed

weekends, Planned activities, Activities Memorial Weekend to Labor Day Weekend To Rent: Sleeping cabins, Rentals w/bathrooms, Rentals w/kitchenette, Pedal carts, Golf carts

Nearby: Villa Louis, Cabela's, Casino Queen

Restrictions: Quiet Time: 10:30 pm - 8:00 am - See ad page 50

### **BRODHEAD**

CRAZY HORSE CAMPGROUND, N3201 Crazy Horse Lane, Brodhead, 53520 608-897-2207, 608-897-8245, www.crazyhorsewi.com,

Email: info@crazyhorsewi.com, Season: 5/1 to 10/31, Owner/Manager: Jim & Roxanne Hanly, Driving Directions: from Hwy 11 to Cty Road F to Crazy Horse Lane

WACO Satisfaction Guarantee - Clean Riverside Family Camping

Limited Accessibility for people with disabilities. Please call for specifics.

Sites and Services: 197 Total Sites, 10 Full Hookups, 16 Pull Throughs, 81 Seasonal Sites, 116 Overnight Sites, Dump station, Free showers, LP gas, Groceries, Laundry, Snack bar, WIFI/Hot Spots, Wood for sale, Credit cards accepted

Recreation: Swimming pool, Playground, Pavilion/Rec hall, Jumping pillow, Skate park, Fishing, Trails, Themed weekends, Planned activities, Tubing, Canoeing, Kayaking, Mini-golf, Farm Zoo, Free Wi-Fi at every site

To Rent: Sleeping cabins, Rentals w/bathroom, Rentals w/kitchenette,

Housekeeping rentals, Non-motorized watercraft, Tubes

Nearby: Museum, Cheese factory, Bike trail Restrictions: Quiet Time: 11PM-7AM

### **CASSVILLE**

### WHITETAIL BLUFF CAMP & RESORT, LLC, 8973 Irish Ridge Rd,

Cassville, 53806, 608-725-5577, www.whitetailbluffcamp.com,

Email: camping@whitetailbluffcamp.com, Season: April to October, Owner/Manager: Michelle Herrig, Driving Directions: From Hwy 133, take County Rd N to Irish Ridge Road. 2019 Rate Range: \$24.00 - \$45.00

### **WACO Satisfaction Guarantee - Family Friendly Campground**

Sites and Services: 120 Total Sites, 30 Full Hookups, 9 Water/Elec Hookups, 6 Elec Only Hookups, 10 Pull Throughs, 74 Seasonal Sites, 46 Overnight Sites, Dump station, Free showers, Offsite storage, LP gas, Laundry, Restaurant/bar Snack bar, WIFI/Hot Spots, Wood for sale, ATM, Credit cards accepted

Recreation: Swimming pool, Swimming beach, Pond, Playground, Pavilion/Rec hall, Game room, Wagon rides, Jumping pillow, Trails, Themed weekends, Planned activities, Basketball court, Gaga ball, Inflatables

To Rent: Sleeping cabins, Rentals w/bathroom, Pedal carts, Golf carts, Tubing, Shuttle

Nearby: Boat landings, Cassville Ferry, Grant River tubing, State Park

Restrictions: Quiet Time: 11:00 pm - 8:00 am GPS Coordinates: 42.694433,-90.868479

### **FOUNTAIN CITY**

SLEEPY HOLLOW CAMPGROUND, W922 Lower Eagle Valley Rd,

Fountain City, 54629, 608-687-8351, www.campsleepy.com,

Email: campsleepy@hotmail.com, Season: April 15 - Oct15, Owner/Manager: Rod & Karen Bagniewski, Driving Directions: Hwy 35 N of Fountain City to Waumandee Creek Rd to Lower Valley Rd., 2019 Rate Range: \$30.00 to \$32.00

WACO Satisfaction Guarantee - Quiet, peaceful-relaxing. Extra-large pull thru sites with 50/30/20 amp service sewer and water Hiking

Sites and Services: 36 Total Sites, 15 Full Hookups, 5 Water/Elec Hookups, 13 Pull Throughs, 10 Seasonal Sites, 10 Overnight Sites, Dump station, Free showers, Groceries, Laundry, Wood for sale, Credit cards accepted

Recreation: Playground, Pavilion/rec hall, Fishing, Trails, Horse shoe pits, Water attraction, Clean, Quiet

To Rent: Sleeping cabins, Tubes

Nearby: Mississippi River, Elmer's Museum, Mississippi Thunder Raceway

Restrictions: Reservations Required, Quiet Time: yes



### **GALESVILLE**

CHAMPIONS RIVERSIDE RESORT, W16751 Pow Wow Lane, Galesville, 54630 608-582-2995, www.championsriversideresort.com, Season: April - October, Email: becky@championsriverside.com, Owner/Manager: Rick & Lori Severson, Driving Directions: From I-90 W, take exit 4, turn right onto US-53N - 18 miles to Pow Wow Lane on your right, just after bridge crossing the Black River, 2019 Rate Range: \$39.00 - \$180.00

WACO Satisfaction Guarantee - Activities, Events, and Fundraisers

Limited Accessibility for people with disabilities. Please call for specifics.

Sites and Services: 176 Total Sites, 100 Water/Elec Hookups, 9 Pull Throughs, 85 Seasonal Sites, 45 Overnight Sites, Dump station, Free showers, LP gas, Groceries, Laundry, Restaurant/bar, Snack bar, WIFI/Hot Spots, Wood for sale, ATM, Credit cards accepted

**Recreation:** Swimming pool, Swimming beach, Playground, Game room, Wagon rides, Jumping pillow, Outdoor movies, Fishing, Themed weekends, Planned activities, Zip line, Inflatables, Laser tag, Celebrity appearances, Craft corral, Human billiards, Mini golf

To Rent: Sleeping cabins, Rentals w/bathroom, Rentals w/kitchenette, Non-motorized watercraft, Pedal carts, Golf carts, Canoes, Deluxe Cabins

Nearby: Craft Barn, Ettrick Golf Course, Black River Restrictions: Quiet Time: 11:00 PM - 7:00 AM

GPS Coordinates: 44° 0350.02 N, 91° 1706.36 W - See ad pages 52 & 53

### LA CROSSE

PETTIBONE RV PARK & CAMPGROUND, 333 Park Plaza Drive, La Crosse, 54601, 608-782-5858, 800-738-8426, Fax: 608-782-5884,

www.pettiboneresort.com, Email: pettiboneresort@yahoo.com, Season: April to October, Owner/Manager: Mark Pretasky- Rory, Driving Directions: from I-90 take exit 276 (14-61 S), take left toward LaCrescent, at next stoplight, turn left 2 miles on right, 2019 Rate Range: \$24.00 - \$45.00

WACO Satisfaction Guarantee - Mississippi Riverside Camping

Sites and Services: 163 Total Sites, 14 Pull Throughs, 90 Seasonal Sites, Dump station, Free showers, Offsite storage, LP gas, Groceries, Laundry, Snack bar, WIFI/ Hot Spots, Wood for sale, ATM, Credit cards accepted

Recreation: Playground, Pavilion/Rec hall, Fishing, Bait, Bean bag tournaments, Bands

Nearby: Beach, Downtown, Boat launch

### **LONE ROCK**

FIRESIDE CAMPGROUND, 33533 JayLn, LoneRock, 53556

608-583-5111, www.firesidecampground.com, Season: 4/5 - 12/1

Email: firesidecampground@bugnet.net, Owner/Manager: Rick & Lynn Collins, Driving Directions: On Hwy 14, 1.6 miles east of Gotham or 3.5 miles west of Rt 130 N and Hwy 14 On Hwy 14, 2019 Rate Range: \$25.00 - \$120.00

Beautiful, lightly wooded, large sites

Sites and Services: 80 Total Sites, 20 Full Hookups, 54 Water/Elec Hookups, 40 Pull Throughs, 30 Seasonal, Sites 43 Overnight Sites, Dump station, Free showers, Laundry, WIFI/Hot Spots, Wood for sale, Credit cards accepted

Recreation: Playground, Pavilion/Rec hall, Trails, Mini golf, Horseshoes, Gaga ball, Carpet ball, Basketball, Fright Fest, WIFI

To Rent: Sleeping cabins, Rentals w/bathroom, Rentals w/kitchenette, Pet friendly cabin, Big Rigs welcome, Motorcycle friendly

Nearby: House on the Rock, Taliesen, American Players Theater

Restrictions: Quiet Time: 10:30 PM - 8:00 AM, No Smoking/Pets in Cabins

GPS Coordinates: Lat 43.2134 Long 90.2717

### MELROSE

PHEASANT RIDGE RESORT, N4299 LienRd, Melrose, 54642

715-662-4040, Fax: 715-662-5801, www.pheasantridgeresort.com,

Email: info@pheasantlodge.com, Season: Year Round, Owner/Manager: Robert Knourek, Driving Directions: 2019 Rate Range:\$1500-\$3600

WACO Satisfaction Guarantee - Largest Sites in Wisconsin

Sites and Services: 25 Total Sites, 25 Full Hookups, 25 Water/Elec Hookups, 6 Pull Throughs, 25 Seasonal Sites, Free showers, Laundry, WIFI/Hot Spots, Wood for sale, Credit cards accepted

Recreation: Pond, Fishing, Trails, Themed weekends, Planned activities To Rent: Sleeping cabins, Rentals w/bathroom, Rentals w/kitchenette, Housekeeping rentals, Non-motorized watercraft, Golf carts

Nearby: ATV Trails, Casino, Golf

Restrictions: Reservations Required, Pets must be authorized prior to arrival





### RICHLAND CENTER

2019 Rate Range \$18.00 - \$70.00

ALANA SPRINGS CAMPGROUND, LLC, 22628 Covered Bridge Drive, Richland Center, 53581, 608-647-2600, www.alanaspringscampground.com, Email: mail@alanaspringscampground.com, Season: April – Nov, Owner/Manager: Colleen Schroeder, Driving Directions: from Richland Center N on Hwy 80, left on County Rd A 1.3 miles, left on Covered Bridge .2 miles on right,

WACO Satisfaction Guarantee - Level, Spacious, Grassy, Shaded

Limited Accessibility for people with disabilities. Please call for specifics.

Sites and Services: 35 Total Sites, 35 Water/Elec Hookups, 19 Seasonal Sites, 16

Overnight Sites, Dump station, Free showers, Wood for sale Recreation: Playground, Pavilion/rec hall, Horse shoes

Nearby: Golf, Kayaking/Canoeing on the Pine River, Outdoor drive-in movie theater Restrictions: Quiet Time: 11:00 PM to 7:00AM, Pets on leash cannot be left at site

### **SPARTA**

LEON VALLEY CAMPGROUND, 9050 Jancing Ave, Sparta, 54656 608-269-6400, www.leonvalleycampground.com, Season: April 25-Oct 25, Email: leonvalley@centurytel.net, Owner/Manager: JoAnn Waege, Ben Waege & Carri Ard, Driving Directions: from I-90 exit 25 S on Hwy 27 3 1/2 miles to Leon, (in Leon) left on Jancing Ave E 1 mile, 2019 Rate Range: \$20.00 - \$40.00

**WACO Satisfaction Guarantee - 80 Acres Wooded Sites** 

Sites and Services: 125 Total Sites, 120 Water/Elec Hookups, 5 Elec Only Hookups, 10 Pull Throughs, 55 Seasonal Sites, 70 Overnight Sites, Dump station, Free showers, Offsite storage, Groceries, Snack bar, WIFI/Hot Spots, Wood for sale, Credit cards

Recreation: Swimming pool, Pond, Playground, Pavilion/Rec hall, Game room, Outdoor movies, Trails, Planned activities

To Rent: Sleeping cabins

Nearby: Elroy Sparta Trail, La Crosse River Trail, Canoeing

Restrictions: Quiet Time: 10:30 PM - 8:00 AM

### **SPRING GREEN**

WISCONSIN RIVERSIDE RESORT, S13220 Shifflet Road, Spring Green, 53588 608-588-2826, Fax: 608-588-3476, www.wiriverside.com, Season: 4/1 to 11/1, Email: info@wiriverside.com, Owner/Manager: Terry & Suzanne Shifflet, Driving Directions: from Hwy 14, 23 & 60-south at stop lights on Cty G, right on Madison St left on Shifflet Rd, 2019 Rate Range: \$32.00-\$75.00

**WACO Satisfaction Guarantee - Located on Wisconsin River** 

Sites and Services: 190 Total Sites, 162 Full Hookups, 14 Elec Only Hookups, 9 Pull Throughs, 67 Seasonal Sites, 117 Overnight Sites, Dump station, Pay showers, LP gas, Groceries, Laundry, Restaurant/bar, WIFI/Hot Spots, Wood for sale, ATM, Credit cards accepted

Recreation: Swimming pool, Swimming beach, Pond, Playground, Pavilion/Rec hall Game room, Fishing, Bait, Snowmobile trails, Walking trails, 2-Shuffleboards, Volleyball, Miniature golf, Swim pond w/ Inflatable Sports Park.

To Rent: Rentals w/bathroom, Rentals w/kitchenette, Rentals ADA compliant, Nonmotorized watercraft, Tubes, Canoes, Kayaks, 5 -Riverside Full-Hookup Nearby: House on the Rock, Taliesin, Wisconsin Dells, American Players Theatre

Restrictions: Quiet Time: 11:00 PM - 8 AM GPS Coordinates: 43.1, -90.07 - See ad this page



with purchase of 2 nights stay Sun - Thurs.

CODE# WC-1

facebook

THEY CAME, THEY SAW, THEY CAMPED!

# WARRIORS of the Will

EPIC CAMPING TRIPS ARE YOURS WITH PROGRESSIVE. BUNDLE YOUR RV AND AUTO POLICIES TOGETHER FOR LEGENDARY SAVINGS


**PROGRESSIVE** 

PROGRESSIVE CASUALTY INS. CO. & AFFILIATES



Like our facebook page for specials and contests.

# Where you camp with the Champs!



**DS - HORSE RACES - COTTON CANDY - SAFARI GIANT - SWIM** 

Make your reservation on www.championsriversideres

Email: becky@championsriverside.com

www.championsriversideresort.com

NCE HOUSE • BASKETBALL INFLATABLE • WAGON RIDES • GITTER TATTOOS • PEDAL BIKES

### SALES (NEW & USED CARS) · SERVICE & PARTS FOR ALL MAKES & MODELS · RENTALS

Serving Iowa, Illinois, Nebraska & Wisconsin





# The NEW **YAMAHA Utility Vehicles have arrived!**



- · Power, Quiet Performance, Versatility & Comfort
- New 402 cc/14.25 HP Yamaha Built Engine
- Best Fuel Economy (45 MPG)
- · Larger Utility Bed & Effortless Dump Bed Lock
- Redesigned Dash With More Storage (USB Standard)
- Under Hood Storage Compartment
- Available In UMAX One, Two, Fairway Lounge & Range Picker Models





TRADE-INS OF ALL BRANDS WELCOME • CALL US FOR FULL SERVICE ON ALL BRANDS -WE DELIVER -

### **WISCONSIN:**

13900 Leetsbir Road Sturtevant, WI 53177

(262) 886-2816

## For more information visit:

www.harrisgolfcars.com

### IOWA:

155 N. Crescent Ridge Dubuque, IA 52003

(563) 582-7390

### **ILLINOIS:**

549 Heartland Drive, Suite A Sugar Grove, IL 60554

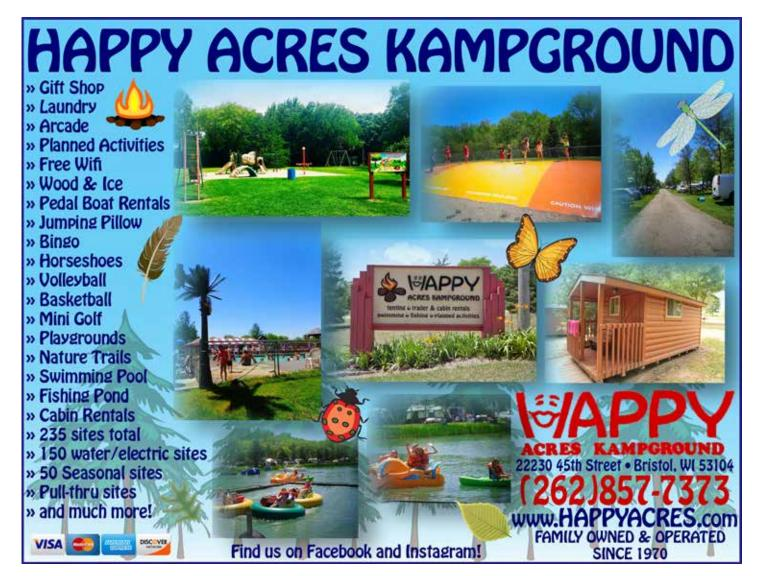
(630) 466-5239

### **NEBRASKA:**

1020 S. Highway 30 Blair, NE 68008

(402) 426-8110

Hours: Open Monday-Friday 8-5 | Saturday By Appointment or 9-1 from March-June



### **WARRENS**

JELLYSTONE PARK WARRENS, 1500 Jellystone Park Drive, Warrens, 54666 608-378-2000, 888-386-964, Fax: 608-378-2006, www.jellystonewarrens.com, Email: info@jellystonewarrens.com, Season: Closed Oct 15 to April 15, Owner/Manager: Anita & Steve Witt & Greg Urmanski, Driving Directions: From I-94 Exit 135 **WACO Satisfaction Guarantee - Awesome Park** 

Limited Accessibility for people with disabilities. Please call for specifics. Sites and Services: 572 Total Sites, 40 Seasonal Sites, Dump station, Free showers,

LP gas, Groceries, Laundry, Cable/tv/hookup, Restaurant/bar, Snack bar, WIFI/Hot Spots, Wood for sale, ATM, Credit cards accepted

Recreation: Swimming pool, Swimming beach, Pond, Playground, Ball diamond, Pavilion/Rec hall, Game room, Wagon rides, Outdoor movies, Trails, Themed weekends, Planned activities, Hot tubs, Waterpark with pools, Slides, Human foosball, Shuffle board, Gaga ball, Giant tetherball, Human footpool

To Rent: Sleeping cabins, Rentals w/bathroom, Rentals w/kitchenette, Rentals ADA compliant, Housekeeping rentals, Golf carts, Surrey's, Cabanas, Kerrys Creamery-homemade ice cream

Nearby: Community Theater, Movie Theater, Cranberry museum

Restrictions: Quiet Time: 11:00 PM - See ad page 56

Like us on Facebook and get a chance to win \$50 in WALO certificates good at any WALO Campground. Winners picked monthly!

### **WEST SALEM**

NESHONOC CAMPING RESORT, N5334 Neshonoc Road, West Salem, 54669 608-786-1792, 888-783-0035, Fax: 608-786-4008, www.RVontheGO.com, Season: 4/15 to 10/15, Owner/Manager: Zeb Allert, Driving Directions: Exit 12 (I-90) at West Salem, Follow Cty C North thru village, then E on Hwy 16 1 1/2 Miles, 2019 Rate Range: \$48.00 - \$75.00

### WACO Satisfaction Guarantee - Scenic, clean, excellent ratings

Limited Accessibility for people with disabilities. Please call for specifics. Sites and Services: 285 Total Sites, 44 Full Hookups, 25 Water/Elec Hookups, 28 Pull Throughs, 188 Seasonal Sites, 147 Overnight Sites, Dump station, Free showers, Offsite storage, LP, gas, Groceries, Laundry, Snack bar, WIFI/Hot Spots, Wood for sale,

Credit cards accepted Recreation: Swimming pool, Swimming beach, Playground, Wagon rides, Outdoor movies, Fishing, Boat launch, Themed weekends, Planned activities, Outdoor

theater, Sugar Shack, Ice Cream parlor To Rent: Rentals w/bathroom, Rentals w/kitchenette, Motorized watercraft, Golf carts, Kayaks, Canoes

**Nearby:** State Bike Trail, LaCrosse Speedway, LaCrosse Octoberfest Restrictions: Reservations Required, Quiet Time: 10 PM to 8 AM, One unit per site GPS Coordinates: Lat: 43.902 Long: 91.093

### WILTON

TUNNEL TRAIL CAMPGROUND, 26983 State Hwy 71, Wilton, 54670 608-435-6829, www.tunneltrail.com, Email: scott@tunneltrail.com, Season: 5/1 to 10/14, Owner/Manager: Scott & Julie Grenon, Driving Directions: 10

miles off I-90, exit 41, Hwy 131 S, at Tomah, 1 mile E of intersection 71-131, 2019 Rate Range: \$35.00 - \$40.00

Sites and Services: 80 Total Sites, 11 Pull Throughs, 75 Overnight Sites, Dump station, Groceries, Laundry, Public phone, Wood for sale, Credit cards accepted Recreation: Swimming beach, Playground, Pavillion/Rec hall, Game room, Trails, Swimming pools

To Rent: Sleeping cabins, Bikes

Nearby: Horseback riding, Canoeing, Bike trail

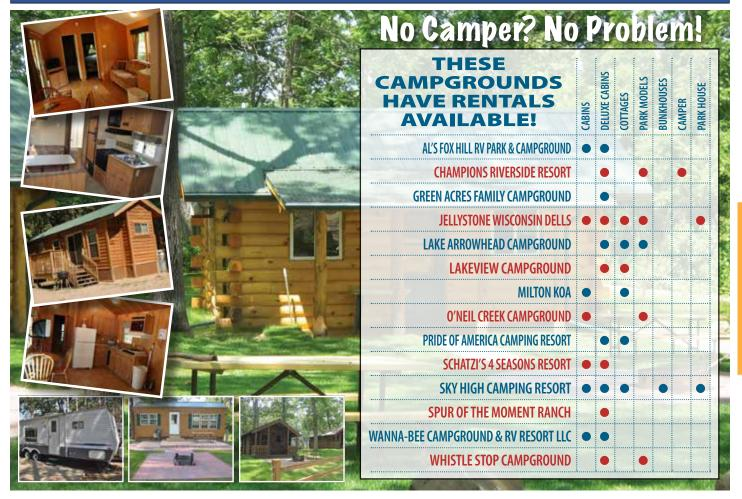
Restrictions: Quiet Time: 10:30pm-7:30am, Weekend Reservations Recommended



With Lakeland's mile long lake front access to Lake Koshnonong, theme weekend activities, sparkling swimming pool and more, Lakeland RV Campground is sure to be a unique way to "fun" with family and friends this summer!

## **Book your Tent, RV Site, or Cabin TODAY!** (844) 248-2173 • RVontheGo.com

Lakeland RV Campground, 2803 E. State Road 59 • Milton, WI 53563







SOUTHEASTERN WISCONSIN	Listing Page	Total Sites	See Ad Page
Badgerland Campground, Stoughton	59	90	
Blackhawk Camping Resort, Milton	59	494	46
Buddy's River Resort, Sauk City	59	140	
Circle K Campground, Palmyra	59	99	
Coachman's Terrace, Lake Geneva	57	20	
Happy Acres Kampground, Bristol	57	235	54
Jellystone Park of Fort Atkinson, Fort Atkinson	57	300	58
Lake Lenwood Beach and Campground, West Bend	62	130	62
Lakeland RV Campground, Milton	59	702	46
Madison WI KOA, DeForest	57	104	
Milton KOA/Hidden Valley Resort, Milton	59	264	60-61
River Bend RV Resort, Watertown	62	614	62
Scenic Ridge Campground, Whitewater	62	194	
Snug Harbor Campground on Turtle Lake, Delavan	57	64	59
Whistle Stop Campground, Marshall	59	60	63
Yogi Bear's Jellystone Caledonia, Caledonia	57	222	

◆ AD PAGE KEY: IF=Inside Front Cover IB=Inside Back Cover B=Back Cover

### BRISTOL

HAPPY ACRES KAMPGROUND, 22230 45th Street, Bristol, 53104

262-857-7373, www.happyacres.com, Email: info@happyacres.com, Season: 5/1 to 10/1, Owner/Manager: Kevin & Greg Myers, Driving Directions: From Jct of US 45 and WI 50 go N on US 45 2 miles, then go W left on Cty NN 45th St for 1 1/2 miles, 2019 Rate Range: \$38.00 - \$55.00

### **WACO Satisfaction Guarantee - Family Camping Fun**

Limited Accessibility for people with disabilities. Please call for specifics. Sites and Services: 235 Total Sites, 150 Water/Elec Hookups, 18 Pull Throughs, 50 Seasonal Sites, 185 Overnight Sites, Dump station, Pay showers, LP gas, Groceries, Laundry, Snack bar, WIFI/Hot Spots, Wood for sale, ATM, Credit cards accepted, Recreation: Swimming pool, Swimming beach, Pond, Playground, Pavilion/Rec hall, Game room, Wagon rides, Jumping pillow, Amusement rides, Fishing, Bait, Trails, Themed weekends, Planned activities

To Rent: Sleeping cabins, Rentals w/bathroom, Rentals w/kitchenette, 11 Sleeping Cabins

**Nearby:** Six Flags Great America, Bristol Renaissance Faire, Great Lakes Dragway

Restrictions: Quiet Time: 10 PM - 8 AM, No Pets in Cabins GPS Coordinates: N42°35.877′W88°4.732′ - See ad page 54

### **CALEDONIA**

YOGI BEAR'S JELLYSTONE CALEDONIA, 8425 Hwy 38, Caledonia, 53108

262-835-2565, Fax: 262-835-4136, www.jellystone-caledonia.com,

Email: reservations@jellystone-caledonia.com, Season: 5/2 to 10/8, Owner/Manager: Theresa & Randy Isaacson & Bridget Bender. Driving Directions: From Milwaukee, I-94 7 mile Road exit 326, East 2 miles & North on Hwy 38 1/4 mile. 2019 Rate Range: \$23.00 - \$66.00 does not include per person fees.

### Family activities - Great amenities

Sites and Services: 222 Total Sites, 71 Full Hookups, 97 Water/Elec Hookups, 27 Pull Throughs, 27 Seasonal Sites, Dump station, Free showers, Offsite storage, LP gas, Groceries, Laundry, Snack bar, WIFI/Hot Spots, Worship service, Wood for sale, ATM, Credit cards accepted.

Recreation: Swimming pool, Pond, Playground, Ball diamond, Pavilion/Rec hall, Game room, Wagon rides, Jumping pillow, Outdoor movies, Fishing, Bait, Trails, Themed weekends, Planned activities, Balloon Water Wars, Picnic Splash, Heated pools, RC Track, Blow up area

To Rent: Sleeping cabins, Rentals w/bathroom, Rentals w/kitchenette, Rentals ADA compliant, Pedal carts, Golf carts, 25 Cabins

Nearby: Golf courses, Great America - 30 minutes, Miller Park - 20 minutes Restrictions: Quiet Time: 11:00 PM, 3 designated pet friendly cabins

### **DeFOREST**

MADISON WI KOA, 4859 County Hwy V, DeForest, 53532

608-846-4528, 800-562-5784, Fax: 608-846-4528, www.koa.com,

Email: madison@koa.com, Season: 4/1 to 11/1, Owner/Manager: Arnold & Terri Bernatchy, Driving Directions: Exit 126 off I-39/90/94 Dane-DeForest exit on Hwy V SE corner of interchange, behind state police building.

2019 Rate Range: \$25.00 - \$150.00

WACO Satisfaction Guarantee - Pull-Thru RV Sites, w/full-Hookups

Limited Accessibility for people with disabilities. Please call for specifics.

Sites and Services: 104 Total Sites, 91 Full Hookups, 7 Water/Elec Hookups, 2 Water Only Hookups, 81 Pull Throughs, 109 Overnight Sites, Dump station, Pay showers, Offsite storage, LP gas, Groceries, Laundry, WIFI/Hot Spots, Wood for sale, Credit cards accepted

**Recreation:** Swimming pool, Playground, Pavilion/Rec hall, Game room, Fenced pet area, Pool table, Vintage pinball games

To Rent: Sleeping cabins, Rentals w/bathroom, Pedal carts,

Travel Trailer Rentals, Bikes

Nearby: House on the Rock, Wisconsin Dells, U of Wisc Restrictions: Quiet Time: 10:00 PM - 7:00 AM, No Pets in rentals

**GPS Coordinates:** Lat: 43.24986 Long: 89.37015

### DELAVAN

SNUG HARBOR CAMPGROUND ON TURTLE LAKE, W7785 Wisc. Pkwy.,

Delavan, 53115, 608-883-6999, Fax: 608-883-6998, www.snugharborwi.com, Email: turtlevc@idcnet.com, Season: 4/15 to 10/15, Owner/Manager: Cheryl Spruce, Driving Directions: from Lake Geneva follow Hwy 50 east to Delavan, right at Walgreens, 9 miles to Cty A, go left on West on A 3 miles, follow signs, 2019 Rate Range: \$15.00 - \$50.00

**WACO Satisfaction Guarantee - Lakefront and Lake Views** 

Sites and Services: 64 Total Sites, 21 Full Hookups, 12 Pull Throughs, 22 Seasonal Sites, 42 Overnight Sites, Free showers, Laundry, Restaurant/bar, WIFI/Hot Spots, Wood for sale, ATM, Credit cards accepted

Recreation: Swimming beach, Playground, Game room, Fishing, Bait, Boat launch, Friday Night Fish Fry, Saturday Night Karaoke

To Rent: Non-motorized watercraft, Rowboats, Canoes

Nearby: Alpine Valley, Golf, Winery, Apple Orchard, Lake Geneva

Restrictions: Reservations Required, Quiet Time: 11:00 PM-7AM, No outside wood

brought in, No aggressive dog breeds

GPS Coordinates: N42°43'45.4" W088°41'05.8" - See ad page 59

### **FORT ATKINSON**

JELLYSTONE PARK OF FORT ATKINSON, N551 Wishing Well Drive,

Fort Atkinson, 53538, 920-568-4100, 877-232-7386, Fax: 920-568-4106, www.jellystonefort.com, Email: info@jellystonefort.com, Season: 5/2 to 10/13, Owner/Manager: Steven Cline, Driving Directions: From IL, I-90 to Janesville- RT 26

north, From Milwaukee I-94 West to Johnson Creek-Rt 26 South, From Madison I-94 East to Johnson Creek - Rt 26 South, 2019 Rate Range: \$28.00-\$47.00

**WACO Satisfaction Guarantee - Family Camping, Planned Activities** 

Limited Accessibility for people with disabilities. Please call for specifics. Sites and Services: 300 Total Sites, Dump station, Free showers, LP gas, Groceries, Laundry, Snack bar, WIFI/Hot Spots, Wood for sale, ATM, Credit cards accepted Recreation: Swimming pool, Pond, Playground, Ball diamond, Pavilion/Rec hall, Game room, Wagon rides, Jumping pillow, Outdoor movies, Space ball, Skate park, Fishing, Bait, Themed weekends, Planned activities, Water Wars, Dunk Tank, Mining,

To Rent: Sleeping cabins, Rentals w/bathroom, Rentals w/kitchenette, Rentals ADA compliant, Golf carts, Sleeping & Park Model Rentals

Nearby: Golf Course, Shopping, Lake Koshkonong

Restrictions: Quiet Time: 11 PM - 7 AM, No motorcycles, Family camping only, No Firewood allowed to be brought in, No pets in Rental units

GPS Coordinates: Lat: 42°51756 Long: 88°54716 - See ad page 58

### **LAKE GENEVA**

Inflatables, RC Track

COACHMAN'S TERRACE, W3540 State Road 50, Lake Geneva, 53147


262-248-3636, Fax: 262-249-1130, www.coachmansterrace.com,

Season: April - October, Owner/Manager: Beth Thilmont, Driving Directions: From Lake Geneva, 1/2 mile West on Hwy 50

**Quiet Campground, Gravel Sites** 

Sites and Services: 20 Total Sites, 20 Full Hookups, 9 Pull Throughs, 45 Seasonal Sites, Dump station, Free showers, Offsite storage, Laundry, Wood for sale, Credit cards accepted

Recreation: Swimming pool, Nearby: Boating, Skiing, Swimming **Restrictions:** Reservations Required



HIGHLY RATED

AWARD WINNING

**ACTIVITIES** and FACILITIES

Daily & Seasonal Sites Cabins - Park Model & Sleeping Yogi Bear™ & Friends **Character Appearances** Free Hey! Hey! Rides Themed Weekends & Live Entertainment Most Weekends **Supervised Activities Family Pavilion Activities Facility** 

Lodge - Camp Store Pic-a-Nic Basket Snack Bar **Modern Laundry Facility** 2 Heated Pools

Bathrooms/Showers at 3 Locations

18 Hole Mini Golf Course\* Water Wars\* - Dunk Tank\* Jumpshot Basketball\*

2 Large Inflatable Slides\* Gemstone Mining\*

Jumping Pillow\* - Jumping Pad\*

2 Young Kids Bounce Houses w/Slides\* Radio Controlled Car Racetrack

Rolling Log Challenge in Pool Water Wars Wagon Skate Park\* Sand Volleyball Kickball Field **Basketball Court Horseshoe Pits** 

> **Tennis Court Shuffleboard Courts** 3 Playgrounds Plus

New, Large Tire Playground

**Fishing Pond** 

\*Premium Amenities at an Affordable Price.

"It's All About The Stuff!"™

N551 Wishing Well Lane, Fort Atkinson, WI 53538 920-568-4100 • 877-232-7386 for reservations • 920-568-4106 fax www.jellystonefort.com · info@jellystonefort.com



























YOGI BEAR and all related characters and elements are trademarks of and © Hanna-Barbera. (s19)

### **MARSHALL**

### WHISTLE STOP CAMPGROUND, 114 Whistle St, Marshall, 53559

### 608-655-3080, www.whistlestopcampground.com,

Email: camp@whistlestopcampground.com, Season: April 15 - Oct 15, Owner/Manager: Bud Styer, Driving Directions: 4 miles west of I 94 on HWY 73 1 mile east of HWY 19 on HWY 73, 2019 Rate Range: \$45.00 to \$60.00 sites, \$90.00 to \$195.00 Cabins

### **WACO Satisfaction Guarantee**

Sites and Services: 60 Total Sites, 60 Full Hookups, 60 Water/Elec Hookups, 32 Pull Throughs, 28 Overnight Sites, Dump station, Free showers, Groceries, Snack bar, WIFI/Hot Spots, Wood for sale, ATM, Credit cards accepted

Recreation: Swimming beach, Pond, Playground, Jumping pillow, Outdoor movies, Peddle carts, Bikes, Space ball, Planned activities, Access to Amusement Park Little America, Tether ball, Volley Ball

To Rent: Rentals w/bathroom

Restrictions: Quiet Time: 11:00 pm - 8:00 am, No Reservation required weekdays, No pets in rentals - See ad page 63

### MILTON

### BLACKHAWK CAMPING RESORT, 3407 E. Blackhawk Drive, Milton, 53563 608-868-2586, 866-652-2586, www.RVonthego.com,

Email: blackhawk@RVontheGo.com, Season: Mid-April to Mid-October, Owner/Manager: Ann, Driving Directions: 1/2 mile North of Milton off Hwy 59, 2019 Rate Range: Campsite Prices Vary

### WACO Satisfaction Guarantee - Scenic Clear Lake, Mud Lake, Duck Lake

Limited Accessibility for people with disabilities. Please call for specifics.

Sites and Services: 494 Total Sites, 31 Water/Elec Hookups, 2 Pull Throughs, 439 Seasonal Sites, 32 Overnight Sites, Dump station, Free showers, LP gas, Groceries, Laundry, Wood for sale, ATM, Credit cards accepted

Recreation: Swimming pool, Swimming beach, Playground, Pavilion/Rec hall, Wagon rides, Outdoor movies, Fishing, Bait, Boat launch, Trails, Themed weekends, Planned activities, Kiddie pool, Live entertainment, Horseshoes, Basketball, Volleyball, Beach volleyball, Activity center for kids

To Rent: Rentals w/bathroom, Rentals w/kitchenette, Golf carts, Kayaks, Paddle boats, Ask about our pet friendly rental units

Nearby: Golf, Lake Koshkonong, Fireside Dinner Theater, Timerhill Winery, Fermented Cellar, and Northleaf Winery

Restrictions: Quiet Time: 11PM - 8AM

### LAKELAND RV CAMPGROUND, 2803 E State Rd. 59, Milton, 53563 608-868-4700, 866 860-5494, Fax: 608-868-5859,

www.lakelandcampingresort.com, Email: lakeland@equitylifestyle.com Season: April 15 - Oct. 15, Owner/Manager: Natasha/Shane, Driving Directions: From Jct- I-90 Exit 163 & Hwy 59, go 2 1/4 miles East on Hwy 59, Enter on the left, 2019 Rate Range: Campsite Prices Vary

### On Lake Koshkonong

Limited Accessibility for people with disabilities. Please call for specifics.

Sites and Services: 702 Total Sites, 134 Water/Elec Hookups, 7 Pull Throughs, 675 Seasonal Sites, 75 Overnight Sites, Dump station, Free showers, LP gas, Groceries, Laundry, Snack bar, WIFI/Hot Spots, Worship service, Wood for sale, ATM, Credit cards accepted

Recreation: Swimming pool, Swimming beach, Pond, Playground, Pavilion/Rec hall, Wagon rides, Outdoor movies, Fishing, Bait, Boat Launch, Trails, Themed weekends, Planned activities, Live entertainment, Tennis, Shuffleboard, Basketball, Volleyball To Rent: Rentals w/bathroom, Rentals w/kitchenette, Golf carts, Ask about Our Pet Friendly Rental Units.

Nearby: Golf, Fireside Dinner Theater, Madison Zoo - See ad pages 55

### MILTON KOA/HIDDEN VALLEY RESORT, 872 E Hwy 59, Milton, 53563 608-868-4141, 800-469-5515, Fax: 608-868-5979, www.miltonwikoa.com,

Email: hiddenvalleymilton@gmail.com, Season: 4/26 to 10/20,

Owner/Manager: Jim & Marcia Kersten, Driving Directions: 1/2 mile E of I-90 on hwy 59, 2019 Rate Range: \$42.00 - \$87.00

### WACO Satisfaction Guarantee - Clean, Spacious, Family Camping

Limited Accessibility for people with disabilities. Please call for specifics.


Sites and Services: 264 Total Sites, 224 Full Hookups, 40 Water/Elec Hookups, 32 Pull Throughs, 100 Seasonal Sites, 164 Overnight Sites, Dump station, Free showers, LP gas, Groceries, Laundry, Snack bar, WIFI/Hot Spots, Wood for sale, ATM, Credit cards

Recreation: Swimming pool, Playground, Ball diamond, Pavilion/Rec hall, Game room, Wagon rides, Skate park, Trails, Themed weekends, Planned activities, Frisbee, Golf, Gaga ball

To Rent: Sleeping cabins, Rentals w/bathroom, Rentals w/kitchenette, Housekeeping rentals, Pedal carts, Golf carts, Bikes

Nearby: Boating, Golf, Fishing Restrictions: Quiet Time: 11 PM

GPS Coordinates: Lat: 42.82674 Long: 89.01620 - See ad pages 60 & 61



608-883-6999 www.snugharborwi.com

### **PALMYRA**

CIRCLE K CAMPGROUND, W1316 Island Road, Palmyra, 53156

**262-495-2896**, Fax: 262-495-2188, **www.circlekcamp.net**, Email: circlekcamp@ centurytel.net, Season: 5/1 to 3rd weekend in October, Owner/Manager: Coleen & Ed Dionne, Driving Directions: From Hwy 59 & 106, go N on 106 3 miles, E on Island Rd 1 mile, 2019 Rate Range: \$25.00 - \$45.00/night, \$525.00 Month, \$1620.00 plus tax/seasonal

### Seasonal & Monthly, Overnight, Spacious

Sites and Services: 99 Total Sites, 99 Seasonal Sites, Free showers, LP gas, Groceries, Laundry, Wood for sale, ATM, Credit cards accepted

Recreation: Swimming pool, Swimming beach, Pond, Playground, Pavilion/Rec hall, Game room, Wagon rides, Fishing, Bait, Trails, Themed weekends, Planned activities, **Archery Tag** 

To Rent: Pedal carts

Nearby: Hiking & Biking Trails, Horseback Riding

### **SAUK CITY**

BUDDY'S RIVER RESORT, 7539 Hwy 12, Sauk City, 53583

608 644-6390, www.buddysriverresort.com, Season: Mid-April-Mid-October, Email: info@buddysriverresort.com, Owner/Manager: Greg Neumaier, Sites and Services: 140 Total Sites, 101 Seasonal Sites, Dump station, Pay showers Recreation: Swimming beach, Fishing, Boat launch

### **STOUGHTON**

BADGERLAND CAMPGROUND, 2671 Circle Drive, Stoughton, 53589 608-873-5800, www.badgerlandcampground.com, Season: 4/1 to 10/30, Email: info@badgerlandcampground.com, Owner/Manager: Bert Davis, Driving Directions: I 90/39 Exit 147 South on N, 1.5 miles turn right on Circle Dr. Office 1/2 mile on left, 2019 Rate Range: \$43.00 to \$52.00 Night plus tax

*Sites and Services:* 90 Total Sites, 8 Pull Throughs, 44 Seasonal Sites, 46 Overnight Sites, Dump station, Pay showers, LP gas, Restaurant/bar, WIFI/Hot Spots, Wood for sale, ATM, Credit cards accepted

Recreation: Swimming beach, Pond, Playground, Wagon rides, Fishing, Themed weekends, Planned activities, Water trampoline

To Rent: Rentals w/bathroom, Golf carts

Nearby: Madison, Lake Kegonsa, Lake Kegonsa State Park

Restrictions: Quiet Time: 10:30 PM - 7:30 AM





### Lake Lenwood...



is a private 20 acre spring-fed glacial lake. Great swimming and fishing (catch and release only and no license required), sandy beach, pier with diving board, raft, water basketball, kiddy beach w/slide, grassy picnic area and a complete playground featuring an enclosed 20 foot high spiral slide "The Tower".

FOR RENT: row boats, paddle boats, canoes, kayaks & hydro bikes.

No gas motors or inflatable boats.

### Family Camping

Quiet and relaxing atmosphere. Clean facilities. Lakefront sites. Water, electric and sewer hookups. Big rigs welcome. 30 and 50 amp. Fishing, Hiking, Firepits, Firewood and ice available.



SEASONAL SITES AVAILABLE

(262) 334-1335

Call or write for free brochure. 7053 Lenwood Drive West Bend, WI 53090

enwood

ake

**BEACH & CAMPGROUND** 

Visit our website: www.lakelenwood.com

> 30 mi. North of Milwaukee 17 mi. from Lake Michigan



### WATERTOWN

RIVER BEND RV RESORT, W6940 Rubidell Road, Watertown, 53094 920-261-7505, Fax: 920-261-1007, www.rbresort.com, Email: info@rbresort.com,

Season: 4/15 to 10/15, Owner/Manager: Kristen Swisher,

2019 Rate Range: \$30.00 - \$125.00

### **WACO Satisfaction Guarantee - Family Fun for Everyone**

Limited Accessibility for people with disabilities. Please call for specifics.

Sites and Services: 614 Total Sites, 614 Water/Elec Hookups, 6 Pull Throughs, 500 Seasonal Sites, 100 Overnight Sites, Dump station, Pay showers, Offsite storage, LP gas, Groceries, Laundry, Restaurant/bar, Snack bar, WIFI/Hot Spots, Wood for sale, ATM, Credit cards accepted

Recreation: Swimming pool, Swimming beach, Pond, Playground, Ball diamond, Pavilion/Rec hall, Game room, Wagon rides, Jumping pillow, Outdoor movies, Fishing, Bait, Boat Launch, Trails, Snowmobile trails, Themed weekends, Planned activities, Dunk Tank, Waterslides, Shuffleboard, Volleyball, Horseshoes, Basketball To Rent: Sleeping cabins, Rentals w/bathroom, Rentals w/kitchenette, Rentals ADA

compliant, Pedal carts, Golf carts, Lodge, Bikes

Nearby: Golf, Fishing, Shopping

Restrictions: Reservations Required, Quiet Time: 11 PM - 8 AM,

All Sites - Back in Only - See ad this page

### **WEST BEND**

LAKE LENWOOD BEACH AND CAMPGROUND, 7053 Lenwood Drive, West Bend, 53090, 262-334-1335, www.lakelenwood.com, Season: 4/19 to 10/13, Owner/Manager: Mike & Mary Dricken, Driving Directions: 25 miles N of Milwaukee from Hwy 45 or 41, E on Hwy D to Hwy 144 N, then N on Hwy 144 1 mile, then right East on Wallace Lake Rd. 200 ft. to Lenwood Drive. From I-43: Hwy 33 West 15 mi. to Trenton Rd just past airport Right North 1.5 Mi. to Wallace Lake Rd. Left West 1.2 mi. to Lenwood Drive, 2019 Rate Range: \$44.25-\$48.25

### WACO Satisfaction Guarantee - Trees, Lakefront, Grassy, Quiet

Limited Accessibility for people with disabilities. Please call for specifics.

Sites and Services: 130 Total Sites, 90 Full Hookups, 130 Water/Elec Hookups, 10 Pull Throughs, 50 Seasonal Sites, 80 Overnight Sites, Dump station, Pay showers, Offsite storage, WIFI/Hot Spots, Wood for sale, Credit cards accepted

Recreation: Swimming beach, Playground, Fishing, Bait, Trails, Diving board, Raft, Kiddie beach with slide

To Rent: Non-motorized watercraft, Rowboats, Paddleboats, Hydrobikes, Canoes Nearby: Laundry, "Eisenbahn" Rails to Trails, Cabela's

Restrictions: Quiet Time: 9:30 PM to 8:00 AM, Family-type camping, no barking dogs - other pet restrictions - See ad this page

### WHITEWATER

SCENIC RIDGE CAMPGROUND, W7991 R&W Townline Road, Whitewater, 53190, 608-883-2920, Fax: 608-883-2925, www.scenicridgecampground.com, Email: scenicridgecamp@gmail.com, Season: April to October, Owner/Manager: Keith & Julie Michaels Tom & Micky Haeft, Driving Directions: from Hwy 12 just bordering the City of Whitewater follow to Cty Rd P South, 7 miles to R&W Townline Road West, 1 mile \* SEE FOR PRINTABLE MAP\*,

2019 Rate Range: \$39.00 - \$46.00 per site

### **WACO Satisfaction Guarantee - Shaded & Open Grassy Sites**

Limited Accessibility for people with disabilities. Please call for specifics.

Sites and Services: 194 Total Sites, 192 Water/Elec Hookups, 11 Pull Throughs, 134 Seasonal Sites, 60 Overnight Sites, Dump station, Free showers, Groceries, Laundry, Restaurant/bar, Snack bar, WIFI/Hot Spots, Wood for sale, Credit cards accepted

Recreation: Swimming beach, Pond, Playground, Pavilion/Rec hall, Wagon rides, Jumping pillow, Outdoor movies, Fishing, Bait, Boat launch, Trails, Themed weekends, Planned activities, Excellent fishing, Sat evening Ski Show on beach, Fall haunted trails, Water inflatables


To Rent: Rentals w/bathroom, Rentals w/kitchenette, Housekeeping rentals, Motorized watercraft, Non-motorized watercraft, Golf carts, On Site RV Rentals

Nearby: WI bike trails, Small Town shops, Alpine Valley Music Theater

Restrictions: Reservations Required, Quiet Time: 10 pm to 8 am, Check-in hours NO Later than 10:30 pm nightly, Must be 21

To Rent: Site or unit, Pets Welcome-must be attended to, cleaned up after and leashed at all times. No pets in rental units

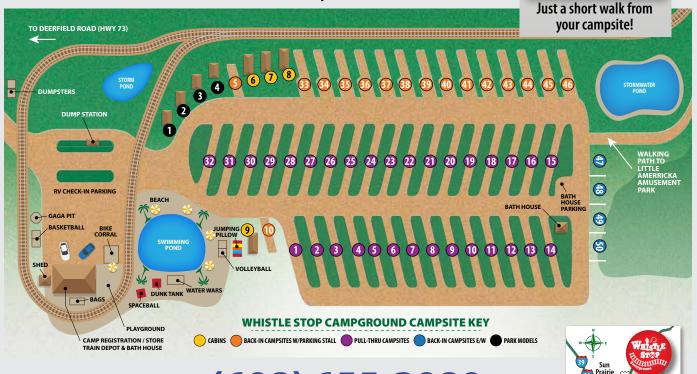




### **FACILITIES and ACTIVITIES**

60 Full Hookups • 4 Deluxe Cabins • 4 Park Model Rentals • 32 Pull Throughs 4 Water/Elec Hookups • 28 Overnight Sites • Dump Station • Free Showers LP Gas • Groceries • Snack Bar • WIFI/Hot Spots • Wood for Sale • ATM Credit Cards accepted • Swimming Pond-Beach • Playground • Jumping Pillow OutdoorMovies • Amusement Rides • Space Ball • Planned Activities





Reservations: (608) 655-3080

114 Whistle St • PO Box 177 • Marshall, WI 53559

## www.whistlestopcampground.com



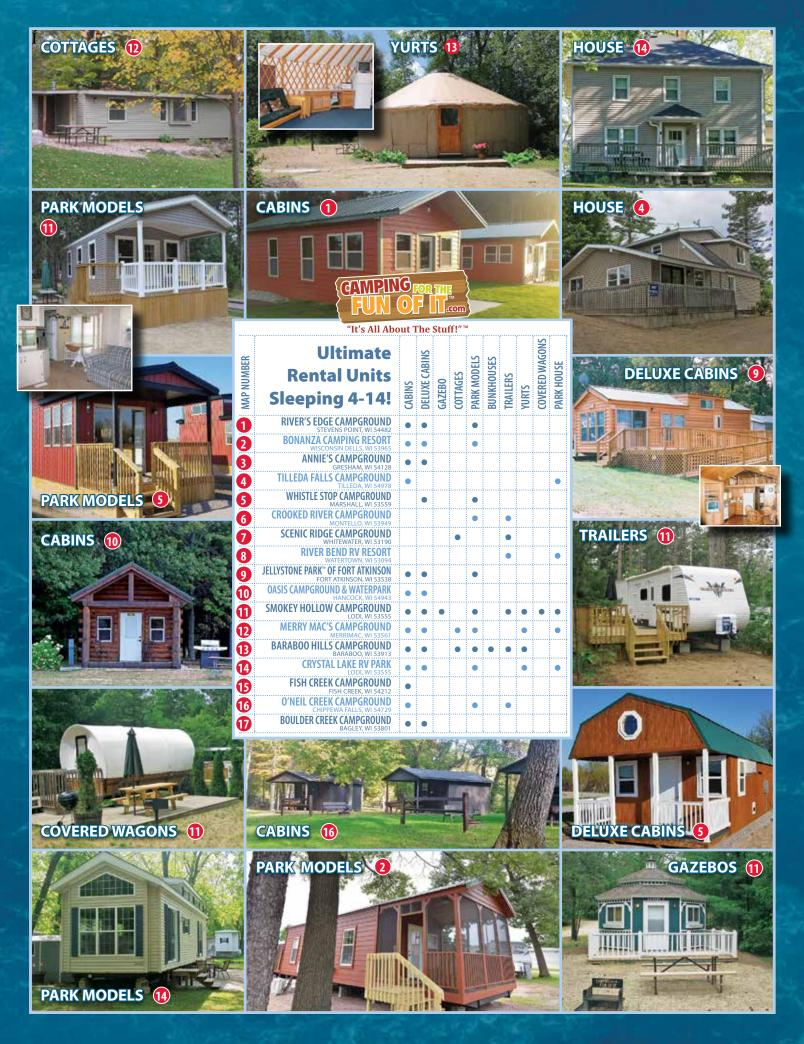














www.campingforthefunofit.com