
2018 CAMPING GUIDE

WISCONSIN

Camping Memories Made Here

CREATING THOSE CAMPFIRE MOMENTS!















www.wisconsincampgrounds.com

Scenic Ridge

Spacious RV & Tent Sites | Cottage & RV Unit Rentals

- * Pontoon Boat, Kayak, Canoe & Paddle Board Rentals
- * Sandy Swimming Beach
- * Hiking Trails
- * Camp Store & Full Menu Snack Shack
- * Planned Activities & Themed Weekends
- * So Much More ...

W7991 R and W Townline Rd Whitewater, WI 53190

608-883-2920

A place like no other, where today's moments become tomorrow's memories


www.scenicridgecampground.com

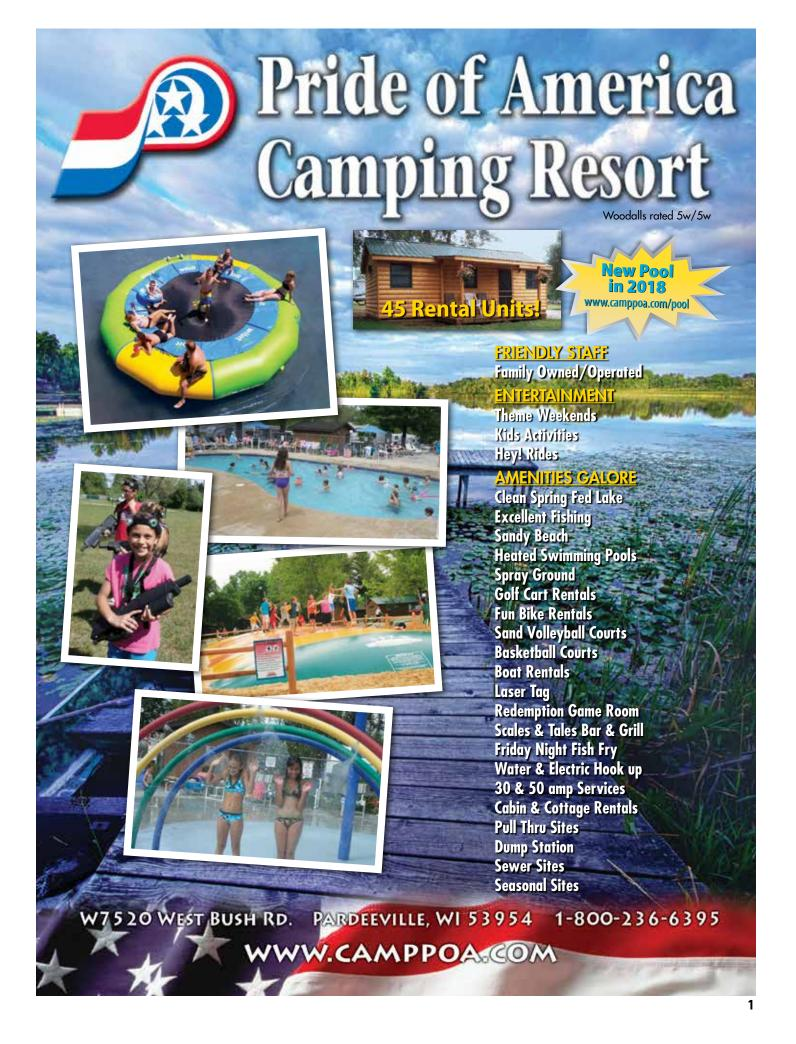
Where family memories are made!













Experience Comes Results

With real estate sales totaling over \$100 Million dollars since 2004, the results are in the numbers. Put our experience to work for you.

Contact us today!

John Jaszewski Owner/Broker - MN & WI

Properties Plus, LLC 724 E. Broadway Winona, MN 55987

507-452-5700 507-450-5626 (Cell)





Selling:

Free market evaluation at convention. Value based on fact not fiction. I will get you all you deserve from your Park by showing you income items that triple your values!!!! Bring your last year's schedule C, Tax Return and any info you have and in 30 minutes I can show you what to do next to increase the value of your most precious asset! Properties Plus - where results matter!

NOT Selling? – Properties Plus can help you develop a great business plan to show the proper growth you will need to refinance or add working capital for the next phase of development. Again all we need is 30 minutes of time to input numbers off your taxes and then 10 minutes to speak with you.

Maybe Selling? (sometime in the future):

This is the best time to set into motion a 2-3 year plan to improve the P&L, including any cash payments that need to hit the books, action plans to increase sales and decrease expenses. Building a plan to improve the Net Operating Income is key to best possible sales value. **Ask us how!**

john@propertiespluswinona.com | www.propertiespluswinona.com



W5449 Archer Lane Wild Rose, WI 54984 866-450-CAMP (2267) 920-622-3498







National Award Winning Campground

Proud Member:











Heated Water Park, Swim-Up, Splash Pad **NEW SWIM UP TIKI BAR**

> **Jumping Pillow Volleyball & Basketball Courts** Gaga Ball **Kusel Lake with Sandy Beach** with Wipe Out Zone Water Craft Rentals **Chippy Express Train Rides Pedal Bike Rentals Gemstone Mining Chippy's Catch & Release Pond Mini Golf 4 Playgrounds Game Room On-Site Restaurant** Spacious and "Big Rig" Friendly **Cabin Rentals**

Day Passes also available Monday-Friday



Let Evergreen Campsites & Resort be your acation destination!





NEW FOR 2018 SEASON BRAND NEW PULL THRU SITES 1A-1X!

Alphabetical Listing of Towns with Campgrounds

REGION 1
REGION 2
REGION 3
REGION 4
REGION 5

REGION 6

Indian Head - 8 - 12 Northwoods - pages 13 - 15

Central Wisconsin River - pages 16 - 31

East Wisconsin Waters - pages 35 - 47

Hidden Valleys - pages 48 - 53

Southeastern Wisconsin - pages 55 - 63



The WACO Directory is separated into the six tourism regions in the state to make it easier for you to plan your trip.

WACO Director	y is separated into th
Town	Region
Algoma	East Wisconsin Waters
Alma	Indian Head
Alma Center	Indian Head
Arbor Vitae	Northwoods
Arkdale	Central Wisconsin River
Bagley	Hidden Valleys
Baileys Harbor	East Wisconsin Waters
Bancroft	Central Wisconsin River
Baraboo	Central Wisconsin River
Birchwood	Indian Head
Birnamwood	East Wisconsin Waters
Black River Falls	Indian Head
Bristol	Southeastern Wisconsin
Brodhead	Hidden Valleys
Brussels	East Wisconsin Waters
Caledonia	Southeastern Wisconsin
Cambria	Central Wisconsin River
Campbellsport	East Wisconsin Waters
Cascade	East Wisconsin Waters
Cassville	Hidden Valleys
Chetek	Indian Head
Chilton	East Wisconsin Waters
Chippewa Falls	Indian Head
Conover	Northwoods
Couderay	Indian Head
Crivitz	Northwoods
De Pere	East Wisconsin Waters
Deforest	Southeastern Wisconsin
Delavan	Southeastern Wisconsin
Eagle River	Northwoods
Egg Harbor	East Wisconsin Waters
Ellison Bay	East Wisconsin Waters
Fairchild	Indian Head
Fish Creek	East Wisconsin Waters
Florence	Northwoods
Fond Du Lac	East Wisconsin Waters
Fort Atkinson	Southeastern Wisconsin
Fountain City	Hidden Valleys
	Town Algoma Alma Alma Center Arbor Vitae Arkdale Bagley Baileys Harbor Baraboo Birchwood Birnamwood Black River Falls Bristol Brodhead Brussels Caledonia Cambria Campbellsport Cascade Chetek Chilton Chippewa Falls Conover Couderay Crivitz De Pere Deforest Delavan Eagle River Egg Harbor Ellison Bay Fairchild Fish Creek Florence Fond Du Lac Fort Atkinson

Page	Town	Region
38	Fremont	East Wisconsin Waters
20	Friendship	Central Wisconsin River
49	Galesville	Hidden Valleys
13	Gleason	Northwoods
39	Glenbeulah	East Wisconsin Waters
39	Green Lake	East Wisconsin Waters
39	Gresham	East Wisconsin Waters
20	Hancock	Central Wisconsin River
9	Hayward	Indian Head
14	Hiles	Northwoods
39	Iola	East Wisconsin Waters
10	Iron River	Indian Head
39	Kewaunee	East Wisconsin Waters
39	Kingston	East Wisconsin Waters
11	Ladysmith	Indian Head
49	La Crosse	Hidden Valleys
58	Lake Geneva	Southeastern Wisconsin
14	Lakewood	Northwoods
20	Lodi	Central Wisconsin River
49	Lone Rock	Hidden Valleys
22	Lyndon Station	Central Wisconsin River
58	Madison	Southeastern Wisconsin
39	Manawa	East Wisconsin Waters
41	Marion	East Wisconsin Waters
58	Marshall	Southeastern Wisconsin
49	Melrose	Hidden Valleys
22	Merrimac	Central Wisconsin River
59	Milton	Southeastern Wisconsin
14	Minocqua	Northwoods
22	Montello	Central Wisconsin River
26	Mosinee	Central Wisconsin River
14	Mountain	Northwoods
26	Necedah	Central Wisconsin River
26	Nekoosa	Central Wisconsin River
11	New Auburn	Indian Head
41	New London	East Wisconsin Waters
41	Oshkosh	East Wisconsin Waters
11	Osseo	Indian Head
26	Oxford	Central Wisconsin River
59	Palmyra	Southeastern Wisconsin

	, , ,	•
Page	Town	Region
26	Pardeeville	Central Wisconsin River
14	Pelican Lake	Northwoods
41	Plymouth	East Wisconsin Waters
27	Portage	Central Wisconsin River
15	Porterfield	Northwoods
27	Poynette	Central Wisconsin River
41	Redgranite	East Wisconsin Waters
41	Reedsville	East Wisconsin Waters
15	Rhinelander	Northwoods
49	Richland Center	Hidden Valleys
27	Rio	Central Wisconsin River
42	Shawano	East Wisconsin Waters
15	Silver Cliff	Northwoods
52	Sparta	Hidden Valleys
11	Spooner	Indian Head
52	Spring Green	Hidden Valleys
15	St. Germain	Northwoods
29	Stevens Point	Central Wisconsin River
12	Stone Lake	Indian Head
60	Stoughton	Southeastern Wisconsin
42	Sturgeon Bay	East Wisconsin Waters
44	Tilleda	East Wisconsin Waters
15	Tomahawk	Northwoods
12	Trego	Indian Head
44	Two Rivers	East Wisconsin Waters
53	Warrens	Hidden Valleys
12	Wascott	Indian Head
44	Washington Island	East Wisconsin Waters
60	Watertown	Southeastern Wisconsin
44	Waupaca	East Wisconsin Waters
45	Wautoma	East Wisconsin Waters
60	West Bend	Southeastern Wisconsin
53	West Salem	Hidden Valleys
60	Whitewater	Southeastern Wisconsin
45	Wild Rose	East Wisconsin Waters
53	Wilton	Hidden Valleys
29	Wisconsin Dells	Central Wisconsin River
30	Wisconsin Rapids	Central Wisconsin River
30	Wonewoc	Central Wisconsin River
15	Woodruff	Northwoods





Ho-Chunk RV Resort and Campground N2884 28th Avenue | Lyndon Station, WI 53944

608-666-2040

Full Hookups available, including cable & 50 amp electric
Outdoor Swimming Pool, Store and Gift Shop
Weekend activities for children



Playground
Canoe Rental
Paddle Boat Rental
Game Room
Hot Showers
Laundry Room
Dump Station
Recycling Station
Propane
Seasonal Sites Available
Pets Welcome, on leash



http://www.ho-chunkrvresort.com

Welcome to W/ACO Member Campgrounds

Campground Name				P	age#	Reg.#
A A A A A A A A	A A	A	A	A	A	A
Ahnapee River Trails Campground Ale	goma	920-	487-577	77	35	4
Alana Springs Campground, LLC Richland C	enter	608-	647-260	00	49	5
	raboo	608-	356-589	90	16	3
American Resort & Campground Wisconsin	Dells	800-	433-35	57	29	3
	sham		787-363		39	4
	Pere		532-438		37	4
Arbor Vitae Campground Arbor			356-514		13	
Arrowhead Resort Campground Wisconsin			254-734		29	3
B B B B B B B B B B B B B B B B B B B		B	B	В	B	В
Badgerland Campground Stouc		_	873-580	_	60	6
	raboo		356-85(20	3
					42	4
Beach Harbor Resort and Campground Sturgeo	•		559-262			
Beantown Campground Baileys H			839-143		35	4
	nawa		596-330	-	39	4
Benson's Century Camping Resort, Inc Campbell	-		533-859		37	4
	lilton		868-258		59	6
	mont	920-	446-334	43	38	4
Bonanza Camping Resort Wisconsin	Dells	608-	254-812	24	29	3
Breezy Hill Campground Fond D	u Lac	920-	477-230	00	38	4
Buckatobon Lodge & Lighthouse Inn Co	nover	715-	479-466	60	13	2
Buffalo Lake Camping Resort Mor	ntello	608-	297-291	15	22	3
<u> </u>	c c	C	C	C	C	C
Camp 10 Campground LLC Reed	sville	929-	732-440	02	41	4
Chain O Lakes Campground Eagle	River	715-	479-670	08	13	2
Champions Riverside Resort Gale	sville	608-	582-299	95	49	5
Chapparal Campground LLC Won	ewoc	608-	464-320	00	30	3
Christian's Campground Pelican	Lake	715-	487-595	57	14	2
Circle K Campground Pal	myra	262-	495-289	96	59	6
	nkosh	920-	235-890	09	41	4
Coachman's Terrace Lake Ge	eneva	262-	248-363	36	58	6
Coon's Deep Lake Campground, LLC 0	xford	608-	586-564	14	26	3
Cozy-Inn Motel & Year Round RV Park Wisconsin R	apids	715-	423-122	20	30	3
	lhead	608-	897-220	07	48	5
	ntello		297-730		22	3
Crystal Lake RV Resort	Lodi		592-560		20	3
· • · · · · · · · · · · · · · · · · · ·) D	D	D	D	D	D
	koosa		886-387		26	3
	ıpaca		256-141		44	4
Dell Boo Family Campground Wisconsin	•		356-589		29	3
Dells Timberland Camping Resort Wisconsin			254-242		29	3
			254-24 <i>2</i> 789-211			
					15	2
Duck Creek Campground Parde			429-242		26	3
	E E	71E	E (42 12(E	E 0	<u>E</u>
	hetek		642-139		9	1
Edge 'O Dells Camping & RV Resort Wisconsin	veiis		253-427		29	3
		RE	GIO	N	IDEN	ATIF

Campground Name		Pa	ige# F	Rea.#
Egg Harbor Campground & RV Resort	Egg Harbor	920-868-3278	37	4
Evergreen Campsites & Resort, Inc.	Wild Rose	920-622-3498	45	4
F F F F F F F	F F F I		F	F
Farmer Gene's Campground, LLC	Marion	715-754-5900	41	4
Featherstone RV Park	Birchwood	715-354-3610	8	1
Fireside Campground	Lone Rock	608-583-5111	49	5
Fish Creek Campground	Fish Creek	920-495-2267	38	4
Flanagans Pearl Lake Campsites	Redgranite	920-566-2758	41	4
Frontier Wilderness Campground	Egg Harbor	920-868-3349	37	4
G G G G G	G G G	G G G	G	G
	Cambria	920-348-5488	20	3
Glacier Valley Compground			39	4
Grand Valley Campground	Kingston Gleason	920-394-3643 715-623-2267		2
Great Northern Campground			13	
Great River Harbor	Alma	608-248-2454	8	1
Green Acres Family Campground	New Auburn	715-967-2067	11	1
Green Lake Campground	Green Lake	920-294-3543	39	4
H H H H H H	н н н	н н н	Н	Н
Happy Acres Kampground	Bristol	262-857-7373	55	6
Harbour Village Resort	Sturgeon Bay	920-743-0274	42	4
Heaven's Up North Family Campground	Lakewood	715-276-6556	14	2
Hickory Oaks Fly-In And Campground	Oshkosh	920-235-8076	41	4
Hiles Pine Lake Campground	Hiles	715-649-3319	14	2
Hi-Pines Eagle River Campground	Eagle River	715-479-9124	13	2
Hixton/Alma Center KOA	Alma Center	715-964-2508	8	1
Ho-chunk RV Resort & Campground	Lyndon Station	608-666-2040	22	3
Hoeft's Resort & Campground, Inc	Cascade	262-626-2221	37	4
Holiday Shores Campground	Wisconsin Dells	608-254-2717	29	3
Homegrounds RV Park	Nekoosa	888-704-6588	26	3
Hucklberry Acres Campgrounds	New London	920-982-4628	41	4
Hy-Land Court RV Park & Campground	Ellison Bay	920-854-4850	38	4
	1 1 1 1	1 1 1 1		
In the Pines Seasonal Camp Resort	Lyndon Station	608-697-8341	22	3
Indian Shores Resort	Woodruff	715-356-5552	15	2
Indian Trail Resort	Couderay	715-945-2665	9	1
Indian Trails Campground	Pardeeville	608-429-3244	26	3
Iola Pines Campground, Inc.	Iola	715-445-3489	39	4
<u> </u>	ו נ נ		J	J
Jellystone Park of Fort Atkinson	Fort Atkinson	920-568-4100	58	6
KKKKKKK	K K K	к к к	K	K
Kalbus Country Harbor, Inc.	Oshkosh	920-426-0062	41	4
Kewaunee RV & Campground	Kewaunee	920-388-4851	39	4
Keyes Lake Campground	Florence	715-528-4907	13	2
L L L L L L		L L L	L	Ē
Lake Arrowhead Campground	Montello	920-295-3000	22	3
Lake Chippewa Campground	Hayward	715-462-3672	9	1
Lake Du Bay Shores Campground	Mosinee	715-462-3672	26	3
Lake George Campsite	Rhinelander			
		715-362-6152	15	2
Lake Lenwood Beach and Campground	West Bend	262-334-1335	60 45	6
Lake Of The Woods Campground	Wautoma	920-787-3601	45	4
Lake Wisconsin Campground	Poynette	608-635-0348	27	3
Lakeland Camping Resort	Milton	866-860-5494	59	6
Lakeside Campground	Montello	920-295-3000	22	3
Lakeview Campground	Chilton	920-439-1495	37	4
Leon Valley Campground	Sparta	608-269-6400	52	5
Little Creek Campground & Cabins LLC	Fairchild	715-533-8594	10	1

REGION IDENTIFICATION NUMBER

Campground Name	Pa	ige# Reg.#
Log Cabin Resort & Campground Trego	715-635-2959	12 1
Lost Falls Campground, LLC Black River Falls	715-284-7133	8 1
Lynn Ann's Campground St. Germain	715-542-3456	15 2
M M M M M M M	м м м	м м
Madison KOA DeForest	608-846-4528	57 6
Maple Heights Campground Lakewood	715-276-6441	14 2
Maple View Campsites Kewaunee	920-776-1588	39 4
McCaslin Mountain Campground Silver Cliff	715-757-3734	15 2
Merry Mac's Campground Merrimac	608-493-2367	22 3
Milton KOA Milton	608-868-4141	59 6
Moonlite Trails Campground, LLC Necedah	608-565-6936	26 3
N N N N N N N N N	N N N	N N
Neshonoc Lakeside Camp-Resort West Salem	608-786-1792	53 5
0 0 0 0 0 0 0 0 0 0	0 0 0	0 0
	888-817-5098	
Oakwood Bar-Restaurant & Campground Wild Rose	920-622-4361	45 4
O'Neil Creek Campground Chippewa Falls	715-723-6581	9 1
Oasis Campground & Waterpark Hancock	715-249-3322	20 3
PPPPPPPPP	P P P	P P
Patricia Lake Campground & RV Park Minocqua	715-356-3198	14 2
Pelican Lake Campground Pelican Lake	715-487-4600	14 2
Peshtigo River Campground, LLC Crivitz	715-854-2986	13 2
Pettibone RV Park & Campground La Crosse	608-782-5858	49 5
Pettit's Lakeview Campground LLC Milton	608-868-7800	59 6
Pheasant Ridge Resort Melrose	715-662-4040	49 5
Pine Grove Campground, LLC Shawano	715-787-4555	42 4
Pine Harbor Campground Chippewa Falls	715-723-9865	9 1
Pineland Camping Park Arkdale	608-564-7818	16 3
Plymouth Rock Camping Resort Plymouth	920-892-4252	41 4
Pride of America Camping Resort Pardeeville	800-236-6395	26 3
Q Q Q Q Q Q Q Q Q	Q Q Q	Q Q
Quietwoods South Camping Resort Brussels	920-825-7065	35 4
R R R R R R R R R R	R R R	R R
River Bay Premier Camping Resort Wisconsin Dells River Bend RV Resort Watertown	608-254-7193	30 3
	920-261-7505	60 6
River's Edge Campground Stevens Point	715-344-8058	29 3
Rose's Enchanted Forest Campground, LLC Wild Rose	920-622-3500	45 4
Rustic Timbers Door County Camping Egg Harbor	920-868-3151	37 4
S	S S S	S S
Scenic Ridge Campground Whitewater	608-883-2920	60 6
Scenic View Bar & Campground Spooner	715-468-2510	11 1
Schatzi's 4 Season Resort & Chipmunk Bar & Grill Wascott	715-466-4095	12 1
Sherwood Forest Camping & R.V. Park Wisconsin Dells	608-254-7080	30 3
Silver Cliff Camp Silver Cliff	262-366-1376	15 2
Silver Springs Campsites, Inc Rio	920-992-3537	29 3
Sky High Camping Resort Portage	608-742-2572	27 3
Sleepy Dragon Campground Rio	920-992-5157	27 3
Sleepy Hollow Campground Fountain City	608-687-8351	48 5
Sleepy Hollow Farm Campground Oshkosh	877-438-6531	41 4
Smokey Hollow Campground, LLC Lodi	608-635-4806	20 3
Snug Harbor Inn Campground on Turtle Lake Delavan	608-883-6999	57 6
Spur of the Moment Ranch Mountain	715-276-3726	14 2
St. Joseph Resort Necedah	608-565-7258	26 3
·		
.	608-253-2169	30 3
Stoney Creek RV Resort Osseo	715-597-2102	11 1
	REGION	IDENTIF

Campground Name		Pa	nge# F	Rea.#
Summer Hideway RV Campground Resort	Necedah	608-565-3825	26	3
Summit Lake Campground	Stone Lake	715-354-7241	12	1
T T T T T T	ттт	ттт	т	т
T.J.'s Timberline Resort & Campground	Chetek	715-353-2238	9	1
Terrace View Campsites	Tomahawk	715-453-8352	15	2
The Oaks At Rustic Ridge	Friendship	608-547-6620	20	3
The Reel Inn RV Campground & Log Lodge	Necedah	608-565-2262	26	3
Thornapple River Campground	Ladysmith	715-532-7034	11	1
Tilleda Falls Campground	Tilleda	715-787-4143	44	4
Tranquil Timbers Camping Resort	Sturgeon Bay	920-743-7115	44	4
Treeland Farm RV Resort	Hayward	715-462-3874	10	1
Tunnel Trail Campground	Wilton	608-435-6829	53	5
v v v v v v	v v v	v v v	V	V
Village Inn on the Lake Hotal & RV Park	Two Rivers	920-794-8818	44	4
Vista Royalle Campground	Bancroft	715-335-6860	16	3
${\color{red} w}$ ${\color{gray} w}$ ${\color{gray} w}$ ${\color{gray} w}$ ${\color{gray} w}$ ${\color{gray} w}$	w w	w w w	W	W
Wagon Trail Campground LTD	Ellison Bay	920-854-4818	38	4
Washington Island Campground, LLC Washi	ngton Island	920-847-2622	44	4
Waupaca S'more Fun Campground	Waupaca	715-258-8010	44	4
Weaver's Resort & Campground	Pelican Lake	715-487-5217	14	2
Westward Ho RV Resort & Campground	Glenbeulah	920-234-0133	39	4
Whistle Stop Campground	Marshall	608-655-3080	58	6
Whitetail Bluff Camp & Resort, LLC	Cassville	608-725-5577	48	5
Wilderness Campground	Montello	608-297-2002	22	3
Wildlife Campgrounds	Birnamwood	715-449-3617	35	4
Wildwood Campground	Iron River	715-372-4072	10	1
Willow Mill Campsite, LLC	Rio	920-992-5355	29	3
Wisconsin Dells KOA W	sconsin Dells	608-254-4177	30	3
Wisconsin Riverside Resort	Spring Green	608-588-2826	52	5
Wolf River Campground	New London	920-982-2458	41	4
<u>Y Y Y Y Y Y Y </u>	Y Y Y	Y Y Y	Y	Y
Yogi Bear's Jellystone Park & Camp Resort	Caledonia	262-835-2565	55	6
Yogi Bear's Jellystone Park™ - Bagley	Bagley	608-996-2201	48	5
Yogi Bears Jellystone Park & Camp Resort	Fremont	920-446-3420	38	4
Yogi Bear's Jellystone Park & Camp Resort Door County	Sturgeon Bay	920-743-9001	44	4
Yogi Bear's Jellystone Park Camp-Resort-Wis Dells Wi	sconsin Dells	800-462-9644	30	3
Yogi Bear's Jellystone Park - Warrens	Warrens	888-386-9644	53	5
Yukon Trails Camping & RV Resort Ly	ndon Station	608-666-3261	22	3

Table Of Contents



Alphabetical Listing of Towns	4
Alphabetical Listing of Campgrounds	6-7
Indian Head County	8-12
Northwoods 1	3-15
Central Wisonsin River Country 1	6-31
East Wisconsin Waters 3	5-47
Hidden Valleys 4	8-53
Southeastern Wisconsin 5	5-63

Contact Information

For information on circulation, advertising or suggestions:

Lori Severson N22676 US Hwy 53, P.O. Box 228, Ettrick, WI 54627 **800-843-1821** • 608-525-2327 • Fax 608-525-2328

REGION IDENTIFICATION NUMBER

Vekome for NEAD HEAD COUNTRY	Listing Page	Total Sites	See Ad Page
Eagle View RV Camp LLC, Chetek	9	24	
Featherstone RV Park, Birchwood	8	18	
Great River Harbor, Alma	8	120	
Green Acres Family Campground, New Auburn	11	81	
Hixton/Alma Center KOA, Alma Center	8	80	8
Indian Trail Resort, Couderay	9	21	
Lake Chippewa Campground, Hayward	9	229	11
Little Creek Campground & cabins LLC, Fairchild	10	55	
Log Cabin Resort & Campground, Trego	12	25	64/IB
Lost Falls Campground, LLC, Black River Falls	8	40	
O'Neil Creek Campground, Chippewa Falls	9	380	64/IB
Pine Harbor Campground, Chippewa Falls	9	45	
Scenic View Bar & Campground, Spooner	11	45	
Schatzi's 4 Season Resort & Chipmunk Bar & Grill, Wascott	12	77	
Stoney Creek RV Resort, Osseo	11	192	12
Summit Lake Campground & RV Park, Stone Lake	12	45	
T.J.'s Timberline Resort & Campground, Chetek	9	23	
Thornapple River Campground, Ladysmith	11	25	
Treeland Farm RV Resort, Hayward	10	75	10
Wildwood Campground, Iron River	10	25	

ALMA

GREAT RIVER HARBOR, S2221 State Hwy 35, Alma, 54610

608-248-2454, 608-248-3393, Fax: 608-248-2454, www.greatriverharbor.com,

Email: greatriverharbor@aol.com, Season: May - Oct, Owner/Manager: Hale & Janet Evans, Driving Directions: 3 miles South of Alma on Hwy 35, (located on mile marker 747.9 on the Mississippi), 2018 Rate Range \$35 per night

Fun 'n the Sun Houseboat

Sites and Services: 120 Total Sites, Dump station, Free showers, Offsite storage, LP gas, Groceries, Public phone, Restaurant/bar, WIFI/Hot Spots, Wood for sale, Credit cards accepted

Recreation: Playground, Game room, Fishing, Bait, Boat launch, Fish cleaning house, Trails, Planned activities

To Rent: Housekeeping rentals, Motorized watercraft, Non-motorized watercraft, Pontoons, Fishing Boats and Houseboats

Nearby: Golf Courses, Winery Restrictions: Reservations Required

ALMA CENTER

HIXTON/ALMA CENTER KOA, N9657 State Hwy 95, Alma Center, 54611

715-964-2508, 800-562-2680, Fax: 715-964-1260, www.hixtonkoa.com,

Email: hixton@koa.com, Season: 5/1 to 10/31, Owner/Manager: John & Debbie Bierbach, Driving Directions: I-94 exit 105, turn left on Hwy 95, go 3 1/2 miles, camp is on left, 2018 Rate Range \$25 - \$50

WACO Satisfaction Guarantee - Peaceful and beautiful

Limited Accessibility for people with disabilities. Please call for specifics.

Sites and Services: 80 Total Sites, 42 Full Hookups, 28 Water/Elec Hookups,

57 Overnight Sites, Dump station, Free showers, Offsite storage, Laundry, Cable/tv/ hookup, WIFI/Hot Spots, Wood for sale, Credit cards accepted

Recreation: Swimming pool, Pond, Playground, Pavilion/rec hall, Wagon rides,

Jumping pillow, Catch & release fishing pond for kids

To Rent: Sleeping cabins, Rentals w/bathroom, Bikes, Dog Park

Nearby: Casino, Canoeing, Antique Malls Restrictions: Quiet Time: 10 PM - 8 AM

GPS Coordinates: Lat: 44.42090789289679 Long:90.95048904418945

See Ad This Page

BIRCHWOOD

FEATHERSTONE RV PARK, W650 Granite Rd, Birchwood, 54817

715-354-3610, www.featherstonervpark.com, Email: info@featherstonervpark. com, Season: May-October, Owner/Manager: Gail Edwardson & Rick Oswalt, Driving Directions from Hwy 53N, take Cty Rd V East, approx 6 miles, left on Hwy 48 E 4 miles, turn right on Loch Lomond Rd, 2 blocks, turn right on Granite Rd, 2018 Rate Range \$23.00 - \$25.00

WACO Satisfaction Guarantee - All full hookups

Sites and Services: 18 Total Sites, 18 Full Hookups, 17 Pull Throughs, 3 Seasonal Sites, 15 Overnight Sites, Free showers, Offsite storage, WIFI/Hot Spots, Wood for

Recreation: Playground, ATV trails, Direct ATV Trail Access Nearby: ATV trail-direct access, golf course and lakes

BLACK RIVER FALLS

LOST FALLS CAMPGROUND, LLC, N2974 E. Sunnyvale Rd.,

Black River Falls, 54615, 715-284-7133, 800-329-3911, www.lostfalls.com, Email: schapers@lostfalls.com, Season: Memorial Day Weekend thru Labor Day Weekend, Owner/Manager: Rose & Ed Schaper, Driving Directions: I-94 West on State Hwy #54, 11 miles to E Sunnyvale Rd, 2018 Rate Range \$30-\$40

WACO Satisfaction Guarantee - Grassy, semi-wooded, riverside

Sites and Services: 40 Total Sites, 12 Full Hookups, 9 Water/Elec Hookups, 3 Elec Only Hookups, 1 Pull Throughs, Free showers, Wood for sale, Credit cards accepted Recreation: Swimming beach, Playground, Pavilion/rec hall, Fishing, Trails,

Badmitten, Volleyball, Horse-shoes, Butterfly Habitat

To Rent: Housekeeping rentals, Non-motorized watercraft, Tubes, Kayaks, Canoes,

Nearby: Golf, Casino, Outdoor Water Park

Restrictions: Quiet Time: 11 PM - 7 AM, No Pets or Smoking in Cabins, Pets permitted in campsites, Pet deposit required

on/Alma Center On Historic Silver Mound.
An Award Winning Quiet Country Campground





Giant Jumping Pillow, Pool / Playground, WIFI / Cable

Sewer Hookups / Ex-Long Pull Thru Sites 48 Acres of beautiful woods, meadow, birds & flowers, Shaded level sites, Secluded tent sites, Pavilion, Immaculate KOA Facilities, Hot Showers & Restrooms, Laundry, Store, Saturday Hay Ride - Ice Cream Social

A Great Place to Meet Friends

10% Discount with KOA Value Kard - Buy One Here!

John & Debbie Bierbach • N9657 State Rd. 95 • Alma Center, WI 54611 • 7 15-964-2508 • 1-800-562-2680



Melcome

www.hixtonkoa.com



RUN WITH INNING TEA

UNBEATABLE MANAGEMENT SOFTWARE DESIGNED SPECIFICALLY FOR RV PARKS & CAMPGROUNDS

- View Availability By Grid & Park Map
- Strong Financial & Accounting Capabilities
- Integrated Point Of Sale
- Real Time Reservations Online
- Advanced Rate Schemes
- Recurring Charge Billing
- Cloud or Locally Hosted Options
- Mac or Windows Operating Systems
- Backed by an amazing support "pit crew"
 - Over 20 Years In The Camping Industry



campgroundmanager.com

CHETEK

EAGLE VIEW RV CAMP LLC, W16270 Cty Rd D & F, Chetek, 54728 715-924-3515, 715-642-1391, Fax: 715-924-3515,

www.eagleviewrvcampllc.com, Email: jmhh@centurytel.net, Season: May- Mid Oct, Owner/Manager: Jim & Kathy Shultz, Driving Directions: from Eau Claire, WI Hwy 53 N, Chetek exit, Cty I right, follow to Cty D right, 8 miles to Rusk County-to campground on left, 2018 Rate Range \$25.50

WACO Satisfaction Guarantee - New Park, Rural setting

Sites and Services: 24 Total Sites, 24 Full Hookups, 1 Pull Through, 20 Seasonal Sites, 4 Overnight Sites, Free showers, Laundry, WIFI/Hot Spots, Wood for sale

Recreation: Playground, Pavilion/rec hall, Game room, Fishing, Trails, Mini Golf

To Rent: Sleeping cabins, Bikes Nearby: Dining, golf, fishing

Restrictions: Quiet Time: 10:30 PM - 7:30 AM, Pets on Leash

T.J.'S TIMBERLINE RESORT & CAMPGROUND, 1189W N. Potato Lake

Road, Chetek, 54728, 715-353-2238, www.tjtimberline.com,

Email: jim@tjtimberline.com, Season: May - Sept, Owner/Manager: Deb & Jim Sterchy, Driving Directions: Just 13 miles East of Chetek take Hwy D East to County Road F on North Potato Lake Road,

2018 Rate Range \$25 camping day, \$450 week cabins

WACO Satisfaction Guarantee - Lakeshore Camping

Sites and Services: 23 Total Sites, 23 Water/Elec Hookups, 17 Seasonal Sites, 6 Overnight Sites, Pay showers, Restaurant/bar, Snack bar, WIFI/Hot Spots, Wood for sale, ATM

Recreation: Fishing, Bait, Boat launch, Fish cleaning house, ATV trails

To Rent: Housekeeping rentals, Motorized watercraft, Non-motorized watercraft

Nearby: Casino, golf, restaurants

CHIPPEWA FALLS

O'NEIL CREEK CAMPGROUND, 14912 105th Ave, Chippewa Falls, 54729 715-723-6581, Fax: 715-832-0740, www.oneilcreek.com,

Email: office@oneilcreek.com, Season: 4/15 to 10/15, Owner/Manager: Joe & Geri Walter, 2018 Rate Range \$38 - \$53

Family Big-Rigs Swimming Concessions

Limited Accessibility for people with disabilities. Please call for specifics.

Sites and Services: 380 Total Sites, 10 Full Hookups, 100 Water/Elec Hookups, 10 Pull Throughs, 270 Seasonal Sites, 110 Overnight Sites, Dump station, Free showers, LP gas, Groceries, Laundry, Snack bar, WIFI/Hot Spots, Wood for sale, ATM, Credit cards accepted Recreation: Swimming beach, Playground, Pavilion/rec hall, Game room, Wagon rides, Jumping pillow, Outdoor movies, Space ball, Fishing, Bait, Trails, Themed weekends, Planned activities, Lighted Train Ride

To Rent: Sleeping cabins, Rentals w/bathroom, Rentals w/kitchenette, Non-motorized watercraft, Tubes, Pedal carts, Golf carts, Travel Trailer, Canoes, Paddle Boats Nearby: Leinenkugel's, Lake Wissota, Tube Float

Restrictions: Quiet Time: 10:30 PM - 8:00 AM, Valid license to operate golf cart GPS Coordinates: Long: 44°995184 Lat: 91°367716 - See Ad Pages 64 & IBC

PINE HARBOR CAMPGROUND, 7181 185th Street, Chippewa Falls, 54729 715-723-9865, www.pineharborcampground.com, Email: pineharborcampground@yahoo.com, Season: May to Mid October, Owner/Manager: Philip Swanhorst, Driving Directions: from West take exit 80 off from Hwy 29 to 190th St. follow signs, 2018 Rate Range \$24.00 - \$31.00

Spacious, open, wooded sites

Sites and Services: 45 Total Sites, 10 Pull Throughs, 20 Seasonal Sites, 26 Overnight Sites, Dump station, Free showers, Laundry, WIFI/Hot Spots, Wood for sale

Recreation: Playground, Pavilion/rec hall, Trails, Themed weekends

Nearby: Water access, Groceries & L.P. gas Restrictions: Quiet Time: 11:00 PM to 8:00 AM GPS Coordinates: Lat: 44.947099 Long: -91.297279

COUDERAY

INDIAN TRAIL RESORT, 7431N Flowage Road, Couderay, 54828

715-945-2665, www.indiantrailresort.com, Email: indiantrailresort@yahoo.com, Season: Opening Fishing - Columbus Day, Owner/Manager: John & Brenda Dettloff, Driving Directions: from Hayward 13 miles E CR B, then 8 miles S on CR CC to New Post left on Flowage Rd 2 miles to dead end, 2018 Rate Range \$46

Well kept historic resort

Sites and Services: 21 Total Sites, 3 Full Hookups, 18 Water/Elec Hookups, 1 Pull Throughs, 20 Seasonal Sites, 1 Overnight Sites, Free showers, Restaurant/bar, Snack bar, WIFI/Hot Spots, Worship service

Recreation: Swimming beach, Playground, Fishing, Bait, Boat launch, Fish cleaning house, Trails, ATV trails, Swing set, Free Paddle Boats, Free Canoes, Fat Bike/hiking trails nearby, one mile from ATV trail, Picnic Table, Bench Swings, Dock-side gas/oil, Boating, Star Gazing, Wildlife viewing, Firepit, Free firewood

To Rent: Sleeping cabins, Rentals w/bathroom, Rentals w/kitchenette, Rentals ADA compliant, Housekeeping rentals, Motorized watercraft, Non-motorized watercraft, Sleeping rooms

Nearby: National Freshwater Fishing Hall of Fame, 100's of miles of Biking & Hiking trails, Golf courses, Shopping downtown Hayward

Restrictions: Reservations Required, Ouiet Time: 11PM - 8AM, No fireworks GPS Coordinates: 45.8993N, 91.1608W

HAYWARD

LAKE CHIPPEWA CAMPGROUND, 8380 N. County Road CC,

Hayward, 54843, 715-462-3672, www.lakechip.com, Email: info@lakechip.com, Season: 5/1-11/1, Owner/Manager: Don & Judy Robinson, Driving Directions: from Hayward 13 miles E on CR B, then 5 miles S on CR CC, 2018 Rate Range \$24-\$53

WACO Satisfaction Guarantee - Wooded, Lakeside Family Camping

Sites and Services: 229 Total Sites, 145 Full Hookups, 84 Water/Elec Hookups, 20 Pull Throughs, 95 Seasonal Sites, 134 Overnight Sites, Dump station, Pay showers, Offsite storage, LP gas, Groceries, Laundry, Snack bar, WIFI/Hot Spots, Wood for sale, ATM Recreation: Swimming beach, Playground, Ball diamond, Game room, Fishing, Bait, Boat launch, Fish cleaning house, Trails, Water Wars, Volley Ball, Basketball, Boating, Mini Golf, Horse shoes

To Rent: Sleeping cabins, Rentals w/bathroom, Rentals w/kitchenette, Rentals ADA compliant, Motorized watercraft, Non-motorized watercraft, Tubes, Pedal carts, Golf carts, Paddleboards, Paddleboats, Canoes, Kayaks

Nearby: 19 Golf courses, Shopping in downtown Hayward, Biking and Hiking trails

Restrictions: Quiet Time: 11 PM

GPS Coordinates: Lat: 45.9368256861 Long: -91.193872690 - See Ad Page 11

TREELAND FARM RV RESORT, 10138 W County Road B, Hayward, 54843, 715-462-3874, Fax: 715-462-9286, www.treelandresorts.com,

Email: treelandresorts@gmail.com, Season: 5/1 - 10/15, Owner/Manager: Cheryl, Harold, Jan, Tyler, Tatum & Mallory Treland, Driving Directions: 16 Miles East of Hayward on Highway "B", 2018 Rate Range \$42 - \$67

WACO Satisfaction Guarantee - Premium Full Hook-up Sites

Limited Accessibility for people with disabilities. Please call for specifics.

Sites and Services: 75 Total Sites, 75 Full Hookups, 70 Pull Throughs, 40 Seasonal Sites, 35 Overnight Sites, Dump station, Free showers, Offsite storage, LP gas, Groceries, Laundry, Public phone, Restaurant/bar, Snack bar, WIFI/Hot Spots, Wood for sale, ATM, Credit cards accepted

Recreation: Swimming pool, Swimming beach, Playground, Pavilion/rec hall, Game room, Outdoor movies, Fishing, Bait, Boat launch, Fish cleaning house, Trails, Planned activities, Tot's Fishing Trips, Kid's Games

To Rent: Sleeping cabins, Rentals w/bathroom, Rentals ADA compliant, Housekeeping rentals, Motorized watercraft, Non-motorized watercraft, Tubes, Pedal carts, Golf carts, Pontoons, Fishing Rigs, Kayaks, Paddle Boats

Nearby: Chippewa Flowage, National Freshwater Fishing Hall of Fame, Hayward's Main Street Shopping

Restrictions: Reservations Required, Quiet Time: 11PM - 8 AM, No Fireworks GPS Coordinates: Lat 45.98237 Long -91091193406- See Ad Below

LITTLE CREEK CAMPGROUND & CABINS LLC, 627 Tioga Rd.,

Fairchild, 54741, 715-533-8594, www.littlecreekcampgroundfairchild.com, Season: April - November, Owner/Manager: James & Vicki Littlefair, Driving Directions: from I-94, Osseo exit 88. E on Hwy 10 for 12 miles. Left on Humbird, right on E Main, left on Camp rd, right on Tioga

WACO Satisfaction Guarantee - Family-Friendly, ATV, Swim Pond

Limited Accessibility for people with disabilities. Please call for specifics.

Sites and Services: 55 Total Sites, 55 Full Hookups, 4 Pull Throughs, 39 Seasonal Sites, 16 Overnight Sites, Dump station, Pay showers, Offsite storage, Groceries, Laundry, Restaurant/bar, WIFI/Hot Spots, Wood for sale, Credit cards accepted Recreation: Swimming beach, Pond, Playground, Pavilion/rec hall, Game room, Wagon rides, ATV trails, Snowmobile trails, Themed weekends, Planned activities To Rent: Sleeping cabins, Rentals w/bathroom, Rentals w/kitchenette, Bikes

Nearby: ATV Trails, Golfing, Fishing Restrictions: Quiet Time: 11PM - 7AM

IRON RIVER

WILDWOOD CAMPGROUND, 9505 Wildwood Campground Rd, Iron River, 54847, 715-372-4072, Email: wildcamp@cheqnet.net, Season: May - October, Owner/Manager: Carl & Sandy Westlund, Driving Directions: from wayside on U.S. 2, South 3/4 mile on Wayside Rd, turn left on Wildwood Campground Rd, 2018 Rate Range \$25 + tax

WACO Satisfaction Guarantee - Shaded, lakeside, secluded, families Sites and Services: 25 Total Sites, 5 Full Hookups, 19 Water/Elec Hookups, 2 Pull Throughs, 11 Seasonal Sites, 14 Overnight Sites, Dump station, Free showers, WIFI/ Hot Spots, Wood for sale

Recreation: Swimming beach, Playground, Pavilion/rec hall, Fishing, ATV trails Nearby: Apostle Islands, ATV trails, Water Falls

The Wisconsin Association of Campground Owners honors Veterans, EMT's, Paramedics, Firefighters & Police Officers on Armed Forces Day during their Heroes Weekend, May 18th & 19th, 2018 by supplying deals, promotions, and offers.

 \star \star \star \star Participating Campgrounds \star \star \star \star Al's Fox Hill RV Park and Campground, Annie's Campground Baraboo Hills Campground, Buffalo Lake Camping Resort, Circle R Campground Champions Riverside Resort, Crazy Horse Campground, Duck Creek Campground Evergreen Campsites & Resort Inc., Glacier Valley Campground Grand Valley Campground, Green Acres Family Campground Indian Trails Campground, Lake Arrowhead Campground, Merry Mac's Campground Oasis Campground & Waterpark, Pineland Camping Park Pride of America Camping Resort, River's Edge Campground Scenic Ridge Campground, Sky High Camping Resort Sleepy Dragon campground, Stoney Creek RV Resort, Wilderness Campground

Wisconsin Riverside Resort, Yogi Bear Camp-Resort & Water Playground





LAKE CHIPPEWA CAMPGROUND 8380 N.County Rd. CC Hayward, WI 54843 (715)462-3672www.lakechip.com info@lakechip.com

CAMPSITES

100 wooded acres with sites for everything from tents to motor coaches. Lakeside, off lake, pull through, sewer hook-up, water and electric...

ACTIVITIES

15,300 acre lake, excellent fishing, sandy beach, sports, playground, minigolf, water skiing, biking, game room...

AMENITIES

modern bath houses, campstore & snack bar, bait shop, laundry, ATM, docks, boat launch, marine gas, l.p. fill & exchange...

RENTALS

travel trailers, park models, camper cabin, boats, pontoons, kayaks, canoes, paddleboards, paddleboats, golf carts and more...

LADYSMITH

THORNAPPLE RIVER CAMPGROUND, N6599 Hwy 27, Ladysmith, 54848 715-532-7034, Email: nozinabook@yahoo.com, Season: 5/1 to 10/13, Owner/Manager: Thomas Kenny/Crystal Loesch, Driving Directions: 4 miles North of Ladysmith on Hwy 27, 2018 Rate Range \$25.00 - \$30.00

WACO Satisfaction Guarantee - Wooded Large sites, quiet

Limited Accessibility for people with disabilities. Please call for specifics.

Sites and Services: 25 Total Sites, 3 Full Hookups, 22 Water/Elec Hookups, 8 Pull Throughs, 10 Seasonal Sites, 15 Overnight Sites, Dump station, Free showers, Offsite storage, Wood for sale

Recreation: Fishing, Trails, ATV trails

To Rent: 2 - 28ft campers

Nearby: Golf, Restaurants, Shopping

Restrictions: Reservations Required, Quiet Time: 11pm, Dogs welcome on leash

NEW AUBURN

GREEN ACRES FAMILY CAMPGROUND, 30714 152nd Street, New Auburn, 54757, 715-967-2067, 715-214-5072, www.GreenAcresFamilyCampground.com, Email: info@greenacresfamilycampground.com, Owner/Manager: Kevin & Angela Pratt, Driving Directions: Hwy 53 Exit 118 onto CR-M to WI-40N, turn right on Sand Lake Rd-152nd St to 2nd campground on right: or US 8 to WI-40S, turn left onto Sand Lake Rd-152nd St, 2nd campground on right: or US 27 to CR-M, turn right onto 152nd St to 1st campground on left, 2018 Rate Range \$35 - \$45

WACO Satisfaction Guarantee - Unique Northwestern Wisconsin Adventure! Sites and Services: 81 Total Sites, 81 Full Hookups, 60 Seasonal Sites, 21 Overnight Sites, Free showers, Offsite storage, LP gas, WIFI/Hot Spots, Wood for sale, Credit cards accepted

Recreation: Swimming beach, Pond, Playground, Ball diamond, Pavilion/rec hall, Game room, Outdoor movies, Fishing, Bait, Boat launch, ATV trails, Snowmobile trails, Themed weekends, Planned activities, 30 Lakes/30 Minutes, Volleyball, Arcade & Large Rec Hall

Nearby: Eau Claire, Chippewa Falls, Sand Lake, Blue Diamond Recreational Area Restrictions: Quiet Time: 11:00 PM - 8:00 AM, Pets allowed-Must be leashed-Some **Breed Restrictions**

GPS Coordinates: Lat: N45°17.2438 Long: 91°22.1069

OSSEO

STONEY CREEK RV RESORT, 50483 Oak Grove Rd., Osseo, 54758,

715-597-2102, www.stoneycreekrvresort.com,

Email: info@stoneycreekrvresort.com, Season: 4/1 to 11/1, Owner/Manager: Brian & Deneen Pedersen & Joyce Stenklyft, Driving Directions: from I-94 and Hwy 10 E intersection, go 50' turn R or South on Oak Grove Rd by Dairy Queen - go 3 long blocks - We are on the right, 2018 Rate Range \$25 - \$60

WACO Satisfaction Guarantee - Big-Rigs, Blacktop roads

Sites and Services: 192 Total Sites, 81 Full Hookups, 31 Water/Elec Hookups, 16 Pull Throughs, 64 Seasonal Sites, 110 Overnight Sites, Dump station, Pay showers, Groceries, Laundry Cable/tv/hookup, Snack bar, WIFI/Hot Spots, Wood for sale, ATM, Credit cards accepted

Recreation: Swimming pool, Playground, Game room, Wagon rides, Jumping pillow, Skate park, Fishing, ATV trails, Themed weekends, Planned activities, Train Rides, Laser Tag, Full time activity director

To Rent: Sleeping cabins, Rentals w/bathroom, Rentals w/kitchenette, Rentals ADA compliant, Golf carts, GaGa Ball

Nearby: Norske Nook (Bakery & Restaurant), Amish Tours, Cheese Houses. Restrictions: Quiet Time: 11PM - 7AM, No Rottweilers, Pit Bulls, Dobermans or mix thereof. No pets in cabins

GPS Coordinates: N44 34.504 W091 11.792 - See Ad Page 12

SPOONER

SCENIC VIEW BAR & CAMPGROUND, 24560 Scenic View Ln., Spooner, 54801, 715-468-2510, www.scenicviewcampground.com,

Email: scenicview@centurytel.net, Season: 5/1 - 10/1, Owner/Manager: Carol Haseltine, Driving Directions: from Spooner, 9 miles W on Hwy 70, 2018 Rate Range \$25-\$40

Good fishing, good swimming

Sites and Services: 45 Total Sites, 5 Full Hookups, 2 Pull Throughs, 30 Seasonal Sites, 15 Overnight Sites, Dump station, Pay showers, Offsite storage, Groceries, Public phone, Restaurant/bar, Snack bar, Wood for sale, ATM, Credit cards accepted Recreation: Swimming beach, Playground, Fishing, Boat launch, Fish cleaning

house, Trails, Planned activities, On Poquette Lake To Rent: Rentals w/bathroom, Motorized watercraft

Nearby: Golf, Supper clubs, Antique & Specialty shops

Restrictions: Quiet Time: Midnight



STONE LAKE

SUMMIT LAKE CAMPGROUND & RV PARK,

3730 N Marsh Lake Rd, Stone Lake, 54876, **715-354-7241**, Fax: 715-354-7250, www.summitlakegamefarm.com, Email: phil@summitlakegamefarm.com, Season: May - October, Owner/Manager: Phillip Johnson, 2018 Rate Range Vary from \$20 - \$35

Sites and Services: 45 Total Sites, 33 Full Hookups, 12 Elec Only Hookups, Dump station, Pay showers, Laundry, Restaurant/bar, WIFI/Hot Spots, Wood for sale, ATM, Credit cards accepted

Recreation: Swimming beach, Playground, Fishing, Boat launch, Fish cleaning house, Trails, ATV trails, Snowmobile trails, Sporting Clays

To Rent: Sleeping cabins, Rentals w/bathroom, Rentals w/kitchenette, Non-motorized watercraft, Kayaks & Paddle Boards

LOG CABIN RESORT & CAMPGROUND, N7470 Log Cabin Drive, Trego 54888, **715-635-2959**, www.logcabin-resort.com, Season: 5/1 to 10/1, Owner/ Manager: John & Therese Gamble, Driving Directions: from Spooner, Hwy 53 N & 63 N, 5 miles, Hwy 63 N in Trego, immediate 1st drive (Log Cabin Drive) on left, 2018 Rate Range \$39-\$44 Camping / \$75 - \$235 Cabins

Clean Family River Fun

Sites and Services: 25 Total Sites, 3 Full Hookups, 25 Water/Elec Hookups, 1 Pull Throughs, 5 Seasonal Sites, 20 Overnight Sites, Dump station, Pay showers, WIFI/Hot Spots, Wood for sale, Credit cards accepted

Recreation: Swimming beach, Pond, Playground, Pavilion/rec hall, Fishing, ATV trails, Spray park, Inflatable play park, Sauna, Dunk Tank

To Rent: Sleeping cabins, Housekeeping rentals, Non-motorized watercraft, Tubes, Pedal carts, Canoes, Kayaks

Nearby: Hayward, Train Ride, Mini golf/go cart Restrictions: Quiet Time: 11 PM - 8 AM

GPS Coordinates: 45.9060 N, 91.8257 W - See Ad Pages 64 & IBC

WASCOTT

SCHATZI'S 4 SEASONS RESORT AND CHIPMUNK BAR & GRILL,

16095 S Chipmunk Hollow Rd, Wascott, 54890, 715-466-4095, www.schatzisresort.com, Email: goodtimes@schatzisresort.com, Season: Year Round, Owner/Man-

ager: Mark & Michele Johnson, Driving Directions: From the North: 45 miles South of Superior/Duluth. From State Hwy 53 at Wascott (between Gordon & Minong) take Douglas County Rd "T" West 6 miles to Chipmunk Hollow Rd Go North (Right) 1 Mile to end of the road on Cranberry Lake. From the South: 120 miles Northeast of the Twin Cities. From Intersate 35 at Hinkley take Hwy 48 East5 miles to Danbury Head North (left) on Hwy 35,23 miles to county road T. Head East (right) 13 miles to S Chipmunk Hollow Rd. Head North left 1 mile to end of rd at Cranberry Lake., 2018 Rate Range \$1800 Seasonal

WACO Satisfaction Guarantee - Seasonal Sites Available

Sites and Services: 77 Total Sites, 77 Full Hookups, 77 Seasonal Sites, Pay showers, Restaurant/bar, WIFI/Hot Spots, ATM, Credit cards accepted

Recreation: Swimming pool, Playground, Pavilion/rec hall, Game room, Fishing, Fish cleaning house, Trails, ATV trails, Snowmobile trails, Splash Pad, Fall Colors, Amazing Views, Gas/Groceries 1 mile

To Rent: Rentals w/bathroom, Rentals w/kitchenette, on ATV Trails #3

Nearby: National Forests, Golf, Casinos

Restrictions: Reservations Required, Quiet Time: 11:00 PM - 9:00 AM, Sorry, no pets in cabins

GPS Coordinates: Lat: 46.181412 Long:91.930512

GO TO WWW.WISCONSHICAMPGROUNDS.COM TO REGISTER FOR YOUR CHANCE TO WIN

NORTH WOODS	Listing Page	Total Sites	See Ad Page
Arbor Vitae Campground, Arbor Vitae	13	109	
Buckatobon Lodge & Lighthouse Inn, Conover	13	61	
Chain O Lakes Campground, Eagle River	13	193	
Christian's Campground, Pelican Lake	14	25	
Diamond Lake Campground & Trout Farm, LLC, Porterfield	15	71	
Great Northern Campground, Gleason	13	53	
Heaven's Up North Family Campground, Lakewood	14	116	
Hiles Pine Lake Campground, Hiles	14	80	
Hi-Pines Eagle River Campground, Eagle River	13	150	
Indian Shores, Woodruff	15	182	15
Keyes Lake Campground, Florence	13	37	
Lake George Campsite, Rhinelander	15	37	
Lynn Ann's Campground, St. Germain	15	90	
Maple Heights Campground, Lakewood	14	115	
McCaslin Mountain Campground, Silver Cliff	15	64	
Patricia Lake Campground, Minocqua	14	100	14
Pelican Lake Campground, Pelican Lake	14	100	
Peshtigo River Campground, LLC, Crivitz	13	112	
Silver Cliff Camp, Silver Cliff	15	40	
Spur of the Moment Ranch, Mountain	14	5	
Terrace View Campsites, Tomahawk	15	42	
Weaver's Resort & Campground, Pelican Lake	14	47	

ARBOR VITAE

ARBOR VITAE CAMPGROUND, 10545 Big Arbor Vitae Drive, Arbor Vitae 54568, 715-356-5146, www.arborvitaecampground.com,

Email: avc@arborvitaecampground.com, Season: 5/1-10/15, Owner/Manager: Don Allen & Mary Watson, Driving Directions: From Minocqua, on Hwy 51, North to Hwy 70 East, 1 1/2 miles to Big Arbor Vitae Dr., 1/2 mile to campground, 2018 Rate Range cabin weekly rate \$488.00

Shaded and open sites.

Limited Accessibility for people with disabilities. Please call for specifics.

Sites and Services: 109 Total Sites, 22 Full Hookups, 6 Water/Elec Hookups, 12 Elec Only Hookups, 10 Pull Throughs, 62 Seasonal Sites, 47 Overnight Sites, Dump station, Free showers, Offsite storage, Groceries, WIFI/Hot Spots, Wood for sale, Credit cards accepted Recreation: Playground, Fishing, Bait, Boat launch, Fish cleaning house, Trails, Lake, Swimming Pier, Water sking, Jet skiing

To Rent: Sleeping cabins, Rentals w/bathroom, Motorized watercraft, Non-motorized watercraft, Aquacycle, Winter cabins available

Nearby: Lakes, Restaurant/Bar, Trails, Shopping Restrictions: Quiet Time: 11:00 PM to 8:00 AM GPS Coordinates: N45°55′03.4" W089°39′23.4"

CONOVER

BUCKATABON LODGE & LIGHTHOUSE INN, 5630 Rush Rd., Conover 54519, 715-479-4660, www.buckatabon.com, Email: info@buckatabon.com, Season: 5/1 to 10/31, Owner/Manager: The Boehm Family, Driving Directions: from Hwy 45 N to Hwy K, W to East Buckatabon Rd, to Rush Rd, 2018 Rate Range \$25.00 - \$30.00

WACO Satisfaction Guarantee - Shaded and Open Sites

Limited Accessibility for people with disabilities. Please call for specifics.

Sites and Services: 61 Total Sites, 51 Full Hookups, 10 Water/Elec Hookups, 2 Pull Throughs, 51 Seasonal Sites, 10 Overnight Sites, Free showers, Restaurant/bar, WIFI/ Hot Spots, Wood for sale

Recreation: Swimming beach, Playground, Game room, Fishing, Bait, Boat launch, Fish cleaning house, ATV trails, Bike trails

To Rent: Housekeeping rentals, Motorized watercraft, Non-motorized watercraft, Pontoon boat, Boats, Motors

Nearby: Shopping, golfing, horseback riding

Restrictions: Reservations Required, Quiet Time: 11 PM - 7 AM

CRIVITZ

PESHTIGO RIVER CAMPGROUND, LLC, W7948 Airport Rd, Crivitz, 54114 715-854-2986, www.peshtigorivercampground.com, Email: info@peshtigorivercampground.com, Season: 5/1 to 10/15, Owner/Manager: John, Gloria & Chad Wocelka, Driving Directions: 2 miles South of Crivitz on Hwy 141 and Airport Road, 2018 Rate Range \$24.00 - \$39.00

WACO Satisfaction Guarantee - Shaded and Open sites

Limited Accessibility for people with disabilities. Please call for specifics.

Sites and Services: 112 Total Sites, 13 Full Hookups, 13 Pull Throughs, 38 Seasonal Sites, Dump station, Free showers, Laundry, Snack bar, WIFI/Hot Spots, Wood for sale, Credit cards accepted

Recreation: Swimming beach, Playground, Pavilion/rec hall, Game room, Fishing, Planned activities

To Rent: Sleeping cabins, Tubes, Canoe rentals and Tubing Nearby: Golf courses, Sand beaches, Lake fishing Restrictions: Quiet Time: 10:00 PM, No fireworks

EAGLE RIVER

CHAIN O LAKES CAMPGROUND, 3165 Campground Rd, Eagle River, 54521 715-479-6708, www.colcamp.com, Email: camp@colcamp.com, Season: 5/1 to 10/6, Owner/Manager: Mike Tinstman, Driving Directions: from Eagle River, 70 E 4 miles to E Cranberry Lake Rd, go South, 2018 Rate Range \$29 - \$34

WACO Satisfaction Guarantee - Mostly wooded, many activities Limited Accessibility for people with disabilities. Please call for specifics.

Sites and Services: 193 Total Sites, 193 Water/Elec Hookups, 171 Pull Throughs, 150 Seasonal Sites, 43 Overnight Sites, Dump station, Free showers, Offsite storage, LP gas, Groceries, Laundry, WIFI/Hot Spots, Wood for sale, Credit cards accepted Recreation: Swimming pool, Playground, Pavilion/rec hall, Game room, Fishing, Bait, Boat launch, Fish cleaning house, Campground on the Eagle River chain of lakes

To Rent: Sleeping cabins, Rentals w/bathroom, Rentals w/kitchenette, Motorized watercraft

Nearby: Nicolet National Forest, flea market, antique stores

Restrictions: Quiet Time: 10 PM - 8 AM GPS Coordinates: N45° 54.872′ W089° 08.578′

HI-PINES EAGLE RIVER CAMPGROUND, 1919 Hwy 45 N., Eagle River, 54521, **715-479-9124**, Fax: 715-477-0703, www.hipines.net, Email: reservations@ hipines.net, Season: 5/1 to 10/15, Owner/Manager: Karen, Driving Directions: 1 mile N of Eagle River on Hwy 45, 2018 Rate Range \$26 - \$43

WACO Satisfaction Guarantee - Entire Campground-Handicap Accessible Sites and Services: 150 Total Sites, 40 Full Hookups, 84 Water/Elec Hookups, 56 Pull Throughs, 50 Seasonal Sites, 100 Overnight Sites, Dump station, Free showers, Groceries, Laundry, Snack bar, WIFI/Hot Spots, Wood for sale, Credit cards accepted Recreation: Swimming beach, Pond, Playground, Pavilion/rec hall, Wagon rides, Jumping pillow, Snowmobile trails, Planned activities, Dog park, Volleyball, Waterpark, Kayaks & Paddleboards

To Rent: Sleeping cabins, Rentals w/bathroom, Rentals w/kitchenette

Nearby: Boat launch, boat rental, horse back riding Restrictions: Quiet Time: 11:00 PM - 7:00 AM GPS Coordinates: Lat: 45°945122 Long: 89°248724

FLORENCE

KEYES LAKE CAMPGROUND, N4918 Hwy 101, Florence, 54121, 715-528-4907, www.keyeslakecampground.com,

Email: keyeslakecampground@yahoo.com, Season: Year Round, Owner/Manager: Dave Braun and Cindy Laux, Driving Directions: 3 1/2 miles south of Florence on State Hwy 101, 2018 Rate Range \$29-\$32, includes (2) BOGO FREE-18 hole mini golf passes with each site

WACO Satisfaction Guarantee - Rustic mostly wooded, family centered Sites and Services: 37 Total Sites, 35 Water/Elec Hookups, 22 Seasonal Sites, Dump station, Free showers, Offsite storage, LP gas, Groceries, Laundry, WIFI/Hot Spots, Wood for sale, Credit cards accepted

Recreation: Swimming beach, Playground, Fishing, Bait, Boat launch, Fish cleaning house, Trails, ATV trails, Snowmobile trails, County Park - boat launch, disc golf, hiking, biking, Keyes Peak Ski Hill, 1000+ ATV Trails, Mini Golf

To Rent: Sleeping cabins, Non-motorized watercraft, Tubes RV, Kayaks, 2 sleeping

Nearby: 5 casinos, Waterfalls, Visitor Center, Mine tours, restaurants/bar Restrictions: Reservations Required, Quiet Time: 10 PM to 8 AM

GREAT NORTHERN CAMPGROUND, N6146 County Highway H, Gleason, 54435, **715-623-2267,** Fax: 715-623-2267, www.greatnortherncampground.com, Email: greatnortherncampground@gmail.com, Season: May - October, Owner/Manager: Bree and Chad Theilman, Driving Directions: 16 miles NW of Antigo, 2018 Rate Range \$20.00 - \$30.00

WACO Satisfaction Guarantee - clean, friendly, organized, relaxing Sites and Services: 53 Total Sites, 38 Water/Elec Hookups, 15 Elec Only Hookups, Dump station, Pay showers, Public phone, Wood for sale, Credit cards accepted Recreation: Swimming beach, Pond, Playground, ATV trails, Sand Volleyball, Walking trails, Dog run area

Nearby: Held's Bar, X to C Golf Course & Supper Club, Merry's Berries

Restrictions: Quiet Time: 11PM to Daylight





Family Campground for Tents, PopUps & RVs!

We invite you to come camping, to relax and enjoy the beauties of Wisconsin's North Country; the woods, the water, and the wildlife in beautiful Minocqua, WI.

QUALITY CAMPING

Large, shaded sites · Rain shelter · Hot showers · Laundromat Sanitary dump station · Water/Electric/CATV hookups · Sewer hookups Seasonal Sites available · Wood, Ice & Snacks · WI-FI and LP Gas

RECREATION

Basketball Court • Fitness Room • Shuffleboard • Horseshoes • Fishing Playground • Beach • Rowboat

NEARBY

Bearskin Biking Trail · Golf 9 & 18 Holes · Wildlife Park · Horseback Riding Lumberjack Show · Variety of Restaurants · Art, Craft & Gift Shops · Casino

8508 Camp Pinemere Road • Minocqua, WI 54548 • 715-356-3198 info@patricialakecampground.com

HILES

HILES PINE LAKE CAMPGROUND, 8896 W. Pine Lake Rd., Hiles, 54511, **715-649-3319, www.campingpinelake.com,** Email: hplcamp@frontiernet.net, Season: Closed Dec 1 Open May 1 (limited), Owner/Manager: Joan & Bill Ferris, Driving Directions: from Jct Hwy 8 & 32 in Crandon, go N on 32 approx 14 miles to West Pine Lake Rd, turn left, go W 1/2 mile To Tee, Turn left 1/2 mile S, 2018 Rate Range \$22 - \$32

WACO Satisfaction Guarantee - Lakeside, excellent fishing

Limited Accessibility for people with disabilities. Please call for specifics.

Sites and Services: 80 Total Sites, 21 Water/Elec Hookups, 7 Elec Only Hookups, 50 Seasonal Sites, Dump station, Free showers, Offsite storage, Groceries, WIFI/Hot Spots, Wood for sale

Recreation: Playground, Game room, Fishing, Boat launch, Fish cleaning house, Trails, ATV trails, Children's Swimming Beach, Volleyball, Basketball, Horseshoes

To Rent: Rentals w/kitchenette, Motorized watercraft, Non-motorized watercraft, Mobile home, RV's, Boats, Motors & Paddle boats

Nearby: Casinos, Golf, ATV trails accessible

Restrictions: Quiet Time: 11:00 PM until 8:00 AM, Pets must be leashed at all times

LAKEWOOD

HEAVEN'S UP NORTH FAMILY CAMPGROUND, 18344 Lake John Road,

Lakewood, 54138, 715-276-6556, www.heavensupnorth.com,

Email: heavnsupno@centurytel.net, Season: full 5-15-10/15 limited 10/15-5/15, Owner/Manager: Mike & Chrissi Calarco, Driving Directions: from Hwy 32 in Lakewood, go 2 miles East on Cty Rd F, go North 3 miles on Lake John Rd, 2018 Rate Range \$30 - \$35

Beautiful Wooded Sites

Sites and Services: 116 Total Sites, 112 Water/Elec Hookups, 4 Elec Only Hookups, 6 Pull Throughs, 85 Seasonal Sites, 31 Overnight Sites, Dump station, Pay showers, Offsite storage, Laundry, WIFI/Hot Spots, Wood for sale, Credit cards accepted

Recreation: Swimming pool, Playground, Game room, Snowmobile trails, Themed weekends, ATV access from Campground

To Rent: Sleeping cabins

Nearby: Nicolet National Forest, Northern Lights Bingo & Casino, River Rafting **Restrictions:** Reservations Required, Quiet Time: 10 PM - 8 AM

MAPLE HEIGHTS CAMPGROUND, 16091 Chain Lake Rd, PO Box 130,

Lakewood, 54138, 715-276-6441, www.mapleheightscampground.com,

Season: 5/1 to 10/31, Owner/Manager: James, Elizabeth, Bernie, Jackie, & Phil Reed, Driving Directions: from Green Bay, 70 miles North on Hwy 32,

2018 Rate Range \$25.00 - \$38.00

WACO Satisfaction Guarantee - Huge, wooded pull-thru sites

Limited Accessibility for people with disabilities. Please call for specifics.

Sites and Services: 115 Total Sites, 92 Water/Elec Hookups, 11 Elec Only Hookups, 78 Pull Throughs, 84 Seasonal Sites, 31 Overnight Sites, Dump station, Free showers, Offsite storage, LP gas, Groceries, Laundry, Snack bar, WIFI/Hot Spots, Wood for sale, Credit cards accepted

Recreation: Swimming pool, Playground, Pavilion/rec hall, Game room, Outdoor movies, Fishing, Trails, ATV trails, Snowmobile trails, Themed weekends, Planned activities, Ping pong, Ladder golf, Bean bags

To Rent: Pedal carts

Nearby: River rafting, Casino gambling, ATV trails

Restrictions: Quiet Time: 10 PM - 7:30 AM, 3 day Min on Holidays & Craft Show

Weekend

GPS Coordinates: Lat: 45.305861 Long: 88.5593729

MINOCQUA

PATRICIA LAKE CAMPGROUND & RV PARK,

8508 Camp Pinemere Rd, Minocqua, 54548, **715-356-3198**, Fax: 715-358-3149, **www.patricialakecampground.com**, Email: Info@patricialakecampground.com, Season: 5/1-10/15, Owner/Manager: David & Joy Taber, Driving Directions: from Hwy 51 N to left 70W, 2 1/2 miles to Camp Pinemere Rd left 1/2 mile to sign, 2018 Rate Range \$25 - \$38

Lakeside, Wooded, Grassy

Sites and Services: 100 Total Sites, 88 Full Hookups, 8 Water/Elec Hookups, 4 Water Only Hookups, 5 Pull Throughs, 68 Seasonal Sites, 32 Overnight Sites, Dump station, Pay showers, Offsite storage, LP gas, Groceries, Laundry, Cable/tv/hookup, WIFI/Hot Spots, Wood for sale, Credit cards accepted

Recreation: Swimming beach, Playground, Pavilion/rec hall, Fishing, Bait, Boat launch, Planned activities, Exercise Room

To Rent: Housekeeping rentals, Non-motorized watercraft

Nearby: Wildlife park, casino, golf

Restrictions: Quiet Time: 11 PM to 8 AM, Dogs - Limit 2 - No Aggressive dogs **GPS Coordinates:** Lat: 45.87697 Long: 89.75629 - See Ad This Page

MOUNTAIN

SPUR OF THE MOMENT RANCH, 14221 Helen Lane,

Mountain, 54149, **715-276-3726**, **800-644-8783**, Fax: 715-276-2946,

www.spurofthemomentranch.org, Email: annm@spurofthemomentranch.org, Seasons: Rustic and Campground May-October; Log Cabins and Bunkhouse Year-Round, Owner/Manager: Ann Maletzke, Driving Directions: From 32/64, turn on to Kingston Road to the end, left on Helen Lane.

National forest, Pond, Trails, Recreational area

Limited Accessibility for people with disabilities. Please call for specifics.

Sites and Services: 5 Total Sites, 5 Water/Elec Hookups, 5 Overnight Sites, Dump station, Free showers, WIFI/Hot Spots, Wood for sale

Recreation: Trails, ATV trails, Snowmobile trails, Horse encounters, Carriage rides, Horse camping, Snowmobiling, Cross country skiing, Snow shoeing, Horseback Riding Lessons

To Rent: Rentals with bathroom, kitchen, fireplaces. Campsites & Rustic Cabins **Restrictions:** Pet Friendly, Reservations Required, Quiet Time: 10pm-8am

PELICAN LAKE

CHRISTIAN'S CAMPGROUND, 472 Eagle Lake Rd, Pelican Lake, 54463, 715-487-5957, 715-490-1900, Fax: 715-487-5957, Email: pelicanlakecpgd@peoplepc.com, Season: May to October (weather permitting), Owner/Manager: Mike & Tammi Christian, Driving Directions: from US 45, Cty Rd B 1 mile to Cty Rd G, right 1.5 miles, left on Eagle Lake Rd, 2018 Rate Range Seasonal: \$1107.75 w/tax

WACO Satisfaction Guarantee - Musky Lake Fishing (Nearby) Limited Accessibility for people with disabilities. Please call for specifics.

Sites and Services: 25 Total Sites, 24 Full Hookups, 1 Water/Elec Hookups, Dump station, Pay showers, LP gas

Recreation: Pond, Playground, Pavilion/rec hall, Fishing, Trails, ATV trails

Nearby: Restaurants, casinos, wildlife park **Restrictions:** Reservations Required

PELICAN LAKE CAMPGROUND, 2060 Cty Rd Q, Pelican Lake, 54463,

715-487-4600, www.pelicanlakec.com, Email: pelicanlakecpgd@peoplepc.com, Season: 5/1 to 10/15, Owner/Manager: Karl & Kathy Kemp, Driving Directions: from Antigo Hwy 45 N to Pelican Lake, County Rd Q West 1 1/4 miles, 2018 Rate Range \$35.00

WACO Satisfaction Guarantee - Grassy, Shaded, Open Sites

Limited Accessibility for people with disabilities. Please call for specifics.

Sites and Services: 100 Total Sites, 80 Full Hookups, 20 Water/Elec Hookups, 75 Seasonal Sites, 25 Overnight Sites, Dump station, Pay showers, Laundry, Wood for sale Recreation: Swimming beach, Playground, Pavilion/rec hall, Game room, Fishing, Boat launch, ATV trails, Planned activities, Watermat, Volleyball, Shuffelboard, Horseshoes, Basketball, Wibit Water Toys

To Rent: Pedal carts, Wood and Ice for sale

Nearby: Casinos, golfing, ATV trails, dining

Restrictions: Quiet Time: 10:00 PM - 8:00 AM, 3 day minimum on holidays, No carry in firewood

GPS Coordinates: Lat: 45.51927 Long: 89.18437

WEAVER'S RESORT & CAMPGROUND, 1001 Weaver Rd., Pelican Lake, 54463, **715-487-5217, www.weaversresort.com,** Email: weaversresort@yahoo.com, Season: May - October, Owner/Manager: Jean Weaver-Sharon, Wendy & Rick Lowe, Driving Directions: 1 mile N of Pelican Lake on Hwy 45, left on Cty Q, follow Weaver signs 3 miles, 2018 Rate Range \$29.00 - \$39.00

WACO Satisfaction Guarantee - Lakeside - Wooded and Grassy

Limited Accessibility for people with disabilities. Please call for specifics.

Sites and Services: 47 Total Sites, 45 Full Hookups, 2 Water/Elec Hookups, 1 Pull Through, 37 Seasonal Sites, 10 Overnight Sites, Dump station, Free showers, Public phone, Wood for sale

Recreation: Swimming beach, Playground, Fishing, Boat launch, Fish cleaning house, ATV trails, Docking, Watermats, Horseshoes, Basketball

To Rent: Sleeping cabins, Rentals w/bathroom, Rentals w/kitchenette, Housekeeping rentals, Non-motorized watercraft, Rowboats, Canoes, Paddleboat

Nearby: Casino, Dining, Golf, ATV Trails

GPS Coordinates: Lat: 45.512572 Long: -89.204564

PORTERFIELD

2018 Rate Range \$35 to \$45

DIAMOND LAKE CAMPGROUND & TROUT FARM, LLC,

W5449 Loomis Road, Porterfield, 54159, 715-789-2113, Fax 715-789-2113, www.campdiamondlakewi.com, Email: diamondlakecamp@yahoo.com, Season: April 27 thru October 31, Owner/Manager: Joe & Jenn Zirbel, Driving Directions: from Green Bay: 41 N to 141 N to County Rd P, turn right to county W, turn left to Loomis road, turn right 3.6 miles to campground entrance

WACO Satisfaction Guarantee - Spacious, clean, family camping.

Limited Accessibility for people with disabilities. Please call for specifics.

Sites and Services: 71 Total Sites, 5 Full Hookups, 65 Water/Elec Hookups, 3 Pull Throughs, 37 Seasonal Sites, 31 Overnight Sites, Dump station, Pay showers, Groceries, Wood for sale, Credit cards accepted

Recreation: Swimming beach, Pond, Playground, Wagon rides, Fishing, Bait, ATV trails, Snowmobile trails, Themed weekends, Planned activities, Water Inflatables, Paddle Boat, Kayaking

To Rent: Rentals w/kitchenette, Non-motorized watercraft, 2 Cabins & 1 Yurt Nearby: Porterfield Country Festival, DeYoung's Family Zoo, Waterfalls Restrictions: Quiet Time: 11 PM, No pets & no smoking in cabins and yurts

RHINELANDER

LAKE GEORGE CAMPSITE, 4006 Bassett Road, Rhinelander, 54501, 715-362-6152, www.lakegeorgecampsite.com,

Email: mail@lakegeorgecampsite.com, Season: May to mid October, Owner/Manager: Carmen & Jesse Tank, Driving Directions: 5 miles East of Rhinelander on County P, 2018 Rate Range \$27-\$31

WACO Satisfaction Guarantee - 50+ Year of Quality Camping & Service!

Sites and Services: 37 Total Sites, 37 Water/Elec Hookups, 5 Pull Throughs, 21 Seasonal Sites, 16 Overnight Sites, Dump station, Pay showers, Snack bar, WIFI/Hot Spots, Wood for sale, ATM, Credit cards accepted

Recreation: Swimming beach, Playground, Game room, Fishing, Fish cleaning house, ATV trails, Full Liquor Bar

To Rent: Motorized watercraft, Non-motorized watercraft, Tubes, Knee Boards, Waterski's for rent

Nearby: Horseback riding, golf course, casinos Restrictions: Quiet Time: 10 PM - 8 AM GPS Coordinates: N 45° 36.140′W 089° 42.7′

SILVER CLIFF

McCASLIN MOUNTAIN CAMPGROUND, W15720 Co. Rd F, Silver Cliff, 54104, 715-757-3734, 715-757-2561, Fax: 715-757-3734,

www.mccaslinmountain.com, Email: info@mccaslinmountain.com, Season: Year Round, Owner/Manager: Edith Smith Michael & Barbara Smith, Driving Directions: from Lakewood, 10 miles on Co F, 2018 Rate Range \$20.00 - \$35.00

WACO Satisfaction Guarantee - Hiking, ATV trails, Fishing

Limited Accessibility for people with disabilities. Please call for specifics.

Sites and Services: 64 Total Sites, 35 Water/Elec Hookups, 28 Seasonal Sites, 35 Overnight Sites, Dump station, Pay showers, Offsite storage, LP gas, Groceries, Snack bar, Wood for sale, Credit cards accepted

Recreation: Playground, Game room, Trails, ATV trails, Mini-golf, Water Slide

To Rent: Rentals w/bathroom, Housekeeping rentals Nearby: Whitewater rafting, Excellent fishing, Waterfalls Tour

Restrictions: Quiet Time: 10:30 PM

GPS Coordinates: Lat: 45.37763 Long: 88.38856

SILVER CLIFF CAMP, W14301 Hwy C, Silver Cliff, 54104, 262-366-1376, www.silvercliffcamp.com, Email: dkazik@wi.rr.com, Season: May to October, Owner/Manager: John & Denise Kazik, Driving Directions: from Lakewood take Hwy F to Hwy C, into Silver Cliff township, 14 miles east of Lakewood, 24 miles west of Crivitz on Cty Rd C

All Wooded Seasonal Sites

Sites and Services: 40 Total Sites, 40 Seasonal Sites, Wood for sale, Credit cards

Recreation: Playground, Pavilion/rec hall, Game room, Trails, Planned activities, Horseshoe, Volleyball, Basketball, Nature Walking Trails

To Rent: Rentals w/kitchenette, 3 cabins Nearby: Whitewater rafting, fishing, ATV Trails

Restrictions: Quiet Time: 10 PM - 8 AM, No pets in cabins

INDIAN SHORES **RV RESORT**

- On Tomahawk Lake
- Camping, Cottages & RV Lots for Sale or Rent
 - RV Sales, Service, Parts & Accessories
 - New & Used Trailers & Park Models

Phone 715-356-5552 Hwy. 47 E. • P.O. Box 12 • Woodruff, WI 54568 www.indian-shores.com e-mail: info@indian-shores.com

ST. GERMAIN

LYNN ANN'S CAMPGROUND, 1597 South Shore Dr., St. Germain, 54558, 715-542-3456, www.lynnannscampground.com,

Email: lynnannscampground@gmail.com, Season: May to October, Owner/Manager: Mike & Heather Davidson, Driving Directions: from Hwy 51 N, take 70 E 8.5 miles, entrance on left, 2018 Rate Range \$37.00 - \$47.00

Beautiful clean family park.

Limited Accessibility for people with disabilities. Please call for specifics.

Sites and Services: 90 Total Sites, 10 Seasonal Sites, 80 Overnight Sites, Dump station, Pay showers, Offsite storage, LP gas, Groceries, Laundry, Public phone, Cable/ tv/hookup, WIFI/Hot Spots, Wood for sale, Credit cards accepted

Recreation: Swimming beach, Playground, Pavilion/rec hall, Game room, Fishing, Bait, Boat launch, Trails, ATV trails, Yogo, Paddleboarding, Live Music, Ice Cream,

To Rent: Housekeeping rentals, Motorized watercraft, Non-motorized watercraft, Tubes, Pedal carts, Bikes

Nearby: Casino, horseback riding, golf Restrictions: Ouiet Time: 10PM

TOMAHAWK

TERRACE VIEW CAMPSITES, W5220 Terrace View Rd., Tomahawk, 54487 715-453-8352, terraceviewcampsites.com, Email: tvcken@charter.net, Season: Spring-Deer Hunting, Owner/Manager: Ken & Lin Kenworthy, Driving Directions: Located 80 miles from UP, 75 miles from Ladysmith and 3 hours from Madison. Tomahawk: At the Crossroads of WI Northwoods - from the So. - US Hwy 51/39 N to Ext. #234 W onto Hwy 8, turn Left onto Wolff Rd, approx. 1/4 mile to campsite., 2018 Rate Range \$35.00/4 Passport America

Old fashioned camping in the woods on the lake

Limited Accessibility for people with disabilities. Please call for specifics. Sites and Services: 42 Total Sites, 42 Elec Only Hookups, 2 Pull Throughs, 20 Seasonal Sites, 22 Overnight Sites, Pay showers, Snack bar, WIFI/Hot Spots, Wood for sale Recreation: Swimming beach, Playgrounds, Pavilion/rec hall, Fishing, Boat launch,

To Rent: Boats, Kayak, Canoe, and Paddleboats

Nearby: Biking, Golf, Antique Stores

Restrictions: Pets allowed on leash, No credit cards, no 50 amp.

Game room, Badminton, Volleyball, Ping Pong, Pool Table

GPS Coordinates: 45.53661 N 89.68841 W

WOODRUFF

INDIAN SHORES RESORT, 7750 Indian Shores Rd, Woodruff, 54568, 715-356-5552, Fax: 715-356-1146, www.indian-shores.com, Email: info@indianshores.com, Season: 5/1-10/31, Owner/Manager: Richard and Janet Giebel, Driving Directions: 5 miles SE of Woodruff on Hwy 47, 2018 Rate Range \$49-\$79

WACO Satisfaction Guarantee - Mostly wooded, many activities

Limited Accessibility for people with disabilities. Please call for specifics. Sites and Services: 182 Total Sites, 170 Full Hookups, 12 Water/Elec Hookups, 14 Pull Throughs, 130 Seasonal Sites, 133 Overnight Sites, Dump station, Free showers,

Offsite storage, LP gas, Groceries, Laundry, Cable/tv/hookup, Restaurant/bar, Snack bar, WIFI/Hot Spots, Worship service, Wood for sale, Credit cards accepted Recreation: Swimming pool, Swimming beach, Playground, Pavilion/rec hall, Game

room, Fishing, Bait, Boat launch, Fish cleaning house, Snowmobile trails, Planned activities, Mini-golf, Shuffle board, Tennis, Volleyball, Basket ball, Horse shoe pit To Rent: Housekeeping rentals, Motorized watercraft, Non-motorized watercraft,

Tubes, Pop-up trailers **Nearby:** Golf course, water sports, shopping

Restrictions: Quiet Time: 10:30 PM - 8:00 AM

GPS Coordinates: Long: N 45° 50.754 Lat: W 89° 38.356- See Ad This Page

Welcome W... GENTRAL WISCONSIN RIVER COUNTRY

	Listing Page	Total Sites	See Ad Page
Al's Fox Hill RV Park and Campground, Baraboo	16	100	31
American Resort & Campground, Wisconsin Dells	29	74	31
Arrowhead Resort Campground, Wisconsin Dells	29	342	31/47
Baraboo Hills Campground, Baraboo	20	159	31/IB/B
Bonanza Camping Resort, Wisconsin Dells	29	200	31
Buffalo Lake Camping Resort, Montello	22	110	
Chapparal Campground, Wonewoc	30	101	
Coon's Deep Lake Campground LLC, Oxford	26	62	
Cozy-Inn Motel & Year Round RV Park, Wisconsin Rapids	30	17	
Crooked River Campground, Montello	22	152	64/IB
Crystal Lake RV Resort, Lodi	20	400	64/IB
Deer Trail Park Campground, Nekoosa	26	132	
Dell Boo Family Campground, Baraboo	29	151	IF/31
Dells Timberland Camping Resort, Wisconsin Dells	29	154	31
Duck Creek Campground, Pardeeville	26	133	25
Edge 'O Dells Camping & RV Resort, Wisconsin Dells	29	75	
Glacier Valley, Cambria	20	98	25/64/IB
Ho-chunk RV Resort & Campground, Lyndon Station	22	222	5/31
Holiday Shores Campground, Wisconsin Dells	29	500	31
Homegrounds RV Park, Nekoosa	26	129	
In The Pines Seasonal Camp Resort, Lyndon Station	22	160	
Indian Trails Campground, Pardeeville	26	333	24
Lake Arrowhead Campground, Montello	22	238	21/53
Lake Du Bay Shores Campground, Mosinee	26	170	25
Lake Wisconsin Campground, Poynette	27	142	

	Page	Sites	Page
Lakeside Campground, Montello	22	116	
Merry Mac's Campground, Merrimac	22	251	64/IB/B
Moonlite Trails Campground, LLC, Necedah	26	39	
Oasis Campground & Waterpark, Hancock	20	166	64/IB
Pineland Camping Park, Arkdale	16	198	18/19/64/IB
Pride of America Camping Resort, Pardeeville	26	399	1
River Bay Premier Camping Resort, LLC, Wisconsin Dells	30	280	28/31
River's Edge Campground, Stevens Point	29	265	64/IB
Sherwood Forest Camping & R.V. Park, Wisconsin Dells	30	185	31
Silver Springs Campsites, Inc, Rio	29	300	30
Sky High Camping Resort, Portage	27	245	27
Sleepy Dragon Campground, Rio	27	135	
Smokey Hollow Campground, LLC, Lodi	20	290	64/IB/B
Stand Rock Campground, Wisconsin Dells	30	275	
St. Joseph Resort, Necedah	26	40	
Summer Hideaway RV Campground Resort, Necedah	26	269	
The Oaks At Rustic Ridge, Friendship	20	27	20
The Reel Inn RV Campground & Log Lodge, Necedah	26	25	
Vista Royalle Campground, Bancroft	16	300	17
Wilderness Campgrounds, Montello	22	405	23
Willow Mill Campsite, LLC, Rio	29	220	30
Wisconsin Dells KOA, Wisconsin Dells	30	131	31
Yogi Bear's Jellystone Park Camp-Resort-Wisconsin, Wisconsin Dells	30	253	31
Yukon Trails Camping, Lyndon Station	22	240	31/47

Listing | Total | See Ad

◆AD PAGE KEY: IF=Inside Front Cover IB=Inside Back Cover B=Back Cover

ARKDALE

PINELAND CAMPING PARK, 916 Hwy 13, Arkdale, 54613,

608-564-7818, Fax: 608-564-3095, www.pinelandcamping.com,

Email: jerry@pinelandcamping.com, Owner/Manager: Gerald & Valerie Kook, Driving Directions: 35 miles N of WI Dells on Hwy 13, 2018 Rate Range \$41-\$150

WACO Satisfaction Guarantee - Located on ATV Trails

Sites and Services: 198 Total Sites, 13 Full Hookups, 198 Water/Elec Hookups, 6 Pull Throughs, 126 Seasonal Sites, 72 Overnight Sites, Dump station, Pay showers, LP gas, Groceries, Laundry, Restaurant/bar, Snack bar, WIFI/Hot Spots, Wood for sale, ATM Credit cards accepted

Recreation: Swimming pool, Playground, Pavilion/rec hall, Game room, Wagon rides, Jumping pillow, Outdoor movies, Amusement rides, Space ball, ATV trails, Snowmobile trails, Themed weekends, Planned activities, World's Largest Inflatable, Waterslide, Mining, Safari Bikes, Wipe out zone, Mini golf

To Rent: Rentals w/bathroom, Golf carts, 3 Sleeping cabins and 9 Campers

Restrictions: Quiet Time: 11 PM to 8 AM - See Ad Page 18, 19, 64 & IBC

BANCROFT

VISTA ROYALLE CAMPGROUND, 8025 Isherwood Rd., Bancroft, 54921 715-335-6860, Fax: 715-335-6631, www.vistaroyalle.com, Season: 4/15-10/15, Owner/Manager: Scott Kollock, Driving Directions: 16 miles S of Stevens Point, off Hwy 39/51, exit 143, 1/2 mile E on Co. W, 1 mile N on Isherwood Rd, 2018 Rate Range \$28 - \$45

WACO Satisfaction Guarantee - Shaded and open sites

Limited Accessibility for people with disabilities. Please call for specifics.

Sites and Services: 300 Total Sites, 200 Full Hookups, 100 Water/Elec Hookups, 25 Pull Throughs, 150 Seasonal Sites, 150 Overnight Sites, Dump station, Free showers, Offsite storage, LP gas, Laundry, Public phone, Snack bar, WIFI/Hot Spots, Wood for sale, Credit cards accepted

Recreation: Swimming beach, Pond, Playground, Pavilion/rec hall, Game room, Jumping pillow, Fishing, Bait, Themed weekends, Planned activities, Cold River Mining

To Rent: Rentals w/bathroom, Rentals w/kitchenette, Rentals ADA compliant, Golf carts, Deluxe cabins

Nearby: Golf courses, Green Circle, Wisconsin River
Restrictions: Quiet Time: 11:00pm - See Ad Page 17
Additional Reference Listing in Stevens Point Page 29

BARABOO

DELL BOO FAMILY CAMPGROUND - See listing page 29

AL'S FOX HILL RV PARK AND CAMPGROUND, E11371 N Reedsburg Rd, Baraboo, 53913, **608-356-5890, 888-236-9445**, Fax: 608-355-0720,

www.foxhillrvpark.com, Email: foxhill@foxhillrvpark.com, Season: 4/25 - 10/13 Owner/Manager: Jim Tracy/Helen Gudlewski, Driving Directions: Fox Hill RV Park & Campground is located less than 5 minutes from I-90/I-94. From I-90/94, exit #92,(Route 12) East towards Baraboo. Proceed 2 miles on Route 12 to exit 214 (N. Reedsburg Rd.) At the bottom of the exit, proceed 3/4 way around the turn circle and head east on N Reedsburg Rd. about 1.5 miles. The camp entrance is on the right side of the road just after Fox Hill Rd. 2018 Rate Range \$34 - \$51

WACO Satisfaction Guarantee - Quiet wooded oasis

 $\label{lem:limited} \textit{Limited Accessibility for people with disabilities. Please call for specifics.}$

Sites and Services: 100 Total Sites, 56 Full Hookups, 34 Water/Elec Hookups, 25 Pull Throughs, 12 Seasonal Sites, 88 Overnight Sites, Dump station, Free showers, LP gas Laundry, Public phone, Snack bar, WIFI/Hot Spots, Wood for sale, ATM, Credit cards accepted

Recreation: Swimming pool, Playground, Pavilion/rec hall, Game room, Wagon rides, Outdoor movies, Themed weekends, Planned activities, Disc Golf Course, Pet Playground, Giant chess/checkers

To Rent: Sleeping cabins, Rentals w/bathroom, Rentals w/kitchenette, Pedal carts, Golf Course next door

Nearby: Ho-Chunk Casino, Mirror Lake, Wisconsin Dells Attractions **Restrictions:** Quiet Time: 11:00 PM- 7:00 AM, No pets in cabins **GPS Coordinates:** Lat: 43°5320 Long: 89°7550 - See Ad Page 31



Full refund to any camper requesting a refund on campsite fees and leaving within one hour of check-in. Guarantee applies to campsite fees only and is not valid on holidays or holiday weekends.



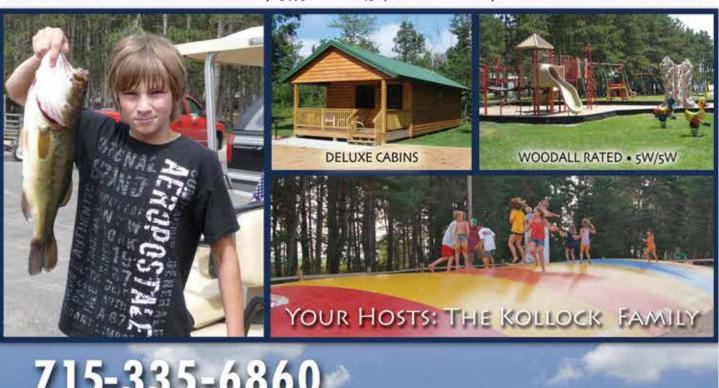
FOR THE ENTIRE FAMILY!

brating 40+ Years

Vista Royalle MPGROUN

8025 Isherwood Road • Bancroft, WI 54921

16 Miles South of Stevens Point off Hwy. 39/51 - Exit 143 1/2 Mile East Hwy. W thru Bancroft - 1 Mile North



715-335-6860

Swimming Beach • Basketball • Horseshoes • Volleyball • Mini Golf Camp Store • Shuffleboard • Snack Shack • Recreation Hall • Sheltered Pavillion Fishing • FREE Jumping Pillow • Scheduled Activities

ALL PRICES INCLUDE USE OF ALL AMENITIES!



www.VistaRoyalle.com



Where The Experience Matters!









The World's Largest Freestanding Inflatable Water Slide!

www.pinelandcamping.com



608-564-7818

 $\boldsymbol{email: reservations@pineland camping.com}$

Online Reservations!



"It's All About The Stuff!"





BARABOO HILLS CAMPGROUND, E10545 Terrytown Road, Baraboo, 53913, **608-356-8505**, Fax: 608-356-5081, **www.baraboohillscampground.com,** Email: camp@baraboohillscampground.com, Season: 4/15 to 10/16 Owner/Manager: Laurie & Greg Adams, Driving Directions: from I-90/94, exit #92, 6 miles E Hwy 12, W on Terrytown Rd or+ exit off #106, go W on Hwy 33 to Baraboo, Right on Hwy 12 to Terrytown Rd, turn, left on Terrytown Rd 1.5 mi, 2018 Rate Range \$35.00 - \$158.00

WACO Satisfaction Guarantee - Wisconsin's Best Family Camping

Sites and Services: 159 Total Sites, 17 Full Hookups, 86 Water/Elec Hookups, 6 Pull Throughs, 54 Seasonal Sites, 50 Overnight Sites, Dump station, Free showers, Groceries, Laundry, Snack bar, WIFI/Hot Spots, Wood for sale, ATM, Credit cards accepted

Recreation: Swimming pool, Swimming beach, Playground, Pavilion/rec hall, Game room, Wagon rides, Jumping pillow, Outdoor movies, Space ball, Skate park, Themed weekends, Planned activities, Mini Golf

To Rent: Sleeping cabins, Rentals w/bathroom, Rentals w/kitchenette, Pedal carts, Golf carts, Yurt

Nearby: WI Dells, Devil's Lake, Circus World

Restrictions: Reservations Required, Quiet Time: 11 PM - 7AM,

No pets/Smoking in rentals

GPS Coordinates: 43°495153 -89°795777 - See Ad Pages 31, 64, IBC & BC

CAMBRIA

GLACIER VALLEY CAMPGROUND, N8129 Larson Rd, Cambria, 53923, **920-348-5488**, www.glaciervalleycampground.com,

Email: info@glaciervalleycampground.com, Season: 4/1-12/1, Owner/Manager: Richard Chandler & Diane Thomson, Driving Directions: take route 33 West from Cambria to Larson Rd (approx 5 miles),

2018 Rate Range \$28.00 - \$58.00/night, Cabin \$128.00/night

WACO Satisfaction Guarantee - Family Oriented, Wooded, Quiet

Sites and Services: 98 Total Sites, 92 Water/Elec Hookups, 7 Pull Throughs, 43 Seasonal Sites, 49 Overnight Sites, Dump station, Free showers, Offsite storage, Groceries, Wood for sale, Credit cards accepted

Recreation: Swimming beach, Pond, Playground, Pavilion/rec hall, Outdoor movies, Trails, Themed weekends, Planned activities, Disc Golf Course (9 Holes)

To Rent: Sleeping cabins

Nearby: Wisconsin Dells, Amish Shops, Golf

Restrictions: Quiet Time: 10:00pm-8:00am/11:00pm Weekends, Pets on Leash GPS Coordinates: 43.573554 -89.189968 - See Ad Pages 25, 64 & IBC

FRIENDSHIP

THE OAKS AT RUSTIC RIDGE, 2230 Blackhawk St., Friendship, 53934,

608-547-6620, Fax: 608-339-6300, www.theoaksatrusticridge.com,

Email: carlson339@hotmail.com, Season: 5/1 to 10/31, Owner/Manager: Rick & Brianna Carlson, Driving Directions: 190/94 exit 69, East on Hwy 82 to Hwy Z, left on Hwy Z (12 miles) left on Dover Dr., right on Blackhawk St.,

2018 Rate Range \$1700 - \$2100

Seasonal RV Resort

Sites and Services: 27 Total Sites, 27 Water/Elec Hookups, 27 Seasonal Sites, Restaurant/bar, ATM, Credit cards accepted

Recreation: Swimming beach, Fishing, Boat launch, ATV trails, Snowmobile trails, Outdoor Beach Bar

GPS Coordinates: N 43*55.955, W89*56.776 - See Ad This Page

HANCOCK

OASIS CAMPGROUND & WATERPARK, N4398 Elizabeth Lane, Hancock, 54943, **715-249-3322**, Email: oasishancock@yahoo.com, Season: 4/28 to 10/15, Owner/Manager: Jamie Coetzee, Driving Directions: from Exit 131 off I-39/Hwy 51 (Hancock Exit) on County Rd V, 1/8 mile west, first right turn on Elizabeth Lane, 2018 Rate Range \$30 - \$175

WACO Satisfaction Guarantee - Pull-through 80 - 100ft long

Sites and Services: 166 Total Sites, 147 Full Hookups, 9 Water/Elec Hookups, 98 Pull Throughs, 73 Seasonal Sites, Dump station, Free showers, LP gas, Groceries, Laundry, Restaurant/bar, Snack bar, WIFI/Hot Spots, Wood for sale, ATM, Credit cards accepted

Recreation: Swimming pool, Swimming beach, Pond, Playground, Rec hall, Jumping pillow, Outdoor movies, ATV trails, Snowmobile trails, Themed weekends, Planned activities, Wibit Inflatable WaterPark, Dog Park

To Rent: Sleeping cabins, Rentals w/bathroom, Rentals w/kitchenette, Pedal carts, Golf carts, Day Pass

Nearby: Green Circle Bike/Hiking Trail, Rock Formations, the Annual EAA Fly

Restrictions: Quiet Time: 11:00PM - 8:00AM

GPS Coordinates: N44.136176, W89.535963 - See Ad Pages 64 & IBC

LOD

CRYSTAL LAKE RV RESORT, N 550 Gannon Rd, Lodi, 53555, 608-592-5607 www.crystallakewicamping.com, Email: info@crystallakewicamping.com, Season: Mid April-Mid Oct Owner/Manager: Steve Bodensthatz, Driving Directions: from I-90 N of Madison take exit 119 West (Lodi/Arlington-Hwy 60), go W 12 miles from Interstate off of Hwy 60, 2018 Rate Range \$35 - \$60

Olympic Pool, 700 Acre Lake

Limited Accessibility for people with disabilities. Please call for specifics.

Sites and Services: 400 Total Sites, 12 Pull Throughs, Dump station, Free showers, LP gas, Groceries, Laundry, Restaurant/bar, Snack bar, WIFI/Hot Spots, Wood for sale, ATM, Credit cards accepted

Recreation: Swimming pool, Swimming beach, Playground, Ball diamond, Pavilion/rec hall, Game room, Wagon rides, Jumping pillow, Outdoor movies, Skate park, Fishing, Bait, Boat launch, Snowmobile trails, Themed weekends, Movie Room **To Rent:** Sleeping cabins, Rentals w/bathroom, Rentals w/kitchenette, Rentals ADA compliant, Motorized watercraft, Tubes, Golf carts, Lakefront Mobile, Homes, Yurts

Nearby: Wollersheim Winery, Wisconsin Dells, Devil's Lake **Restrictions:** No smoking in rental units - Pets welcome at campsites but not al-

lowed in rentals - See Ad Pages 64 & IBC

SMOKEY HOLLOW CAMPGROUND, LLC, W9935 McGowan Road, Lodi 53555, **608-635-4806**, Fax: 608-635-4833, **www.smokeyhollowcampground.com,** Email: camp@smokeyhollowcampground.com, Season: 4/15-10/15 Owner/Manager: Bud Styer, Driving Directions: from East I-90/94 to exit #115 right on Cty CS 1 1/2 miles, from West I-90/94 exit 115, left on Cty CS 1 1/2 miles, left on County Rd J, 2018 Rate Range \$35.00 - \$70.00

WACO Satisfaction Guarantee - Mostly wooded many activities

Limited Accessibility for people with disabilities. Please call for specifics.

Sites and Services: 290 Total Sites, 290 Water/Elec Hookups, 12 Pull Throughs, 190 Seasonal Sites, 100 Overnight Sites, Dump station, Pay showers, LP gas, Groceries, Laundry, Public phone, Snack bar, WIFI/Hot Spots, Worship service, Wood for sale, ATM, Credit cards accepted

Recreation: Swimming beach, Pond, Playground, Pavilion/rec hall, Game room, Wagon rides, Jumping pillow, Outdoor movies, Amusement rides, Space ball, Skate park, Fish cleaning house, Trails, Themed weekends, Planned activities, Bocce court, Water Wars, Dunk Tank

To Rent: Sleeping cabins, Rentals w/bathroom, Rentals w/kitchenette, Pedal carts, Golf carts, Bikes, Cabins, Trailers, Park Model

Nearby: Wisconsin Dells, Lake Wisconsin, Devil's Lake

Restrictions: Reservations Required, Quiet Time: 11PM - 8AM, No pets in rental units See Ad Pages 64, IBC & BC



LYNDON STATION

HO-CHUNK RV RESORT & CAMPGROUND, N2884 28th Ave,

Lyndon Station, 53944, 608-666-2040, Email: Robert.Mudd@ho-chunk.com,

Owner/Manager: Robert Mudd

Sites and Services: 222 Total Sites - See Ad Pages 5 & 31

IN THE PINES SEASONAL CAMP RESORT, N1323 Cty Rd N,

Lyndon Station, 53944, 608-697-8341, www.inthepinescamp.com,

Email: inthepinesSeasonalcamp@gmail.com, Season: 4/15-10/15, Owner/Manager: Maria Yohn, Driving Directions: from 90/94 West to Exit 85. L on 12/16. 2 mi, turn right on 63rd St. 1/2 mi to stop. Turn L. 500 ft on Left

50x80 Sites, Full-Hook-up, Seasonal

Sites and Services: 160 Total Sites, 160 Full Hookups, 160 Water/Elec Hookups, 160 Elec Only Hookups, 160 Water Only Hookups, 160 Seasonal Sites, LP gas, Restaurant/bar, Wood for sale

Recreation: Swimming pool, Playground, Outdoor movies, Fish cleaning house,

Trails, ATV trails, Themed weekends, Planned activities **Restrictions:** Quiet Time: 10PM - 8AM, No overnights

YUKON TRAILS CAMPING & RV RESORT, N2330 Cty Rd HH,

Lyndon Station, 53944, 608-666-3261, Fax: 608-666-2152,

www.yukontrailscamping.com, Email: yukontrails@equitylifestyle.com, Season: 4/15-10/15, Owner/Manager: Ralph Kratochvil, Driving Directions: from I-90/94 exit 79, N on Cty Rd HH, 1/2 mile on right, Campsite prices vary

WACO Satisfaction Guarantee - Weekly events, Quiet, Family oriented *Limited Accessibility for people with disabilities. Please call for specifics.*

Sites and Services: 240 Total Sites, 63 Water/Elec Hookups, 10 Pull Throughs, 133

Sites and Services: 240 Total Sites, 63 Water/Elec Hookups, 10 Pull Throughs, 133 Seasonal Sites, 70 Overnight Sites, Dump station, Pay showers, Offsite storage, LP gas, Groceries, Restaurant, Snack bar, WIFI/Hot Spots, Wood for sale, Credit cards accepted

Recreation: Swimming pool, Pond, Playground, Pavilion, Game room, Wagon rides, Fishing, Trails, Themed weekends, Wilderness Train Ride, Putt Putt, Free outdoor movies, Corn hole arena, Frisbee golf, Fish Frys

To Rent: Sleeping cabins, Rentals w/bathroom, Rentals w/kitchenette, Housekeeping rentals, Park Models, Golf carts

Nearby: Wisconsin Dells, Ho Chunk Casino, Sparta/Elroy Bike Trail Restrictions: No smoking in rental units, No Pets in Park Models See Ad Pages 31, 46 & 47

MERRIMAC

MERRY MAC'S CAMPGROUND, E12995 Halweg Rd, Merrimac, 53561,

608-493-2367, Fax: 608-493-2361, www.merrymacscampground.com,

Email: camp@merrymacscampground.com, Season: April-October, Owner/Manager: Rob and Nichole Brinkmeier, Driving Directions: from I-90 exit 108A to 78 South Merrimac, 9 miles, right on DL to the end, left on 113 and 1/2 mile on right (2 miles south of Devil Lake), 2018 Rate Range \$35 - \$65

WACO Satisfaction Guarantee - Family Fun

Limited Accessibility for people with disabilities. Please call for specifics.

Sites and Services: 251 Total Sites, 251 Water/Elec Hookups, 8 Pull Throughs, 154 Seasonal Sites, 89 Overnight Sites, Dump station, Pay showers, LP gas, Groceries, Laundry, Snack bar, WIFI/Hot Spots, Wood for sale, ATM, Credit cards accepted Recreation: Swimming pool, Swimming beach, Pond, Playground, Pavilion/rec hall, Game room, Wagon rides, Jumping pillow, Outdoor movies, Space ball, Fishing, Bait, Trails, Themed weekends, Planned activities, Equipment may require VIP band purchase separately

To Rent: Sleeping cabins, Rentals w/bathroom, Rentals w/kitchenette, Pedal carts **Nearby:** Devil's Lake, Wisconsin Dells Attractions, Wollersheim Winery **Restrictions:** Reservations Required, Quiet Time: 11 PM -8 AM, Non Smoking/ No pets in Rental Units, Breed Restrictions - **See Ad Pages 64, IBC & BC**

MONTELLO

BUFFALO LAKE CAMPING RESORT, 555 Lake Ave, Montello, 53949 **608-297-2915,** Email: info@buffalolakecamping.com, Season: 4/15 to 10/15 Owner/ Manager: Linda & Gary Doudna, Driving Directions: from Hwy 23 & Cty C in Montello (at Fire Station) follow Cty C (Lake Ave) West 3/4 mile, to entrance at right, 2018 Rate Range \$35 - \$50, Rental units \$75 - \$135

WACO Satisfaction Guarantee - Family Friendly Camping

Limited Accessibility for people with disabilities. Please call for specifics.

Sites and Services: 110 Total Sites, 28 Full Hookups, 82 Water/Elec Hookups, 8 Pull Throughs, 65 Seasonal Sites, 45 Overnight Sites, Dump station, Free showers, LP, gas, Groceries, Laundry, Cable/tv/hookup, Snack bar, WIFI/Hot Spots, Wood for sale, Credit cards accepted

Recreation: Swimming pool, Playground, Pavilion/rec hall, Game room, Fishing, Bait, Boat launch, Fish cleaning house, Themed weekends, Planned activities, Horseshoes, Volleyball, Basketball, Canoes, Kayaks, ATV Route

To Rent: (1) Sleeping cabin, (4) Housekeeping rentals, Non-motorized watercraft, Pedal carts, Park Models

Nearby: Golf courses, flea markets, Amish community

Restrictions: Quiet Time: 11 PM - 7 AM, Pets allowed in designated rentals

CROOKED RIVER CAMPGROUND, W4054 11th Road, Montello, 53949 608-297-7307, www.crookedrivercampground.com,

Email: crookedrivercamp@yahoo.com, Owner/Manager: Jennifer Kaenel / Candy Hunter, Driving Directions: from I39 North to Hwy 23 East to Montello. Turn left on County Rd B, one mile to 11th Road-turn Right. 1 mile to Crooked River Campground, 2018 Rate Range \$25 - \$50

WACO Satisfaction Guarantee - Large Sites, Family Activities

Sites and Services: 152 Total Sites, 5 Full Hookups, 21 Water/Elec Hookups, 124 Seasonal Sites, 26 Overnight Sites, Dump station, Pay showers, Offsite storage, LP gas, Groceries, Snack bar, WIFI/Hot Spots, Wood for sale, ATM, Credit cards accepted Recreation: Swimming beach, Pond, Playground, Pavilion/rec hall, Game room, Wagon rides, Jumping pillow, Outdoor movies, Skate park, Fishing, Bait, Fish cleaning house, Trails, ATV trails, Snowmobile trails, Themed weekends, Planned activities, Snack Shack/Store, River Canoe Launch

To Rent: Rentals w/bathroom, Rentals w/kitchenette, Golf carts, Trailers with slide outs

Nearby: WI Dells, Flea Market, 10 fishing Lakes w/15 minutes **Restrictions:** Quiet Time: 10:30 PM - 8 AM - See Ad Pages 64 & IBC

LAKE ARROWHEAD CAMPGROUND, W781 Fox Ct, Montello, 53949

920-295-3000, 920-295-4001, www.lakearrowheadcampground.com,

Email: campingfun@lakearrowheadcampground.com, Season: 4/15 to 10/15 Owner/Manager: The Malsack Family, Driving Directions: from Montello-Hwy 23 to Cty Rd C, east 7 miles straight ahead on Fox Ct, from Princeton-Hwy 23 West to C - 6 miles, turn left on Fox Ct, 2018 Rate Range \$39.00 - \$68.00

WACO Satisfaction Guarantee - North shore of Lake Puckaway

Limited Accessibility for people with disabilities. Please call for specifics.

Sites and Services: 238 Total Sites, 184 Full Hookups, 54 Water/Elec Hookups, 8 Pull Throughs, 121 Seasonal Sites, 117 Overnight Sites, Dump station, Free showers, Offsite storage, LP gas, Groceries, Laundry, Snack bar, WIFI/Hot Spots, Wood for sale, Credit cards accepted

Recreation: Swimming pool, Swimming beach, Playground, Pavilion/rec hall, Game room, Jumping pillow, Outdoor movies, Fishing, Bait, Boat launch, Themed weekends, Planned activities, free wifi, 9x2 Mile Lake, Fishing Pond

To Rent: Rentals w/bathroom, Motorized watercraft, Non-motorized watercraft, Pedal carts, Golf carts, pontoon, kayak, canoe, fishing boats

Nearby: 5 Golf courses within 30 minutes, Princeton flea market, Wisconsin Dells 40 miles

Restrictions: Quiet Time: 11 PM - 7 AM

GPS Coordinates: Long: 43.770714 Lat: -89.201447 - See Ad Pages 21 & 53

LAKESIDE CAMPGROUND, N3510 E Tomahawk Tr, Montello, 53949, **920-295-3000,** Fax: 920-295-4001, **www.lakearrowheadcampground.com,** Email: campingfun@lakearrowheadcampground.com, Season: 4/15 to 10/15 Owner/ Manager: The Malsack Family, Driving Directions: from Montello- HWY 23 to Cty Rd C east 7 miles straight ahead on fox Ct. From Princeton - HWY 23 West to C, 6 miles left on Fox Ct

WACO Satisfaction Guarantee - North Shore of Lake Puckaway

Limited Accessibility for people with disabilities. Please call for specifics.

Sites and Services: 116 Total Sites, 116 Full Hookups, 116 Seasonal Sites, Free showers, Offsite storage, LP gas, Groceries, Laundry, WIFI/Hot Spots

Recreation: Swimming pool, Swimming beach, Playground, Pavilion/rec hall, Fishing, Bait, Boat launch, Themed weekends, Planned activities, Access to Lake Arrowhead campground's activities and facilities

Nearby: Amish Country, Princeton Flea Market, Wisconsin Dells 40 miles **Restrictions:** Quiet Time: 11PM - 7AM **GPS Coordinates:** 43.770714, -89.2014

WILDERNESS CAMPGROUND, N1499 State Rd 22, Montello, 53949, 608-297-2002, Fax: 608-297-2300, www.wildernesscampground.com, Email:

info@wildernesscampground.com, Season: Mid April-10/9, Owner/Manager: Robert & Melanie Weiss, Driving Directions: from Madison, take State Hwy 51 North to State Hwy 22, we are 12 miles North of Pardeeville on Hwy 22. From Princeton Hwy 23 west turn south on Hwy 22-7 miles south. From I 39 turn east onto Hwy 23 to Hwy 22 south 7 miles south on Hwy 22, 2018 Rate Range \$45.50-\$57.50, Rentals \$85.00-\$145.00

Wooded, Clean, Quiet, & Congenial

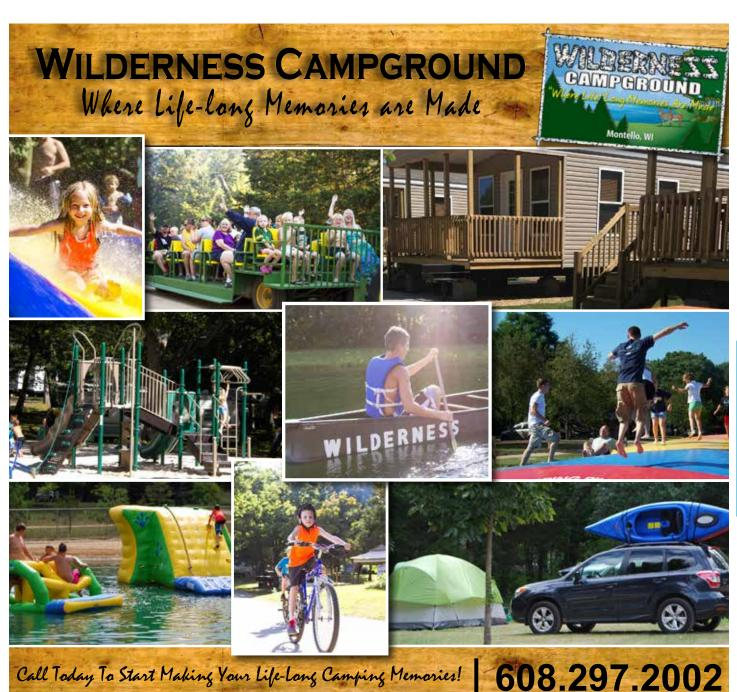
Limited Accessibility for people with disabilities. Please call for specifics. **Sites and Services:** 405 Total Sites, 213 Full Hookups, 192 Water/Elec Hookups, 68 Water Only Hookups, 229 Pull Throughs, 176 Seasonal Sites, 172 Overnight Sites, Dump station, Pay showers, Offsite storage, LP gas, Groceries, Laundry, Public phone, Restaurant/bar, Snack bar, WIFI/Hot Spots, Wood for sale, ATM, Credit cards accepted

Recreation: Swimming pool, Swimming beach, Pond, Playground, Ball diamond, Pavilion/rec hall, Game room, Wagon rides, Jumping pillow, Outdoor movies, Skate park, Fishing, Bait, Trails, Themed weekends, Planned activities, Lake Toys, Mini golf, Arts and Crafts. DJ and Karaoke

To Rent: Sleeping cabins, Rentals w/bathroom, Rentals w/kitchenette, Rentals ADA compliant, Non-motorized watercraft, Pedal carts, Kayaks, Canoes, Paddle Boat, Rowhoats

Nearby: Golf course, Restaurants, Flea markets

Restrictions: Quiet Time: 11 PM - 8 AM, No Smoking or pets in Rental units See Ad Page 23





- WATER & ELECTRIC / FULL HOOK-UP SITES
- RENTAL CABINS / COTTAGES
- CAMP STORE, SNACK BAR & ARCADE
- **CLEAN RESTROOMS / SHOWERS**
- LAUNDRY FACILITIES
- **SWIMMING POOL, LAKE & POND**
- SANDY BEACHES / INFLATABLE WATER TOYS
- **JUMPING PILLOW & LARGE ACTIVITY FIELD**
- **VOLLEYBALL & BASKETBALL COURTS**

- **HORSESHOES & SHUFFLEBOARD**
- **18 HOLE MINI GOLF**



- PEDAL KART RENTALS
- **PLANNED ACTIVITIES**
- **WAGON & BARREL TRAIN RIDES**
- DOG PARK / RUN
- FRIDAY NIGHT FISH FRY
- WIFI AVAILABLE AT OFFICE
- 18 HOLE DISC GOLF COURSE













(608) 297 - 2002 | N1499 State Hwy 22 | Montello, WI 53949



KIDS CAMP FREE!

Reserve Today! 608-429-3244

THE BEST CHILDHOOD MEMORIES ARE CREATED HERE!

EVERYTHING YOU NEED

- Two NEW Outdoor Pools!!
- Heated Indoor Pool
- Swimming Beach with Toys
- Two Bark Parks (big dog and small dog)
- 5 Miles of Hiking Trails
- Game Room
- 3 Volleyball Courts
- 4 Playgrounds
- Restaurant & Snack Bar
- Craft & Convenience Store

ACTIVITIES GALORE

- 18 Hole Mini-golf
- Fox River Paddling Trips
- Canoe, Rowboat, Kayak, and Pedal Boat Rentals
- Theme Weekends & Activities
- Fishing Lake (no license needed)
- Outdoor Movies
- Mountain Bike Trail, BMX
 Course and Bike Rentals

NO RV, NO PROBLEM

- Log Cabin Rentals
- Teardrop Camper Rentals
- Tipi Rentals



W6445 Haynes Road, Pardeeville, WI 53954 www.indiantrailscampground.com | 608-429-3244



LAKE DuBAY SHORES **CAMPGROUND**

Where the fun's at

Boating • Fishing • Swimming • Skiing Sites for Tents, Travel Trailers or RVs

- Water, Electric, Sewer
- Wooded, Grassy Campsites
- Grocery Store
- RV Parts/LP Gas
- Rec Hall / Game Room
- Planned Activity Schedule
- 3 Dump Stations
- Beach & Boat Launch
- Gift Shop Canoes/ Paddle Boats
- Lighted Pavilion
- Hiking Trails / Hay Rides

Open All Year • Seasonal Sites Available

1713 DuBay Drive, Mosinee, WI 54455

(715) 457-2484

www.dubayshores.com e-mail: camp@dubayshores.com



the Wisconsin River

Your Hosts: Dennis, Diane & Jon Stanek



MOSINEE

LAKE DU BAY SHORES CAMPGROUND, 1713 DuBay Drive, Mosinee, 54455, **715-457-2484, dubayshores.com,** Email: camp@dubayshores.com, Season: Open Year round Owner/Manager: Dennis Stanek, Driving Directions: 14 miles N of Stevens Point, 14 miles S of Wausau, Hwy 51 & I-39, exit 175, 2 miles south on Hwy 34, left on DuBay Drive, 2018 Rate Range \$29 - \$60

6,700 acres of water

Sites and Services: 170 Total Sites 24 Full Hookups 140 Water/Elec Hookups 10 Pull Throughs 100 Seasonal Sites 70 Overnight Sites Dump station Free showers, LP gas Groceries Laundry WIFI/Hot Spots Wood for sale Credit cards accepted

Recreation: Swimming beach, Playground, Pavilion/rec hall, Game room, Wagon rides, Fishing, Bait, Boat launch, Trails, Themed weekends, Planned activities To Rent: Motorized watercraft, Non-motorized watercraft, Camping Trailers Nearby: Numerous Golf courses, Mead wild life area, Nine Mile recreation area Restrictions: Quiet Time: 11:00 PM to 8:00 AM, Visitors Must Register and pay visitor fee before entering campground-No pine, Spruce, Ash, or pallet lumber may be brought in for firewood

GPS Coordinates: Lat: N44°42.614′ Long: W89°41.779′ - See Ad Page 25

NECEDAH

MOONLITE TRAILS CAMPGROUND, LLC, W4641 9th. Street E, Necedah 54646, **608-565-6936**, Season: 4/15-11/30, Owner/Manager: Richard & Wendy Crosby, Driving Directions: from Necedah, 8 miles N on Cty Road G, then 2 miles E on 9th St, 2018 Rate Range \$16 - \$22

WACO Satisfaction Guarantee - Clean Quiet Family Camping Limited Accessibility for people with disabilities. Please call for specifics.

Sites and Services: 39 Total Sites, 31 Water/Elec Hookups

Recreation: Playground

Nearby: Fishing, hunting, ATV Trails

ST. JOSEPH RESORT, W5630 Hwy 21, Necedah, 54646, **608-565-7258**, Season: April to November, Owner/Manager: Tammy & Mike Istvanek, Driving Directions: 1 mile east of HWY 80 on HWY 21 between the yellow and Wisconsin Rivers, 2018 Rate Range \$25 day \$125 Week

WACO Satisfaction Guarantee - Quiet, Spacious, Friendly, Secure

Sites and Services: 40 Total Sites, 40 Water/Elec Hookups, 20 Pull Throughs, 20 Seasonal Sites, 20 Overnight Sites, Dump station, Free showers, Laundry, WIFI/Hot Spots, Wood for sale, Credit cards accepted

Recreation: Swimming beach, Playground, Fish cleaning house, Trails, ATV trails **To Rent:** Sleeping cabins, Rentals w/bathroom, Rentals w/kitchenette, Housekeeping rentals

Nearby: Lakes, Rivers, Refuge **Restrictions:** Quiet Time: 10PM

SUMMER HIDEAWAY RV CAMPGROUND RESORT, W4676 30th Street, Necedah, 54646, 608-565-3825, www.summerhideawayrv.com,

Email: discover9@tds.net, Season: 4/15-10/15, Owner/Manager: Laurie & Jim Lewis and Erin & Tim Voll, Driving Directions: from I90/94 to exit 69(Mauston), turn left to Hwy S8, turn right on Hwy 58 to Hwy G after the BP Station (the Hwy G that leads to Buckhorn State Park) Turn right on Hwy G. Follow Hwy G 5.5 miles past the Buckhorn Bridge to 30th Street. Turn left, Summer Hideaway is 1/2 mile down 30th St. on the right.

Seasonal Camping Family-Friendly Campground

Sites and Services: 269 Total Sites, 269 Full Hookups, 8 Pull Throughs, 257 Seasonal Sites, 25 Overnight Sites, Free showers, LP gas, Laundry, WIFI/Hot Spots, Wood for sale, Credit cards accepted

Recreation: Swimming pool, Playground, Pavilion/rec hall, Outdoor movies, Trails, ATV trails, Snowmobile trails, Themed weekends, Planned activities, Volleyball, Horseshoes, Basketball, Golf pool, Chess/checkers, Shuffle Board, 9-hole Mini Golf, Bocce Ball

To Rent: Rentals w/bathroom, Rentals w/kitchenette, Park Model for rent

Nearby: Castle Rock, Lake Buckhorn State Park, WI Dells

Restrictions: Reservations Required, Quiet Time: 11 PM to 8 AM, Pets Leashed

THE REEL INN RV CAMPGROUND & LOG LODGE, N9671 State Rd 80 Necedah, 54646, 608-565-2262, www.thereelcampground.com,

Email: michelebaumel@gmail.com, Season: Owner/Manager: Michele Baumel *Sites and Services:* 25 Total Sites

NEKOOSA

DEER TRAIL PARK CAMPGROUND, 13846 County Rd Z, Nekoosa, 54457, **715-886-3871**, www.deertrailparkcampground.com, Email: fun@deertrailparkcampground.com, Season: 4/15-10/15 Owner/Manager: Rose Family, Driving Directions: from Wisconsin Rapids Hwy 13 S to Hwy 73 N, left on County Road Z, South 3 miles, 2018 Rate Range \$27 - \$92

WACO Satisfaction Guarantee - Plan Your Family Escape

Limited Accessibility for people with disabilities. Please call for specifics.

Sites and Services: 132 Total Sites, 132 Water/Elec Hookups, 20 Pull Throughs, 75 Seasonal Sites, 57 Overnight Sites, Dump station, Free showers, Groceries, Laundry Public phone, Restaurant/bar, WIFI/Hot Spots, Wood for sale, ATM, Credit cards accepted Recreation: Swimming pool, Pond, Playground, Pavilion/rec hall, Game room, Wagon rides, Outdoor movies, Fishing, ATV trails, Themed weekends, Planned activities, Basketball, Horseshoes, Volleyball, Fishing, Bingo, Mini Golf

To Rent: Rentals w/bathroom, Rentals w/kitchenette, Non-motorized watercraft, Pedal carts, Golf carts

Nearby: State Water Sking Championship, Wisconsin River, 3 Golf Courses **Restrictions:** Reservations Required, Quiet Time: 11 PM - 7 AM, No Smoking in Rentals

GPS Coordinates: N44.16′14.28 W89.52′33.82

HOMEGROUNDS RV PARK, W1312 Akron Drive, Nekoosa, 54457,

888-704-6588, www.homegroundsrvpark.com, Season: 5/1-November, Owner/Manager: Fritz Thistle, Driving Directions: off Hwy 13 - 45 nmiles north of Wisconsin Dells, 2018 Rate Range \$30 - \$45

Sites and Services: 129 Total Sites, 129 Full Hookups, 104 Pull Throughs, Dump station, Free showers, Laundry, Wood for sale, Credit cards accepted

Recreation: ATV trails, Snowmobile trails, Trap Shooting

Nearby: WTA Trap Shooting Range, Lake Arrowhead golf course & Petenwell Lake

Restrictions: Quiet Time: 11:00pm - 7:00am

OXFORD

COON'S DEEP LAKE CAMPGROUND LLC, 348 Fish Lane, Oxford, 53952, 608-586-5644, www.coonscampground.com, Email: coonsdeeplake@gmail.com, Season: 4/15-10/15, Owner/Manager: Maida Swenson-Fortune, Driving Directions: from Portage, N on 51, 1-39 to exit 106, Oxford/Montello, W on 82 8 1/2 miles, turn N on County G 1/8 mile, turn W on Fish Lane, 1/2 mile on right, 2018 Rate Range \$25 - \$30

WACO Satisfaction Guarantee - Near famous Wisconsin Dells

Sites and Services: 62 Total Sites, 55 Full Hookups, 5 Water/Elec Hookups, 2 Water Only Hookups, Dump station, Free showers, LP gas, Laundry, WIFI/Hot Spots, Wood for sale

Recreation: Swimming beach, Playground, Game room, Fishing

To Rent: Non-motorized watercraft **Nearby:** Restaurant, bait, boat launch **Restrictions:** Quiet Time: 10 PM, No Fireworks

PARDEEVILLE

DUCK CREEK CAMPGROUND, W6560 Cty Hwy G, Pardeeville, 53954, **608-429-2425**, Fax: 608-429-4448, **www.duckcreekcampground.com**, Email: duckcrcg@frontier.com, Season: April-October, Owner/Manager: Denny Endres & Kristi Endres, Driving Directions: from Wyocena, 1 mile West of Rt 22 on Cty G,

WACO Satisfaction Guarantee - Shaded and Open sites

Limited Accessibility for people with disabilities. Please call for specifics.

Sites and Services: 133 Total Sites, 16 Full Hookups, 133 Water/Elec Hookups, 2
Pull Throughs, 81 Seasonal Sites, 48 Overnight Sites, Dump station, Pay showers,
Groceries, Laundry, Restaurant/bar, WIFI/Hot Spots, Wood for sale, ATM, Credit cards

Recreation: Swimming beach, Pond, Playground, Pavilion/rec hall, Game room, Wagon rides, Outdoor movies, Fishing, Bait, Trails, Themed weekends, Planned activities

To Rent: Rentals w/bathroom, 4 Sleeping cabins **Nearby:** Wisconsin Dells, Golf courses, Casinos

Restrictions: Reservations Required, Quiet Time: 11:00 PM- 8:00 AM, limit 2 pets per site - See Ad Page 25

INDIAN TRAILS CAMPGROUND, W6445 Haynes Rd, Pardeeville, 53954, 608-429-3244, 877-636-8757, Fax: 608-429-3560,

www.indiantrailscampground.com, Email: itcinfo@indiantrailscampground.com, Season: 4/15-10/15 Owner/Manager: Myrna, Dave & Tiffany, Driving Directions: from Pardeeville, 1 mile N on Hwy 22, then 1 mile West on Haynes Rd, 2018 Rate Range \$44.00 - \$142.00

WACO Satisfaction Guarantee - Your Family Destination Campground *Limited Accessibility for people with disabilities. Please call for specifics.*

Sites and Services: 333 Total Sites, 173 Full Hookups, 333 Water/Elec Hookups, 19 Pull Throughs, 150 Seasonal Sites, 177 Overnight Sites, Dump station, Free showers, LP gas, Groceries, Laundry, Restaurant/bar, Snack bar, WIFI/Hot Spots, Wood for sale, ATM, Credit cards accepted

Recreation: Indoor pool, Swimming pool, Swimming beach, Pond, Playground, Ball diamond, Pavilion/rec hall, Game room, Outdoor movies, Fishing, Bait, Trails, Themed weekends, Planned activities, Kayak & Canoe River Trips, Teardrop Rentals, Rike Rentals

To Rent: Sleeping cabins, Rentals w/bathroom, Rentals ADA compliant, Non-motorized watercraft, Kids Tipi, Teardrop campers, Bikes

Nearby: Wisconsin Dells, Circus World Museum, Ice Age Trail

Restrictions: Reservations Required, Quiet Time: 11:00 PM - 8:00 AM, NO CARRY IN FIREWOOD - See Ad Pages 24

PRIDE OF AMERICA CAMPING RESORT, W7520 W Bush Rd, Pardeeville, 53954, **800-236-6395, www.camppoa.com,** Email: info@camppoa.com, Season: 4/13-10/21, Owner/Manager: Mike Hagen, Driving Directions: from Portage 2 miles SE on 16/51, go left on Cty Trk P for 1.6 miles, go right on Cty Trk G for .6 mile, go left on West Bush Rd, driveway on left, 2018 Rate Range \$35.00 - \$75.00

WACO Satisfaction Guarantee - Paved Roads

Sites and Services: 399 Total Sites, 33 Pull Throughs, 250 Seasonal Sites, 122 Overnight Sites, Dump station, Free showers, Pay showers, LP gas, Groceries Laundry, Restaurant/bar, Snack bar, WIFI/Hot Spots, Wood for sale, ATM, Credit cards accepted

Recreation: Swimming pool, Swimming beach, Pond, Playground, Pavilion/rec hall, Game room, Wagon rides, Jumping pillow, Skate park, Fishing, Bait, Themed weekends, Planned activities, Spray ground, Gem mining, Laser Tag

To Rent: Sleeping cabins, Rentals w/bathroom, Rentals w/kitchenette, Housekeeping rentals, Non-motorized watercraft, Pedal carts, Golf carts, Paddle Boards

Nearby: Wisconsin Dells, Ice Age Trail, Golf **Restrictions:** Oujet Time: 11:00 PM

GPS Coordinates: N 43 31.36, W 89 22.54 - See Ad Page 1



PORTAGE

SKY HIGH CAMPING RESORT, N5740 Sky High Dr, Portage, 53901, 608-742-2572, www.skyhighcampingresort.com, Email: info@skyhighcampingresort.com, Season: Year Round, Owner/Manager: Barb & Eric Anderson, Driving Directions: from I-90/94, exit 106, Hwy 33, W 1/2 mile to Cty W, left 1 1/2 miles to Rowley Road, left 1 1/2 miles to Sky High Drive, 2018 Rate Range \$28.00 - \$52.00 Tenting to Large RV's

Sites and Services: 245 Total Sites, 144 Full Hookups, 89 Water/Elec Hookups, 26 Pull Throughs, 112 Seasonal Sites, 121 Overnight Sites, Dump station, Free showers, Offsite storage, LP gas, Groceries, Laundry, Public phone, Restaurant/bar, Snack bar, WIFI/Hot Spots, Wood for sale, ATM, Credit cards accepted

Recreation: Swimming pool, Playground, Ball diamond, Pavilion/rec hall, Game room, Wagon rides, Outdoor movies, Trails, Themed weekends, Planned activities, 9 Holes Big Ball Golf, 9 Holes Mini-Golf

To Rent: Sleeping cabins, Rentals w/bathroom, Rentals w/kitchenette, Rentals ADA compliant, Pedal carts, Golf carts

Nearby: Wisconsin Dells, Devil's Lake, Lake Wisconsin

Restrictions: Quiet Time: 11 PM to 8 AM

GPS Coordinates: Lat 43°48799 Long 89°51207 - See Ad This Page

LAKE WISCONSIN CAMPGROUND, N3204 Cty Rd V, Poynette, 53955, 608-635-0348, www.LakeWisconsinCampground.com, Email: info@lakewisconsincampground.com, Season: 4/1-10/15, Owner/Manager: Blake R. Young, Driving Directions: from I90/W39 to Exit 115, toward Lake Wisconsin/Poynette. Head West 5 miles to Cty Rd. V. Turn right. Campground is on the right. 2018 Rate Range \$2000-\$2300 Seasonal

Sites and Services: 142 Total Sites, 30 Full Hookups, 103 Water/Elec Hookups, 133 Seasonal Sites, 9 Overnight Sites, Dump station, Free showers

Recreation: Playground, Pavilion/rec hall, Fishing Piers on site. Free Boat Launch

Restrictions: Quiet Time: 11pm - 7am

RIO

SLEEPY DRAGON CAMPGROUND, N4003 Traut Road, Rio, 53960, 920-992-5157, www.sleepydragoncampground.com, Email: sleepydragoncampground@gmail.com, Season: 4/15 to 10/9, Owner/Manager: Victor Chacon Jr., Driving Directions: from Jct of US 16 & CR-B, W 3 miles on CR-B to Traut Rd S 1 1/4 miles,

2018 Rate Range \$20.00 - \$40.00 Wooded 90 acres 135 sites

Sites and Services: 135 Total Sites, 81 Full Hookups, 50 Water/Elec Hookups, 2 Elec Only Hookups, 2 Water Only Hookups, 8 Pull Throughs, 70 Seasonal Sites, 65 Overnight Sites, Dump station, Pay showers, Offsite storage, LP gas, Groceries, Snack bar, WIFI/Hot Spots, Wood for sale, Credit cards accepted

Recreation: Swimming pool, Playground, Pavilion/rec hall, Game room, Outdoor movies, Trails, Planned activities, 9 hole chip-N-putt, Horseshoes, volleyball, basketball, tetherball, BINGO

To Rent: Rentals w/bathroom, Pedal carts, Bikes

Nearby: Madison, Poynette, Mud Lake

Restrictions: Reservations Required, Quiet Time: 10 PM - 8 AM GPS Coordinates: Latitude. 43°422680 Longitude. 89°304420



Access the WACO website from your Scan this code with any



ww.wisconsincampgrounds.com







PRINCESS KAY: The only Paddlewheel Riverboat in the Dells. Call for scheduling & reservations

Campgroun

Located on the Beautiful Wisconsin River, Log Cabin, Park Model, Family Condo Rental, Bayside Bar & Grill (Great Food!),

cruise at the same time you book your camping you'll receive special for sporting events, Store/Ice/Firewood/Bait, Fun Rentals, Overnight & Seasonal Sites, Boat Launch On Site,

Play Areas/Gameroom, Special Events, Heated Pool, Showers amily Assist Room, Big Rig Sites (30-50 Amp Pull Throughs), Laundry Wooded Tent Sites, Pontoon Rentals, access to ATV & Snowmobile Trails

The Princess Kay is the shining star of the Dells!

Enjoy beathtaking charters that include rehearsals, weddings and anniversaries, family and class reunions, graduation parties corporate meetings, staff parties, birthday celebrations, bachelor or bachelorette parties and so much more! Choose your cruise!







We accommodate tents to big rigs! Relax in your shady, beautifully wooded campsites-secluded, yet just minutes from the excitement of the Dells!

FAMILY PACKAGE: WEEKDAY SPECIAL

2 ADULTS & 2 CHILDREN 3 nights camping W/E site

• Free fishing boat for 8 hours • Free 8 hour 4 passenger golf cart rental

WACO Special: \$149 Regularly \$335

RENTAL PACKAGE

April, May & September

4 PEOPLE

• 2 nights in a standard log cabin · 2 free bundles of wood Free fishing boat for 8 hours

WACO Special: \$225 - Reg. \$340

Early or Late Season Camping Special

April 15-May 15 or Sept. 15-Oct. 15 Leave camper on-site; can camp every day if you desire

WACO Special: \$225 - Reg. up to \$900

Better yet...leave your camper on-site for fall & winter Sept. 15 to May 15: **\$599**

Offseason Camping Special

April • May • September • October 2 ADULTS & 2 CHILDREN

- 2 nights camping W/E site • Free fishing boat for 8 hours
 - Bundle of wood
 - Smores package

WACO Special: \$75 - Reg. \$150

Nights must be consecutive. Valid Sunday-Thursday 4/15/17-10/15/17 only. Not valid holiday with any other special offer, discount or already on sale items. Not valid with existing 1 FREE NIGHT with purchase of 2 nights weekends. Not valid with any other special offer, discount or already on sale items. Not valid wreservations. Not redeemable for cash. Limit one per reservation. Other restrictions may apply

W1147 River Bay Road • Lyndon Station, WI 53944 • Phone 608-254-7193 • 800-443-1112 10 minutes from Wisconsin Dells

email: reservations@dellsriverbay.com - www.dellsriverbay.com

SILVER SPRINGS CAMPSITES, INC, N5048 Ludwig Rd, Rio, 53960, 920-992-3537, Fax: 920-992-3534, www.silverspringscamp.com, Email: fun4u@ sscamprio.com, Season: 4/15 to 9/30, Owner/Manager: Crystal Hyland, Driving Directions: from 16, turn N on Cty Hwy B, stay on Cty Hwy B until you turn left on Ludwig Rd., go 1 mile, we are on the right., 2018 Rate Range \$36-\$56

WACO Satisfaction Guarantee - Family and group camping

Limited Accessibility for people with disabilities. Please call for specifics.

Sites and Services: 300 Total Sites, 150 Full Hookups, 150 Water/Elec Hookups, 40 Pull Throughs, 150 Seasonal Sites, 150 Overnight Sites, Dump station, Pay showers, LP gas, Groceries, Laundry, Public phone, Snack bar, WIFI/Hot Spots, Wood for sale, ATM, Credit cards accepted

Recreation: Swimming pool, Swimming beach, Pond, Playground, Pavilion/rec hall, Game room, Skate park, Fishing, Bait, Themed weekends, Planned activities, Watertoys, Indoor Movies, Hiking Trails

To Rent: Sleeping cabins, Rentals w/bathroom, Rentals w/kitchenette, Deluxe cabins, Camping cottages

Nearby: Wisconsin Dells, Madison

Restrictions: Quiet Time: 12:00 - 7:00 No checks, no pets or smoking in cabins

GPS Coordinates: N43°28.082 W89°10.334 - See Ad Page 30

WILLOW MILL CAMPSITE, LLC, N5830 Co Hwy SS, Rio, 53960, 920-992-5355, 800-582-0393, www.willowmillcampsite.com,

Email: abanes@centurylink.net, Season: 5/1 to 10/1, Owner/Manager: Derrick & Kristen Banes, Driving Directions: from Hwy 16, turn at Mobil gas station-Rio, go through town, turn right on Rio Street, turn left on Cty Hwy SS, 2 miles down on SS on the right, 2018 Rate Range \$38 - \$40 per night

WACO Satisfaction Guarantee - Planned activities, clean facilities, Cabin rental Sites and Services: 220 Total Sites, 220 Water/Elec Hookups, 170 Seasonal Sites, 50 Overnight Sites, Dump station, Pay showers, LP gas, Groceries, Laundry, Public phone, WIFI/Hot Spots, Wood for sale, ATM, Credit cards accepted

Recreation: Swimming pool, Pond, Playground, Pavilion/rec hall, Game room, Fishing, Bait, Planned activities, Paddle boats & Canoes to rent

To Rent: Sleeping cabins, Non-motorized watercraft, Cabin w/kitchen

Nearby: Wisconsin Dells, Madison Zoo, Baraboo Circus

Restrictions: Reservations Required, Quiet Time: 11:00 PM, Pets on a leash & clean

GPS Coordinates: Lat 43°48990 Long 89°22665 - See Ad Page 30

STEVENS POINT

VISTA ROYALLE CAMPGROUND - See listing page 16

RIVER'S EDGE CAMPGROUND, 3368 Campsite Dr, Stevens Point, 54482 715-344-8058, Fax: 715-341-1054, www.riversedgewisconsin.com, Email: camp@ riversedgewisconsin.com, Season: 4/15 to 10/15, Owner/Manager: Sarah & Troy, Driving Directions: coming Hwy 51 North, exit 163, right on Casimir RD, left on North 2nd St, first stop sign, go straight 2.2 miles on sunset, left on Maple Dr, right on, Campsite Dr, 2018 Rate Range \$35.00 - \$80.00

WACO Satisfaction Guarantee - On beautiful Wisconsin River

Sites and Services: 265 Total Sites, 192 Water/Elec Hookups, 60 Full Hook Up Sites, 60 Pull Throughs, 135 Seasonal Sites, 102 Overnight Sites, Dump station, Pay showers, Offsite storage, LP gas, Groceries, Laundry, Restaurant/bar, Snack bar, Wood for sale, ATM, Credit cards accepted

Recreation: Swimming pool, Swimming beach, Inflatable water park pond, Playground, Pavilion/rec hall, Jumping pillow, Outdoor movies, Space ball, Fishing, Bait, Boat launch, Trails, Snowmobile trails, Themed weekends, Planned activities, Firetruck rides,

To Rent: Rentals w/bathroom, Motorized watercraft, Pedal carts, Golf carts, bikes, pontoon boat rentals

Nearby: 4 Golf Courses

Restrictions: Quiet Time: 11 PM to 8 AM - See Ad Pages 64 & IBC

WISCONSIN DELLS

AMERICAN RESORT & CAMPGROUND, 400 Co Rd A, Wisconsin Dells 53965, 800-433-3557, www.americanworld.com, Email: info@americanworld. com, Season: Owner/Manager: Rich Makowski, 2018 Rate Range \$29.00 - \$199.00 Sites and Services: 74 Total Sites, 45 Full Hookups

Recreation: Indoor pool, Playground, Game room, Free Mount Olympus water and theme park plus Timbavati Park Tickets included free with stay

To Rent: Sleeping cabins, Tree Houses to rent - See Ad Page 31

ARROWHEAD RESORT CAMPGROUND, W1530 Arrowhead Road Wisconsin Dells, 53965, 608-254-7344, 800-955-4188,

 $www. arrowhead campresort. com, {\it Email: arrowhead resort@equitylifestyle.com}, arrowhead resort@equitylifestyle.com, arrowhead resort@equityli$ Season: 4/15 to 10/15, Driving Directions: from I-90/94, exit 85, 1 mile W on Hwy 12-16, then 1 mile S on Arrowhead Road, 2018 Rate Range: Campsite prices vary Large, wooded, quiet sites

Limited Accessibility for people with disabilities. Please call for specifics.

Sites and Services: 342 Total Sites, 40 Full Hookups, 83 Water/Elec Hookups, 8 Pull Throughs, 184 Seasonal Sites, Dump station, Pay showers, Offsite storage, LP, gas, Groceries, Laundry, Snack bar, WIFI/Hot Spots, Wood for sale, Credit cards accepted Recreation: Swimming pool, Playground, Pavilion/rec hall, Game room, Wagon rides, Outdoor movies, Trails, Themed weekends, Planned activities, Tennis (2), Basketball, Horseshoes, Volleyball, Mini-golf, Soccer Field

To Rent: Sleeping cabins, Rentals w/bathroom, Rentals w/kitchenette, Golf carts, Ask about our pet friendly rental units

Restrictions: Quiet Time: 11 PM to 7 AM, Pets on sites (limited) Reservations Preferred, Walk in welcome (Space available), No smoking in rental units See Ad Pages 31, 46 & 47

BONANZA CAMPING RESORT, 1770 Wisconsin Dells Pkwy, Wisconsin Dells 53965, 608-254-8124, 800-438-8139, www.bonanzacamping.com, Email: info@ bonanzacamping.com, Season: 4/15 to 10/31 Owner/Manager: Patty Bennett, Driving Directions: from 90/94 exit 92, follow 12 West 3 miles, 2018 Rate Range \$40.00 - \$60.00

Sites and Services: 200 Total Sites, 50 Full Hookups, 50 Pull Throughs, 25 Seasonal Sites, 125 Overnight Sites, Dump station, Free showers, LP gas, Groceries, Laundry, WIFI/Hot Spots, Wood for sale, ATM, Credit cards accepted

Recreation: Swimming pool, Playground, Pavilion/rec hall, Game room **To Rent:** Sleeping cabins

Nearby: Noah's Ark, Mt. Olympus, Downtown Wisc. Dells Restrictions: Quiet Time: 11PM -8AM - See Ad Page 31

DELL BOO FAMILY CAMPGROUND, P.O. 407, Wisconsin Dells, 53965, 608-356-5898, Fax: 608-356-5169, www.dellboo.com, Email: dairystate@centurytel.net, Season: 5/1 to 9/30, Owner/Manager: The Laymon Family, Driving Directions: from I-90/94 exit 92 left to Baraboo, Exit 214 Left to stop light. Left on Business 12 Cty Trunk BD 1Mile, Left on Shady Lane Rd. Campground on, right side 3/4 Mile, 2018 Rate Range \$46 - \$55

WACO Satisfaction Guarantee - Friendly, Fully Handicapped Facilities

Sites and Services: 151 Total Sites, 54 Full Hookups, 97 Water/Elec Hookups, 8 Pull Throughs, 60 Seasonal Sites, 91 Overnight Sites, Dump station, Free showers, Offsite storage, LP gas, Groceries, Laundry, WIFI/Hot Spots, Wood for sale, Credit cards accepted

Recreation: Swimming pool, Playground, Pavilion/rec hall, Game room, Trails, Themed weekends, Planned activities, Ladder Golf, large athletic field

To Rent: Sleeping cabins, Rentals w/bathroom, Rentals w/kitchenette, Park Models,

Nearby: Golf, water parks, The Outlet Mall @ the Dells

Restrictions: Quiet Time: 11PM - 7AM, No motorcycles, No Pets in Rentals, no outside wood - See Ad Pages IFC & 31

Additional Reference Listing in Baraboo Page 19

DELLS TIMBERLAND CAMPING RESORT, PO Box 72, Wisconsin Dells 53965, **608-254-2429**, **800-774-0535**, Fax: 608-253-9522,

www.dellstimberland.com, Email: info@dellstimberland.com, Season: 4/15-10/15, Owner/Manager: Al & Margie King, Driving Directions: from I-90/94 take exit #85, go West on Hwy 12 for 2 miles, we are on the left, 2018 Rate Range \$30 - \$49

WACO Satisfaction Guarantee - Family friendly fun & value

Sites and Services: 154 Total Sites, 105 Full Hookups, 38 Water/Elec Hookups, 16 Pull Throughs, 81 Seasonal Sites, 73 Overnight Sites, Dump station, Free showers, Offsite storage, LP gas, Laundry, Cable/tv/hookup, Snack bar, WIFI/Hot Spots, Wood for sale, Credit cards accepted

Recreation: Swimming pool, Playground, Pavilion/rec hall, Game room, Wagon rides, Jumping pillow, Outdoor movies, Themed weekends, Planned activities, Wisconsin Dells Attraction Package

To Rent: Sleeping cabins, Rentals w/bathroom

Nearby: Water Parks, Wi Dells attractions, Dells Raceway Park

Restrictions: Quiet Time: 10:30pm

GPS Coordinates: Lat 43.67450 Long 89.84116 - See Ad Page 31

EDGE 'O DELLS CAMPING & RV RESORT, N555 US Hwy 12 & 16,

Wisconsin Dells, 53965, 608-253-4275, Fax: 608-253-5959,

www.edgeodells.com, Email: camping@edgeodells.com, Season: 4/1 to 10/15, Owner/Manager: Ken Roberts / Terri Erickson, Driving Directions: Exit #85 off 190/94, travel West on US Hwy 12 & 16 1/2 mile. Located on left side of road, 2018 Rate Range \$20.00 - \$105.00

West of Wisconsin Dells on Hwy 12 & 16

Sites and Services: 75 Total Sites, 24 Full Hookups, 51 Water/Elec Hookups, 57 Pull Throughs, 16 Seasonal Sites, 59 Overnight Sites, Dump station, Free showers, Laundry, Restaurant/bar, WIFI/Hot Spots, Wood for sale, ATM, Credit cards accepted Recreation: Swimming pool, ATV trails, Snowmobile trails, Live Music Thurs - Sun, Sand Volleyball Courts, Horseshoe Pits, Hot Tub

To Rent: Sleeping cabins, Rentals w/bathroom, Rentals w/kitchenette Restrictions: Quiet Time: 12:00am - 7:00am, Walkins Welcome, 21 years old + older ONLY, April thru October

HOLIDAY SHORES CAMPGROUND & RESORT, INC, 3901 River Rd, Wisconsin Dells, 53965, 608-254-2717, Fax: 608-253-3050,

www.holiday-shores.com, Season: May-October, Owner/Manager: The Ward Family, Driving Directions: from downtown Dells, 4 miles N on Hwy 13 or River Rd, 2018 Rate Range \$32-\$52

2200 ft shore frontage

Limited Accessibility for people with disabilities. Please call for specifics.

Sites and Services: 500 Total Sites, 20 Full Hookups, 123 Water/Elec Hookups, 21 Pull Throughs, 350 Seasonal Sites, 150 Overnight Sites, Dump station, Free showers, Offsite storage, LP gas, Groceries, Laundry, Snack bar, WIFI/Hot Spots, Worship service, Wood for sale, ATM Credit cards accepted

Recreation: Swimming pool, Swimming beach, Playground, Pavilion/rec hall, Game room, Outdoor movies, Fishing Bait, Boat launch, Themed weekends, Planned activities, Fire Truck rides, 2 pools, Club 21

To Rent: Sleeping cabins, Rentals w/bathroom, Rentals w/kitchenette, Motorized watercraft, Non-motorized watercraft, Golf carts, Motel Units, Parasailing Nearby: Free passes to Chula Vista Water Park, Wisconsin Dells Attractions (discount coupons)

Restrictions: Reservations Required, Quiet Time: 10:30pm-8:00am, No pets in Rental Units, No wood brought in - See Ad Page 31



RIVER BAY PREMIER CAMPING RESORT, P. O. Box 456, Wisconsin Dells, 53965, 608-254-7193, Fax: 608-254-4713, www.myriverbay.com,

Email: reservations@myriverbay.com, Season: 4/15 to 10/15, Owner/Manager: Rhonda Oines, Driving Directions: from exit 85 off 90-94, W 3 miles on Hwy 12, right on 63rd St, left at stop sign on Hwy N, River Bay is 1st right

On The Wisconsin River

Sites and Services: 280 Total Sites, 30 Full Hookups, 75 Water/Elec Hookups, 25 Pull Throughs, Dump station, Pay showers, LP gas, Groceries, Laundry, Restaurant/bar, Snack bar, WIFI/Hot Spots, Wood for sale, ATM, Credit cards accepted

Recreation: Swimming pool, Playground, Game room, Skate park, Fishing, Bait, Boat launch, Fish cleaning house, Themed weekends, Princess Kay Paddle Wheel Boat-(Book Events)

To Rent: Sleeping cabins, Rentals w/bathroom, Rentals w/kitchenette, Motorized watercraft, Non-motorized watercraft, Pedal carts, Golf carts, Family condo's,

Nearby: Horseback riding, golf, Dells attractions

Restrictions: Reservations Required, Quiet Time: 11:00 PM - See Ad Pages 28 & 31

SHERWOOD FOREST CAMPING & R.V. PARK, 2852 Wisconsin Dells Parkway, Wisconsin Dells, 53965, 608-254-7080, 877-474-3796, Fax: 608-254-7234, www.sherwoodforestcamping.com, Email: info@sherwoodforestcamping.com, Season: 5/1 to 10/15, Owner/Manager: Bradley and Becky Gussel, Driving Directions: from I90/94 exit 87, East to Hwy's 12 & 16, Northwest 3 blocks, 2018 Rate Range \$30-\$57

WACO Satisfaction Guarantee - Near all area attractions.

Limited Accessibility for people with disabilities. Please call for specifics.

Sites and Services: 185 Total Sites, 46 Full Hookups, 133 Water/Elec Hookups, 25 Pull Throughs, 36 Seasonal Sites, 181 Overnight Sites, Dump station, Free showers, Offsite storage, LP gas, Groceries, Laundry, Public phone, Snack bar, WIFI/Hot Spots, Wood for sale, ATM, Credit cards accepted

Recreation: Swimming pool, Playground, Pavilion/rec hall, Game room, Wagon rides, Outdoor movies, Trails, Themed weekends, Planned activities, Splash Pad

To Rent: Sleeping cabins, Rentals w/bathroom, Pedal carts Nearby: Boat & Duck Tours, water parks, mini-golf parks Restrictions: Quiet Time: 10 PM - 7 AM - See Ad Page 31

WISCONSIN DELLS KOA, S235A Stand Rock Road, Wisconsin Dells, 53965, 608-254-4177, 800-254-4177, Fax: 608-254-4177, www.wisdellskoa.com, Email: wd.koa@frontier.com, Season: 4/21-10/15, Owner/Manager: Ed & Jill Brennan, Driving Directions: I-90/94 from East take exit 87 Hwy 13 N, left at third stop light on Stand Rock Road; from West take exit 85, left on Hwy 12, left on Cty A, right on, Stand Rock Road, before bridge., 2018 Rate Range \$38.00 - \$95.00

WACO Satisfaction Guarantee - Great People, Great Camping, Great Location Limited Accessibility for people with disabilities. Please call for specifics.

Sites and Services: 131 Total Sites, 68 Full Hookups, 5 Water/Elec Hookups, 30 Elec Only Hookups, 6 Water Only Hookups, 21 Pull Throughs, 109 Overnight Sites, Dump station, Free showers, LP gas, Groceries, Laundry, Cable/tv/hookup, Snack bar, WIFI/ Hot Spots, Wood for sale, ATM, Credit cards accepted

Recreation: Playground, Pavilion/rec hall, Game room, Outdoor movies, Planned activities, Free wifi, free shuttle to casino

To Rent: Sleeping cabins, Rentals w/bathroom, Housekeeping rentals, Pedal carts, Cabin fridge

Nearby: Noah's Ark, Mt Olympus, Ho-Chunk Casino

Restrictions: Quiet Time: 10 PM - 8 AM, No pets in Rental Units GPS Coordinates: Lat. 43.635956 Long. 89.785472 - See Ad Page 31

STAND ROCK CAMPGROUND, N570 County Rd N, Wisconsin Dells, 53965 608-253-2169, www.standrock.com, Email: cvohaska@gmail.com, Season: 4/15-10/15, Owner/Manager: Bill & Cheryl Vohaska, Driving Directions: from I-90/94 exit #85, Hwy 12/16 E to 60th St, (1/10 mile), turn left, 2018 Rate Range \$46-\$49 **WACO Satisfaction Guarantee - Quiet family camping**

Sites and Services: 275 Total Sites, 175 Seasonal Sites, Dump station, Free showers, LP gas, Groceries, Laundry, Restaurant/bar, Snack bar, WIFI/Hot Spots, Wood for sale, Credit cards accepted

Recreation: Swimming pool, Pond, Playground, Pavilion/rec hall, Game room, Fishing, Bait, Trails

Nearby: Dells attractions, Boat launch, Water parks

Restrictions: Reservations Required, Quiet Time: 10 PM - 7 AM, No Motorized cycles, ATV'S or Scooters

YOGI BEAR JELLYSTONE PARK WIS DELLS, \$1915 Ishnala Rd

Wisconsin Dells, 53965, 608-254-2568, 800-462-9644, Fax: 608-254-8071,

www.dellsjellystone.com, Email: reservations@dellsjellystone.com, Season: 5/11 to 9/16, Owner/Manager: Brent Gasser, Driving Directions: from I-90/94 take exits #92 or #89 and follow the Yogi Bear TM signs, 2018 Rate Range Rates start at \$29/night

WACO Satisfaction Guarantee - Best Value in Dells!

Limited Accessibility for people with disabilities. Please call for specifics.

Sites and Services: 253 Total Sites, 45 Full Hookups, 152 Water/Elec Hookups, 8 Pull Throughs, 253 Overnight Sites, Dump station, Free showers, Offsite storage, LP gas, Groceries, Laundry, Cable/tv/hookup, Restaurant/bar, Snack bar, WIFI/Hot Spots, Worship service, Wood for sale, ATM, Credit cards accepted

Recreation: Swimming pool, Swimming beach, Playground, Pavilion/rec hall, Game room, Wagon rides, Outdoor movies, Amusement rides, Fishing, Trails, Themed weekends, Planned activities, Whirlpool, Activity pool, Water, Playground, Kayaks, New 2018: Chalets for 8 with kitchen and bath

To Rent: Sleeping cabins, Rentals w/bathroom, Rentals w/kitchenette, Rentals ADA compliant, Housekeeping rentals, Non-motorized watercraft, Golf carts, Mini Golf Nearby: Wisconsin Dells, Noah's Ark, Tommy Bartlett Show

Restrictions: Quiet Time: 10:30 PM - See Ad Page 31

WISCONSIN RAPIDS

COZY-INN MOTEL & YEAR ROUND RV PARK, 2710 Plover Rd. Hwy 54 Wisconsin Rapids, 54494, 715-423-1220, Fax: 715-421-4783, www.cozy-inn.net, Email: wileman@yahoo.com, Season: Year Round Owner/Manager: La Vonna & Steve Wileman, Driving Directions: from Hwy 51 take Plover exit West, 2018 Rate Range \$35

WACO Satisfaction Guarantee

Limited Accessibility for people with disabilities. Please call for specifics.

Sites and Services: 17 Total Sites, 17 Full Hookups, 1 Pull Through, 15 Seasonal Sites, 17 Overnight Sites, Dump station, Free showers, Laundry, Cable/tv/hookup, WIFI/ Hot Spots, Wood for sale, Credit cards accepted

Recreation: Pavilion/rec hall, Boat launch, Trails To Rent: Rentals w/kitchenette, Motel Units, Trailers

Restrictions: Quiet Time: 10:00 PM

WONEWOC

CHAPPARAL CAMPGROUND LLC, S316 Dreamland Dr., Wonewoc, 53968, 608-464-3200, www.chapparal.com, Email: chapparal@mwt.net, Season: 4/1-10/31, Owner/Manager: Dennis & Diane Plantenberg, Driving Directions: from Wisconsin Dells South on Hwy 23 to Hwy 33, West 18 miles, 2018 Rate Range \$32 - \$45

WACO Satisfaction Guarantee - Mostly wooded, Large sites

Limited Accessibility for people with disabilities. Please call for specifics. Sites and Services: 101 Total Sites, 35 Full Hookups, 66 Water/Elec Hookups, 16 Pull Throughs, 35 Seasonal Sites, 66 Overnight Sites, Dump station, Pay showers, Laundry, Restaurant/bar, WIFI/Hot Spots, Wood for sale, Credit cards accepted

Recreation: Swimming pool, Swimming beach, Pond, Playground, Pavilion/rec hall, Fishing, Trails, ATV trails, Themed weekends, First Launch Cable Park in Wisconsin To Rent: Sleeping cabins, Rentals w/bathroom, Rentals w/kitchenette, Bikes

Nearby: Wisconsin Dells, Lake Redstone, Ho Chunk Casino

Restrictions: Reservations Required



S'MORE THAN JUST CAMPING

There's nothing quite like spending time with your family in the great outdoors. With over 3,200 campsites. including rustic wooded sites to specialty cabins, the Dells is the perfect place for you to breathe in the fresh air, gaze up at the night sky, and roast marshmallows over a campfire. And after you've done all that, don't forget all the rides, slides, and attractions nearby that make Wisconsin Dells "The Waterpark Capital of the World!®"

Plan your camping getaway today at (800) 223-3557 or CampinTheDells.com

Al's Fox Hill RV Park & Campground

(608) 356-5890 or (888) 236-9445 foxhillrvpark.com

American Resort & Campground (608) 253-4451 or (800) 433-3557 americanworld.com

Arrowhead Resort Campground (608) 254-7344 or (800) 955-4188 arrowheadcampresort.com

Baraboo Hills Campground, Inc. (608) 356-8505 baraboohillscampground.com

Bonanza Campground & RV Park (608) 254-8124 or (800) 438-8139 bonanzacamping.com

Dell Boo Family Campground (608) 356-5898 dellboo.com

Dells Timberland Camping Resort (608) 254-2429 or (800) 774-0535 dellstimberland.com

Ho-Chunk RV Resort & Campground (608) 666-2040 ho-chunkrvresort.com

KOA - Wisconsin Dells (608) 254-4177 or (800) 254-4177 wisdellskoa.com

Mt. Olympus Camp Resort (608) 254-8560 or (800) 800-4997 mtolympuspark.com


River Bay Premier Camping Resort (608) 254-7193 or (800) 443-1112 dellsriverbay.com

Sherwood Forest Camping & RV Park (608) 254-7080 or (877) 474-3796 sherwoodforestcamping.com

Yogi Bear™ Camp-Resort & Water Playground (608) 254-2568 or (800) 462-9644 dellsjellystone.com

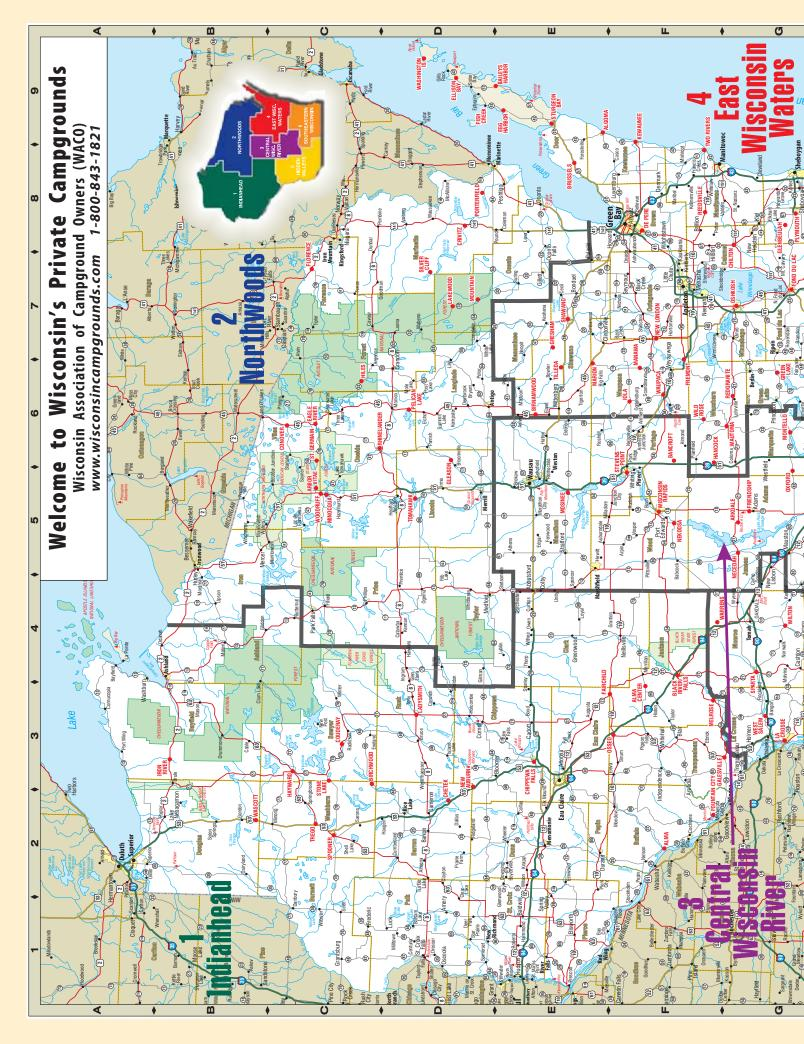
Yukon Trails Camping (608) 666-3261 or (800) 423-9577 yukontrailscamping.com

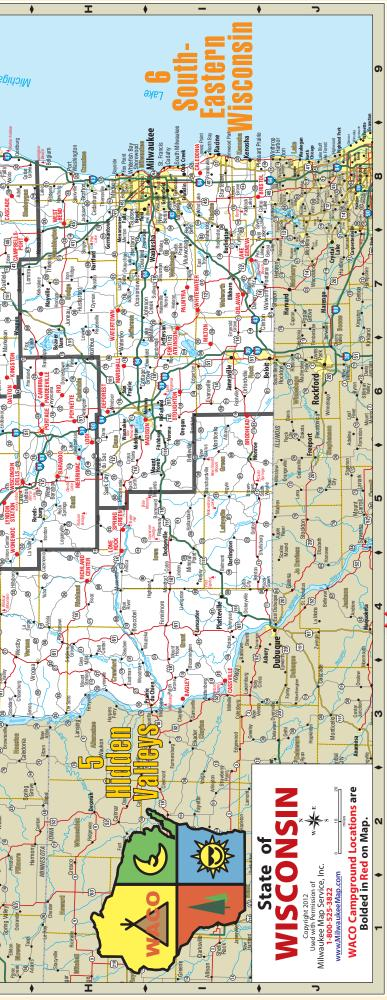














February 2 - 4, 2018

Register to win \$500.00 in FREE CAMPING at the WACO booth!

NAME

EMAIL ADDRESS .

CELL PHONE

www.madisonrvshow.com




1 NIGHT FREE WHEN YOU BUY 2 NIGHTS

SITES ONLY

Call 1-888-236-9445

www.foxhillrvpark.com





SCHAUMBURG, ILLINOIS January 12 - 14, 2018

Register to win \$500.00 in FREE CAMPING at the WACO booth!

NAME EMAIL ADDRESS

CELL PHONE

www.greaterchicagorvshow.com

FOLLOW US ON











HOLIDAY SHORES CAMPGROUND - RESORT



An Award Winning natural shoreline paradise on the beautiful Wisconsin River 3901 River Road - Wisconsin Dells, WI 53965 - (608) 254-2717 www.holiday-shores.com



























All Major Credit Cards Accepted

Great Shore Line and Pond Fishing
Snack Bar with Outdoor Observation Deck
Beach, Adult and Kiddie Pool Swimming
Boat Launch, Marina, Boat slips, Gas
Outdoor Movie Theatre
6 Fun Filled Playgrounds



Seasonal Sites, Tent Sites
Pull Through Sites For Big Rigs
Club 21, Sleeping Cabins
Fully Supplied Camp Store
Park Model Rentals & Sales
Boat Rentals, Sales & Service

The Ward Family

Welcome to... EAST WISCONSIN WATERS

Iola Pines Campground, Inc., Iola

Lakeview Campground, Chilton

Maple View Campsites, Kewaunee

Pine Grove Campground, LLC, Shawano

Plymouth Rock Camping Resort, Plymouth

Quietwoods South Camping Resort, Brussels

Sleepy Hollow Farm Campground, Oshkosh

Wagon Trail Campground LTD, Ellison Bay

Waupaca S'more Fun Campground, Waupaca

Tilleda Falls Campground, Tilleda

Kalbus Country Harbor, Inc., Oshkosh

Kewaunee RV & Campground, Kewaunee

Lake Of The Woods Campground, Wautoma

Oakwood Bar-Restaurant & Campground, Wild Rose

Rose's Enchanted Forest Campground, LLC, Wild Rose

Rustic Timbers Door County Camping, Egg Harbor

Tranquil Timbers Camping Resort, Sturgeon Bay

Village Inn On The Lake Hotel & RV Park, Two Rivers

Washington Island Camping Retreat, Washington Island

	Listing Page	Total Sites	See Ad Page
Ahnapee River Trails Campground, Algoma	35	65	
Annie's Campground, Gresham	39	128	64/IB
Apple Creek Campground, De Pere	37	155	
Beach Harbor Resort and Campground, Sturgeon Bay	42	12	
Beantown Campground, Baileys Harbor	35	78	
Bear Lake Campground, Manawa	39	200	
Benson's Century Camping Resort, INC, Campbellsport	37	250	37
Blue Top Resort and Campground, Fremont	38	60	
Breezy Hill Campground, Fond Du Lac	38	170	
Camp 10 Campground LLC, Reedsville	41	89	36
Circle R Campground, Oshkosh	41	125	
Deerhaven Campground, LLC, Waupaca	44	52	
Egg Harbor Campground & RV Resort, Egg Harbor	37	160	
Evergreen Campsites, Inc., Wild Rose	45	431	3
Farmer Gene's Campground, Marion	41	500	
Fish Creek Campground, Fish Creek	38	80	
Flanagans Pearl Lake Campsites, Redgranite	41	250	43
Frontier Wilderness Campground, Egg Harbor	37	240	
Grand Valley Campground, Kingston	39	221	38
Green Lake Campground, Green Lake	39	350	
Harbour Village Resort, Sturgeon Bay	42	200	
Hickory Oaks Fly-In And Campground, Oshkosh	41	77	
Hoeft's Resort & Campground, Cascade	37	179	
Hucklberry Acres Campgrounds, New London	41	176	
Hy-Land Court RV Park, Ellison Bay	38	41	

ALGOMA

AHNAPEE RIVER TRAILS CAMPGROUND, Kelly & Michael Remme, Algoma, 54201, 920-487-5777, www.ahnapee.com, Email: ahnapee@itol.com, Season: May to 10/15, Owner/Manager: Joe & Sandy Weimer, Driving Directions: from Hwy 42 N 3.6 miles to Washington Rd .6 mile to Cty M, left on M, one mile to Wilson Rd, 2018 Rate Range \$28 - \$38

WACO Satisfaction Guarantee - Gateway to Door County

Sites and Services: 65 Total Sites, 47 Water/Elec Hookups, 3 Pull Throughs, Dump station, Free showers, Groceries, Laundry, WIFI/Hot Spots, Wood for sale, Credit cards accepted

Recreation: Swimming pool, Playground, Game room, Fishing, Trails, Lounge,

To Rent: Non-motorized watercraft, Rent Canoes and Kayaks

Restrictions: Ouiet Time: 11:00 PM to 7:00 AM

BAILEYS HARBOR

BEANTOWN CAMPGROUND, 8400 Cty Rd F, PO Box 433, Baileys Harbor, 54202, 920-839-1439, Fax: 920-839-9251, www.beantowncampground.com, Email: jbench1962@yahoo.com, Season: Owner/Manager: John Anderson, Driving Directions: from 8398 Hwy F, 1 mile West off 57 Baileys Harbor, 2018 Rate Range \$25 - \$35

WACO Satisfaction Guarantee

Sites and Services: 78 Total Sites, 60 Full Hookups, 12 Water/Elec Hookups, 47 Pull Throughs, 15 Seasonal Sites, 63 Overnight Sites, Dump station, Free showers, Groceries, Laundry, Cable/tv/hookup, Snack bar, WIFI/Hot Spots, Wood for sale, Credit cards accepted

Recreation: Swimming pool, Playground, Pavilion/rec hall, Game room, Snowmobile trails, Horseshoes, Bocce Ball

To Rent: Sleeping cabins, Rentals w/bathroom, Rentals w/kitchenette, Housekeeping rentals,

Nearby: Wineries, Micro Brews, Farm Markets

East Wisconsin Waters • 2018

Yogi Bears Jellystone Park & Camp Resort, Fremont Yogi Bear's Jellystone Park Camp-Resort Door County, Sturgeon Bay

BIRNAMWOOD

Westward Ho, Glenbeulah

Wildlife Campground, Birnamwood

Wolf River Campground, New London

WILDLIFE CAMPGROUNDS, N4597 Willow Lane, Birnamwood, 54414, 715-449-3617, www.wildlifecampgrounds.com, Email: wildlife46@juno.com, Season: Year Round, Owner/Manager: David & Patricia Schwede, Driving Directions: from North side of Mayflower Lake at the end of Willow Lane. Cty N 2 miles West of Hwy 45 to Cty D, 1/2 mile South to Willow Lane. Or Hwy 29 to, Cty D North, (Mile Marker 190) 5 miles, pass Mayflower Lake to Willow Lane., 2018 Rate Range Partial wooded sites

Listina

Page

39

41

39

45

37

39

45

42

41

35

45

37

41

44

44

44

38

44

44

39

35

41

38

44

See Ad

Page

45

47

64/IB

64/IB

47

44

47

Sites

80

83

74

300

136

100

103

251

660

250

67

211

199

45

276

24

145

94

115

322

150

232

320

275

Sites and Services: 150 Total Sites, Dump station, Recreation, Swimming beach, Playground, Ball diamond, Fishing, Boat launch, Snowmobile trail runs through camparound

Nearby: Mt Bay hiking & bike trail, golf course, casino Restrictions: Quiet Time: 10 PM, No ATV's

BRUSSELS

QUIETWOODS SOUTH CAMPING RESORT, 9245 Lovers Lane, Brussels, 54204, 920-825-7065, 920-495-7065, www.quietwoodscamping.com, Email: qws@centurytel.net, Season: 4/20 to 10/28, Owner/Manager: Chris & Mike Marchant, 2018 Rate Range \$45.00 - \$150.00

WACO Satisfaction Guarantee - Shaded and open sites.


Sites and Services: 250 Total Sites, 30 Full Hookups, 220 Water/Elec Hookups, 50 Pull Throughs, 125 Seasonal Sites, 125 Overnight Sites, Dump station, Free showers, Offsite storage, Groceries, Laundry, Public phone, Restaurant/bar, Snack bar, Wood for sale, ATM, Credit cards accepted

Recreation: Swimming pool, Pond, Playground, Ball diamond, Pavilion/rec hall, Game room, Wagon rides, Outdoor movies, Fishing, Themed weekends, Planned activities, Waterslide, Barrel rides, Splash pad, Blow up water slide, GaGa ball To Rent: Rentals w/bathroom, Rentals w/kitchenette, Pedal carts, Jumping Bouncer

Nearby: Farm markets, golf courses, shopping

Restrictions: Reservations Required, Quiet Time: 11:00 PM - 8:00 AM, Pet friendly Rentals







CAMPBELLSPORT

BENSON'S CENTURY CAMPING RESORT, INC, N3845 State Road 67, Campbellsport, 53010, 920-533-8597, 920-533-8150,

www.bensonscampground.com, Season: Mid May-10/15, Owner/Manager: Nancy Benson, Driving Directions: from Milwaukee 45 North to hwy 67, 2 miles North of Dundee, 2018 Rate Range \$25 - \$75

Shaded and open sites

Limited Accessibility for people with disabilities. Please call for specifics.

Sites and Services: 250 Total Sites, Dump station, Pay showers, LP gas, Groceries, Wood for sale, ATM

Recreation: Swimming beach, Playground, Game room, Outdoor movies, Fishing, Boat launch, Planned activities

To Rent: Boats & Canoes

Nearby: Road America, EAA Fly In, Wade House

Restrictions: Quiet Time: 11:00 PM, Tents & Pets Welcome (Must be kept on leash) See Ad This Page

CASCADE

HOEFT'S RESORT & CAMPGROUND, INC., W9070 Crooked Lake Dr,

Cascade, 53011, 262-626-2221, www.hoeftsresort.com,

Email: hoeftsresort@aol.com, Season: 5/1-10/15, Owner/Manager: Paul Hoeft, Driving Directions: 12 miles from Kewaskum on 45, N to 67, right 1/2 mile on SS and follow signs, 2018 Rate Range \$32 - \$36

WACO Satisfaction Guarantee - Northern Kettle Moraine Area

Limited Accessibility for people with disabilities. Please call for specifics.

Sites and Services: 179 Total Sites, 126 Seasonal Sites, 53 Overnight Sites, Dump station, Pay showers, Groceries, Laundry, Restaurant/bar, Snack bar, WIFI/Hot Spots, Wood for sale, ATM, Credit cards accepted

Recreation: Swimming beach, Playground, Basketball court, Game room, Fishing, Bait, Boat launch, Trails

To Rent: Housekeeping rentals, Non-motorized watercraft

Nearby: Road America, golfing

Restrictions: Quiet Time: 10 PM - 8 AM, 71/2 hp limit on lake

CHILTON

LAKEVIEW CAMPRGOUND, N4475 Ledge Road P.O. Box 83,

Chilton, 53014, 920-439-1495, www.lakeviewcampgroundwi.com,

Email: lakeviewcampgroundwi@yahoo.com, Season: 4/15-10/15, Owner/Manager: Bob Boerger, Driving Directions: 1 1/2 miles South of the town of Stockbridge. Just 30 minutes from Appleton, Fond Du Lac, and Manitowoc, 2018 Rate Range \$26 - \$43

WACO Satisfaction Guarantee - Over Looking Lake Winnebago

Sites and Services: 136 Total Sites, 131 Water/Elec Hookups, 5 Elec Only Hookups, 73 Seasonal Sites, 63 Overnight Sites, Dump station, Pay showers, Offsite storage, Laundry, Restaurant/bar, Snack bar, Wood for sale, Credit cards accepted

Recreation: Swimming pool, Playground, Pavilion/rec hall, Game room, Themed weekends, Planned activities, Disc & Mini Golf, Shuffleboard, Basketball, Volleyball, Dog Exercise Park

Nearby: Boat Launch, Golf, Hiking Trail Restrictions: Quiet Time: 11:00 PM

APPLE CREEK CAMPGROUND, N3831 County Rd U, De Pere, 54115, 920-532-4386, Fax: 920-532-0133, www.applecreekcamping.com,

Email: mail@applecreekcamping.com, Season: April to Nov, Owner/Manager: Pam Packee, Driving Directions: from Green Bay/Appleton-Hwy 41 to exit 154 (County Road U) NW 1/4 mile, 2018 Rate Range \$30 - \$40

WACO Satisfaction Guarantee - Shaded and Open Sites

Sites and Services: 155 Total Sites, 155 Water/Elec Hookups, 10 Pull Throughs, 20 Seasonal Sites, 135 Overnight Sites, Dump station, Pay showers, LP gas, Groceries, Laundry, Snack bar, WIFI/Hot Spots, Wood for sale, ATM, Credit cards accepted

Recreation: Pond, Playground, Pavilion/rec hall, Game room, Wagon rides, Planned activities, Heated swimming pool, Adjoining Golf Course, Lambeau Field

To Rent: Sleeping cabins, Rentals w/bathroom, Rentals w/kitchenette

Nearby: Lambeau Field, Golf Course, Oneida Casino

Restrictions: Quiet Time: 10:30PM - 7:30AM, must be 21 yrs. to rent site

GPS Coordinates: 44°356414-88°189934

EGG HARBOR

EGG HARBOR CAMPGROUND & RV RESORT, 8164 State Hwy 42,

Egg Harbor, 54209, 920-868-3278, www.eggharborcampground.com,

Email: eggharborcampground@gmail.com, Season: Mid May-Mid Oct, Owner/Manager: Mike and Debbie Armbruster, Driving Directions: 1 mile N of Egg Harbor on Hwy 42, 2018 Rate Range \$37 - \$89

WACO Satisfaction Guarantee - Wooded - Big Rig Friendly

Sites and Services: 160 Total Sites, 117 Full Hookups, 28 Water/Elec Hookups, 30 Pull Throughs, 60 Seasonal Sites, 100 Overnight Sites, Dump station, Free showers, Groceries, Laundry, WIFI/Hot Spots, Wood for sale, Credit cards accepted

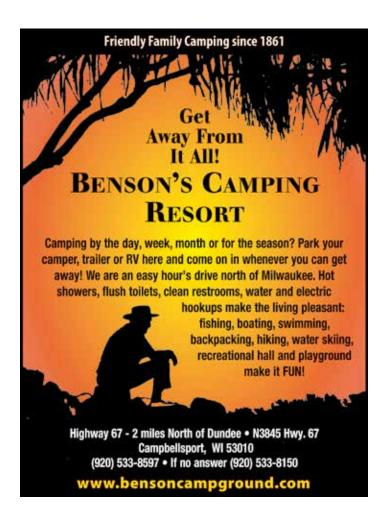
Recreation: Swimming pool, Playground, Pavilion/rec hall, Game room, Themed weekends, trails

To Rent: Sleeping cabins, A-Frames/Cabins

Nearby: Beaches, shopping, restaurants

Restrictions: Quiet Time: 10:30 PM, Must be 21to rent site

East Wisconsin Waters • 2018



FRONTIER WILDERNESS CAMPGROUND, 4375 Hillside Road,

Egg Harbor, 54209, 920-868-3349, Fax: 920-868-9601,

www.frontierwildernesscampground.com,

Email: frontierwildernesscampground@yahoo.com, Season: 5/1 to 10/31, Owner/ Manager: Todd Rasmussen, Driving Directions: from Sturgeon Bay 11 miles N on 42, turn right after Frontier Wilderness sign,

2018 Rate Range Camping \$39-\$42, cabins \$50--\$110

WACO Satisfaction Guarantee - Beautiful family oriented campground

Limited Accessibility for people with disabilities. Please call for specifics.

Sites and Services: 240 Total Sites, 5 Pull Throughs, 180 Seasonal Sites, 55 Overnight Sites, Dump station, Pay showers, LP gas, Groceries, Laundry, WIFI/Hot Spots, Wood for sale, ATM, Credit cards accepted

Recreation: Playground, Pavilion/rec hall, Game room, Planned activities, Heated Indoor Swimming pool

To Rent: Sleeping cabins, Bikes **Nearby:** Beaches, shopping, golf

RUSTIC TIMBERS DOOR COUNTY CAMPING, 4906 Court Road.

Egg Harbor, 54209, 920-868-3151, Fax: 920-868-9861,

www.rustictimbersdoorcountycamping.com, Email: rustictimbersdcc@gmail. com, Season: 5/15 to 10/31, Owner/Manager: Sherrie Patten, Driving Directions: from Sturgeon Bay N on Hwy 42, 10 miles to Sunnypoint Road, right 1/4 mile to Court Road, then left 1/2 mile to campground, 2018 Rate Range \$42.00 - \$200.00

WACO Satisfaction Guarantee - Near Green Bay Waters

Sites and Services: 211 Total Sites, 58 Full Hookups, 200 Water/Elec Hookups, 24 Pull Throughs, 120 Seasonal Sites, 160 Overnight Sites, Dump station, Free showers, Offsite storage, LP gas, Groceries, Laundry, Restaurant/bar, Snack bar, WIFI/Hot Spots, Wood for sale, ATM, Credit cards accepted

Recreation: Swimming pool, Playground, Pavilion/rec hall, Game room, Wagon rides, Jumping pillow, Outdoor movies, Themed weekends, Planned activities To Rent: Sleeping cabins, Rentals w/bathroom, Rentals w/kitchenette, Pedal carts, Golf carts

Nearby: Beach, shopping, boating

Restrictions: Quiet Time: 11:00 PM - 7:30AM, Pet Friendly - See Ad Page 64 & IB



ELLISON BAY

HY-LAND COURT RV PARK AND CAMPGROUND,

11503 HWY 42, Ellison Bay, 54210, 920-854-4850, www.hylandcourt.com, Email: camp@hylandcourt.com, Season: May 1 - Nov 1, Owner/Manager: Cameron Hilander, Driving Directions: located on Hwy 42, 2 miles North of Sister Bay, 2018 Rate Range \$37 - \$42

WACO Satisfaction Guarantee - Quiet, Wooded, Landscaped, Spacious Sites

Sites and Services: 41 Total Sites, 31 Full Hookups, 10 Water/Elec Hookups, Dump station, Free showers, Laundry, Cable/tv/hookup, WIFI/Hot Spots, Wood for sale Recreation: Parkwide-WI-FI, fire-rings, Ice, picnic tables. Nearby beaches & parks

Nearby: Water Activities, Town and County/State Parks, Shopping

Restrictions: Quiet Time: 10 PM, Reservations preferred GPS Coordinates: Long: N45°10.864' Lat: W087°07.625'

WAGON TRAIL CAMPGROUND LTD, 1190 County Rd ZZ,

Ellison Bay, 54210, 920-854-4818, www.wagontrailcampground.com,

Email: wtc@wagontrailcampground.com, Season: Mid May-Mid Oct, Owner/Manager: Tim & Kathy Guckenberg, Driving Directions: from Sister Bay, 6 miles NE on Cty Rd ZZ, 2018 Rate Range \$30 - \$120

WACO Satisfaction Guarantee - Wooded, by Lake Michigan

Sites and Services: 145 Total Sites, 12 Full Hookups, 123 Water/Elec Hookups, 9 Pull Throughs, 60 Seasonal Sites, 85 Overnight Sites, Dump station, Free showers, LP gas, Groceries, Laundry, WIFI/Hot Spots, Wood for sale, Credit cards accepted

Recreation: Playground, Game room, Bait, Fish cleaning house, Trails, Horseshoes, Volleyball, Hiking trails, beach nearby

To Rent: Sleeping cabins, Rentals w/bathroom, Rentals w/kitchenette yurts

Nearby: Swimming beach, boat launch, Swedish bakery

Restrictions: Quiet Time: 10 PM to 8 AM, 21 yrs to rent site, no wood gathering

FISH CREEK

FISH CREEK CAMPGROUND, 3709 Cty Rd F P.O. Box 665,

Fish Creek, 54212, 920-495-2267, www.fishcreekcampground.com,

Email: info@fishcreekcampground.com, Season: 5/1 to Mid October,

Owner/Manager: Bob Polomis & Annie Yang, Driving Directions: from Hwy 42 to Fish Creek. Right on Cty. Rd. F, 3/4 mile ahead on right, 2018 Rate Range \$28 - \$34

Quiet Family Campground

Sites and Services: 80 Total Sites, 71 Water/Elec Hookups, 26 Pull Throughs, 27 Seasonal Sites, 53 Overnight Sites, Dump station, Free showers, Laundry, WIFI/Hot Spots, Wood for sale, Credit cards accepted

Recreation: Playground, Pavilion/rec hall, Game room, Fish cleaning house, Basketball court, Shuffleboard

Nearby: Fish Creek, Peninsula State Park, Northern Sky Theater

Restrictions: Quiet Time: 10 PM to 7 AM

FOND DU LAC

BREEZY HILL CAMPGROUND FOND DU LAC/EDEN, N4177 Cearns

Lane, Fond Du Lac, 54937, 920-477-2300, www.breezyhillcamp.com,

Email: breezyhillcampground@gmail.com, Season: Year Round, Owner/Manager: Jon & Jennifer Wiltzius, Driving Directions: Take HWY 41 to Exit 92. Drive 1 1/2 miles East on CR B. Turn North on Cearns Lane by Breezy Hill

WACO Satisfaction Guarantee - Heated Pool, 2 Jumping Pillows,

2 Fishing-Ponds Catch+Release, Swimming Pond

Limited Accessibility for people with disabilities. Please call for specifics. Sites and Services: 170 Total Sites, 70 Full Hookups, 53 Water/Elec Hookups, 40 Pull Throughs, 47 Seasonal Sites, Dump station, Free showers, Offsite storage, LP gas, Groceries, Laundry, Snack bar, WIFI/Hot Spots, Wood for sale, ATM, Credit cards accepted

Recreation: Swimming pool, Swimming beach, Pond, Playground, Pavilion/rec hall, Game room, Wagon rides, Jumping pillow, Outdoor movies, Fishing, Bait, Trails, Themed weekends, Planned activities, Catch & Release Fishing/Ponds - 2

To Rent: Sleeping cabins, Rentals w/bathroom, Pedal carts

Nearby: EAA Air Venture, Lakeside Park (Walleye Weekend), Kettle Moraine

Restrictions: Quiet Time: 10:00 PM - 8:00 AM, Pets on leash **GPS Coordinates:** Lat: 43°689265 Long 88°411578

FREMONT

BLUE TOP RESORT AND CAMPGROUND, 1460 Wolf River Drive, Fremont, 54940, Phone 920-446-3343, www.bluetopresort.com, Season: April 15 - October 31, Owner/Manager: Ron & Debby Gramer, Driving Directions: Hwy 41 North to Hwy 45 North on Hwy 10 West to Hwy 110 West, 11/2 miles past Fremont Bridge, 2018 Rate Range \$24.00 - \$34.00

WACO Satisfaction Guarantee - Grassy, Shady, Lake side, clean

Sites and Services: 60 Total Sites, 8 Water/Elec Hookups, 16 Elec Only Hookups, 4 Pull Throughs, 34 Seasonal Sites, 26 Overnight Sites, Dump station, Free showers, Offsite storage, Laundry, WIFI/Hot Spots, Wood for sale

Recreation: Swimming beach, Pond, Playground, Fishing, Bait, Boat launch, Fish cleaning house, Horseshoes, Basketball, Sand Volleyball

To Rent: Housekeeping rentals, Motorized watercraft, 5 Cottages-Sleep 2-7

Nearby: Golf Course, Tubing, Petting Zoo Restrictions: Quiet Time: 11:00 PM - 8:00 AM

YOGI BEARS JELLYSTONE FREMONT, E6506 Hwy 110, PO Box 497, Fremont, 54940, **920-446-3420**, **800-258-3315**, Fax: 920-446-3450,

www.fremontjellystone.com, Email: fremontrv_mgr@equitylifestyle.com, Season: Mid April to Mid October, Owner/Manager: Christina, Driving Directions: from Appleton, go 22 miles W on US Hwy 10,

2018 Rate Range - Campsite prices vary

WACO Satisfaction Guarantee - On beautiful Partridge Lake

Limited Accessibility for people with disabilities. Please call for specifics.

Sites and Services: 320 Total Sites, 88 Full Hookups, 155 Water/Elec Hookups, 40 Pull Throughs, 57 Seasonal Sites, 218 Overnight Sites, Dump station, Free showers, Offsite storage, LP gas, Groceries, Laundry, Restaurant/bar, Snack bar, WIFI/ Hot Spots, Wood for sale, Credit cards accepted

Recreation: Swimming pool, Pond, 300' Slide, Playground, Pavilion/rec hall, Game room, Wagon rides, Outdoor movies, Fishing, Bait, Boat launch, Fish cleaning house, Trails, Themed weekends, Planned activities

To Rent: Sleeping cabins, Rentals w/bathroom, Rentals w/kitchenette, Rentals ADA compliant, Motorized watercraft, Non-motorized watercraft, Golf carts, Housekeeping cottages with full bathroom, Pontoons, Ask about our pet friendly rental units Nearby: Wolf River tubing, golf courses, canoe trips

Restrictions: Reservations Required, Quiet Time: 11:00 PM to 8:00 AM, 2 night minimum-Holiday 3 night, No Smoking in rental units - See Ad Pages 46 & 47

GLENBEULAH

WESTWARD HO RV RESORT & CAMPGROUND.

N5456 Division Rd, Glenbeulah, 53023, 920-234-0133, (248) 327-2367,

www.westwardhocampresort.com, Email: westwardho@suncommunities.com, Season: Mid April to Mid Oct, Owner/Manager: Tiffanie Butzen, Driving Directions: from Fond du Lac, 18 miles E on Hwy 23, S on Cty G, E on Cty T, 2018 Rate Range \$31 - \$57

WACO Satisfaction Guarantee - Cabins, VIP, Rustic

Limited Accessibility for people with disabilities. Please call for specifics.

Sites and Services: 322 Total Sites, 12 Full Hookups, 99 Water/Elec Hookups, 3 Pull Throughs, 200 Seasonal Sites, 110 Overnight Sites, Dump station, Free showers, LP gas, Groceries, Laundry, Public phone, Restaurant/bar, Snack bar, Worship service, Wood for sale, ATM, Credit cards accepted

Recreation: Swimming pool, Playground, Pavilion/rec hall, Game room, Outdoor movies, Trails, Themed weekends, Planned activities, Petting Farm, Saturday entertainment, Liquor Bar, Miniature Golf

To Rent: Sleeping cabins Rentals w/bathroom Rentals w/kitchenette Cabins

Nearby: Wade House, EAA, Ice Age Museum

Restrictions: Quiet Time: 11pm-8am, No pets in VIP Rentals

GREEN LAKE

GREEN LAKE CAMPGROUND, W2360 Hwy 23, Green Lake, 54941,

920-294-3543, Fax: 920-294-0650, www.greenlakecampground.com,

Email: camp@greenlakecampground.com, Season: 4/13-10/21, Owner/Manager: Rick Pierce/Greg, Driving Directions: 1 mile W of Green Lake on Hwy 23, 2018 Rate Range \$52-\$64

WACO Satisfaction Guarantee - Nine hole golf course

Sites and Services: 350 Total Sites, 19 Full Hookups, 132 Water/Elec Hookups, 15 Pull Throughs, 195 Seasonal Sites, Dump station, Free showers, LP gas, Groceries, Laundry, Public phone, Cable/tv/hookup, WIFI/Hot Spots, Wood for sale, ATM, Credit cards accepted

Recreation: Swimming beach, Pond, Playground, Pavilion/rec hall, Wagon rides, Outdoor movies, Fishing, Bait, Trails, Themed weekends, Planned activities, Nine-Hole Golf Course, Four swimming pools

To Rent: Sleeping cabins, Rentals w/bathroom, Rentals w/kitchenette, Paddle Boards, Mini Golf

Nearby: 7 boat landings, 3 golf courses, excellent restaurants

Restrictions: Quiet Time: 11 PM

GRESHAM

ANNIE'S CAMPGROUND, W12505 Roosevelt Road, Gresham, 54128,

715-787-3632, www.anniescampground.com, Email: ann@anniescampground. com, Season: Year Round, Owner/Manager: Ann M. Retzlaff, Driving Directions: halfway between Green Bay and Wausau, 2 miles North of Hwy 29 between Tilleda & Gresham on Roosevelt Road, 2018 Rate Range \$15 - \$46

WACO Satisfaction Guarantee - Year Round, Spacious, Cabins

Sites and Services: 128 Total Sites, 84 Water/Elec Hookups, 28 Pull Throughs, 58 Seasonal Sites, 84 Overnight Sites, Dump station, Free showers, Offsite storage, LP gas, Groceries, Laundry, Public phone, Restaurant/bar, Snack bar, WIFI/Hot Spots, Wood for sale, ATM, Credit cards accepted

Recreation: Swimming beach, Pond, Playground, Pavilion/rec hall, Game room, Wagon rides, Jumping pillow, Outdoor movies, Space ball, Fishing, Bait, Trails, Snowmobile trails, Themed weekends, Planned activities, Indoor playground waterfall, Petting Zoo, Inflatable waterpark

To Rent: Sleeping cabins, Rentals w/bathroom, Rentals w/kitchenette, Rentals ADA compliant, Non-motorized watercraft, Pedal carts, Golf carts, Swimming, Pond, Inflatables

Nearby: Whitewater, Rafting, North Star Casino, 3 Golf Courses

Restrictions: Quiet Time: 11 PM - 8 AM

GPS Coordinates: N44° 50.363 W 088° 52.796 - See Ad Pages 64 & IBC

IOLA PINES CAMPGROUND, INC., 100 Fairway Dr., Iola, 54945,

715-445-3489, www.iolapines.com, Season: 5/1-11/30,

Owner/Manager: Eugene & Kristie Corazalla, Driving Directions: from Iola, County G & J, East 1/2 miles, 2018 Rate Range \$22 - \$30

WACO Satisfaction Guarantee - Shaded and open sites.

Sites and Services: 80 Total Sites, 2 Full Hookups, 78 Water/Elec Hookups, 3 Pull Throughs, 30 Seasonal Sites, 50 Overnight Sites, Dump station, Free showers, Groceries, WIFI/Hot Spots, Wood for sale

Recreation: Swimming pool, Playground, Pavilion/rec hall, Game room, Outdoor movies, Snowmobile trails, Themed weekends, Planned activities

Nearby: Fishing, Golf, Dining Restrictions: Quiet Time: 11:00PM

KEWAUNEE

KEWAUNEE RV & CAMPGROUND, LLC, 333 Terragua Drive, Kewaunee, 54216, **920-388-4851, 800-274-9684, www.kewauneerv.com,** Season: 5/1- First Weekend in October, Owner/Manager: Kelly & Michael Remme, Driving Directions: from Kewaunee, N on Hwy 42 1.2 miles, left side (W), 2018 Rate Range \$20 - \$45 WACO Satisfaction Guarantee - Large pull thru sites

Sites and Services: 74 Total Sites, 50 Full Hookups, 24 Water/Elec Hookups, 64 Pull Throughs, 24 Seasonal Sites, 50 Overnight Sites, Dump station, Free showers, Offsite storage, LP gas, Laundry, WIFI/Hot Spots, Wood for sale

Recreation: Swimming pool, Playground, Game room, Barrel Train Rides

To Rent: Sleeping cabins, 4 Sleeping Cabins

Nearby: Green Bay, Door County, Manitowoc/Two Rivers

Restrictions: Quiet Time: 11 PM - 7 AM

MAPLE VIEW CAMPSITES, N1267 Norman Road, Kewaunee, 54216, 920-776-1588, Fax: 920-776-1009, www.mapleviewcampground.com, Season: 5/1-10/15, Owner/Manager: Stan & Joyce LaCrosse, Driving Directions: from Kewaunee, 5 miles S on Hwy 42, then 3 miles W on Hwy G to Norman, left 500'S on Norman Rd, 2018 Rate Range \$28 - \$50

WACO Satisfaction Guarantee

Limited Accessibility for people with disabilities. Please call for specifics.

Sites and Services: 100 Total Sites, 25 Full Hookups, 65 Water/Elec Hookups, 5 Pull Throughs, 50 Seasonal Sites, 45 Overnight Sites, Dump station, Free showers, Offsite storage, Laundry, Wood for sale

Recreation: Swimming beach, Pond, Playground, Pavilion/rec hall, Wagon rides, Fishing

To Rent: Sleeping cabins, Non-motorized watercraft, Pedal carts

Nearby: Lake Michigan boat launch & fishing, Bay Beach Wildlife Sanctuary and Amusement Park, Lambeau Field

Restrictions: Quiet Time: 11:00pm

KINGSTON

GRAND VALLEY CAMPGROUND, W5855 County Rd Bh, Dalton, 53926, 920-394-3643, www.grandvalleycampground.com,

Email: info@grandvalleycampground.com, Season: 4/1 to 11/30, Owner/Manager: The Stefan Family, Driving Directions: 2 1/2 miles W of Kingston on Cty B, or 5 miles S of Montello on Hwy 22, then 7 1/2 miles E on Cty B,

2018 Rate Range \$37.00 - \$42.00

WACO Satisfaction Guarantee - Wooded grassy sites

Sites and Services: 221 Total Sites, 152 Seasonal Sites, 69 Overnight Sites, Dump station, Free showers, LP gas, Groceries, Laundry, Snack bar, WIFI/Hot Spots Wood for sale Credit cards accepted

Recreation: Swimming pool, Swimming pond, Two playgrounds, Pavilion/rec hall, Game room, Wagon rides, Fishing, Bait, Themed weekends, Planned activities, Mini Golf, Horseshoes, Volleyball, Basketball, Shuffleboard, GaGa Ball To Rent: Rental units, Pedal carts

Nearby: Grand River Marsh Wildlife Refuge, Princeton flea market, Green Lake Restrictions: Quiet Time: 10:30 PM to 8:00 AM, No Fireworks - See Ad Page 38

MANAWA

BEAR LAKE CAMPGROUND, N4715 Hwy 22-110, Manawa, 54949, 920-596-3308, Fax: 920-596-BEAR, www.bearlakecampground.com,

Email: bearlkcg@wolfnet.net, Owner/Manager: Bridget Conroy-Bailey & Ryan Conroy, Driving Directions: 10 miles E of Waupaca on Hwy 22-110, 2018 Rate Range \$25 - \$35

WACO Satisfaction Guarantee - Lakeside, 100% shaded

Sites and Services: 200 Total Sites, 10 Pull Throughs, 60 Seasonal Sites, Dump station, Pay showers, Offsite storage, Groceries, Laundry, Restaurant/bar, Snack bar, Wood for sale, ATM, Credit cards accepted

Recreation: Swimming beach, Playground, Ball diamond, Game room, Fishing, Bait, Boat launch, Themed weekends

To Rent: Non-motorized watercraft, Row Boats, Paddle Boats

Nearby: Tubing-canoeing, fine dining

Restrictions: Reservations Required, Quiet Time: 11:00 PM





MARION

FARMER GENE'S CAMPGROUND LLC, N11301 Kinney Lake Road, Marion, 54950, 715-754-5900, Fax: 715-754-5793, www.farmergenescampground.com, Email: info@farmergenescampground.com, Season: Year Round, Owner/Manager: Gene Gagas/Brenda Zdroik,

WACO Satisfaction Guarantee - Full Service Campground

Limited Accessibility for people with disabilities. Please call for specifics.

Sites and Services: 500 Total Sites, 500 Water/Elec Hookups, 315 Seasonal Sites, 185 Overnight Sites, Dump station, Pay showers, LP gas, Laundry, Restaurant/bar, Snack bar, WIFI/Hot Spots, Wood for sale, ATM, Credit cards accepted

Recreation: Swimming pool, Swimming beach, Playground, Wagon rides, Fishing, Bait, Boat launch, Snowmobile trails, Themed weekends, Planned activities, Free Kayaks, Boats, Bikes, Canoes, Activities

To Rent: Sleeping cabins, Non-motorized watercraft, Pedal carts, Golf carts

Nearby: Shawano, Waupaca, Stevens Point, Wausau Restrictions: Quiet Time: 11:00pm - 8:00am

NEW LONDON

HUCKLBERRY ACRES CAMPGROUNDS, E9005 Hucklberry Lane,

New London, 54961, 920-982-4628, 800-232-4628,

Email: hucklberrye9005@hotmail.com, Owner/Manager: Holly & Jessie Holtz, Driving Directions: from Appleton, take 96 to Readfield, turn R on W; from Milwaukee, 41 to 45 N turn left on 96 to Readfield, turn R on W; from Green Bay, 54 to 45 S, 2018 Rate Range \$28 - \$35

WACO Satisfaction Guarantee - Large grassy sites

Limited Accessibility for people with disabilities. Please call for specifics.

Sites and Services: 176 Total Sites, 8 Pull Throughs, 110 Seasonal Sites, Dump station, Free showers, Groceries, Restaurant/bar, Snack bar, Wood for sale, ATM, Credit cards accepted

Recreation: Swimming beach, Pond, Pavilion/rec hall, Game room, Fishing, Trails, Snowmobile trails

Nearby: EAA, Golf courses, Wolf River trips

Restrictions: Reservations Required, Quiet Time: 12 PM, No cancellations on holiday weekends, 3-day minimum, 1 night deposit on Credit Card- 3 day cancellation, 2-day minimum on weekends

WOLF RIVER CAMPGROUND, E8041 Cty Rd X, New London, 54961,

920-982-2458, Fax: 920-982-6122, www.wolfrivertrips.com,

Email: mrfwolfriver@gmail.com, Season: 4/15 to 10/15, Owner/Manager: Gary Flease, Mark Flease, Janet Koplien, Driving Directions: from New London take Cty X to Hwy 54W, turn S at Pine Tree Supper Club, 2018 Rate Range \$31.00 - \$41.00

WACO Satisfaction Guarantee - Mostly wooded, many activities

Sites and Services: 232 Total Sites, 40 Pull Throughs, 48 Seasonal Sites, Dump station, Pay showers, Laundry, Restaurant/bar, Snack bar, Wood for sale, ATM, Credit

Recreation: Swimming beach, Pond, Playground, Pavilion/rec hall, Game room, Fishing, Boat launch, Trails, Tubing, Canoeing, Float trips, Kayaks

To Rent: Tubes, Canoes, kayaks

OSHKOSH

CIRCLE R CAMPGROUND, 1183 Old Knapp RD, Oshkosh, 54902

920-235-8909, Fax: 920-235-8925, www.circle-r-camp.com,

Email: info@circle-r-camp.com, Season: 5/1 to 10/15, Owner/Manager: Randy Streblow, Driving Directions: Off of Hwy 41 Exit 113 Go East 1 mile on "N" turn South 1 1/4 mile on Old Knapp Rd

Limited Accessibility for people with disabilities. Please call for specifics.

Sites and Services: 125 Total Sites, 40 Full Hookups, 85 Water/Elec Hookups, 30 Elec Only Hookups, 22 Pull Throughs, 40 Seasonal Sites, 85 Overnight Sites, Dump station, Free showers, Offsite storage, LP gas, Laundry, Restaurant/bar, Snack bar, WIFI/ Hot Spots, Wood for sale, ATM, Credit cards accepted

Recreation: Playground, Pavilion/rec hall, Game room, Fishing nearby, Special **Events Welcome**

Nearby: EAA, CUSA, & RUSA Restrictions: Quiet Time: 11:00 PM

HICKORY OAKS FLY-IN AND CAMPGROUND, 3485 Vinland Rd,

Oshkosh, 54901, 920-235-8076, www.hickoryoakscampground.com,

Email: hickoryoaks@gmail.com, Season: 5/1 to 11/1, Owner/Manager: Robert Gallinger, Driving Directions: Exit 120 Algoma south to roundabout and left on Fernau, 1 mile to Vinland St, left 1/4 mile, 2018 Rate Range \$26 - \$35

WACO Satisfaction Guarantee - Shaded and open sites

Limited Accessibility for people with disabilities. Please call for specifics.

Sites and Services: 77 Total Sites, 30 Water/Elec Hookups, 2 Elec Only Hookups, 3 Pull Throughs, 4 Seasonal Sites, 73 Overnight Sites, Dump station, Free showers, Offsite storage, LP gas, Laundry, Public phone, WIFI/Hot Spots, Wood for sale, Credit cards accepted

Recreation: Swimming beach, Pond, Pavilion/rec hall, Fishing, Trails

To Rent: Sleeping cabins, Rentals w/bathroom, Rentals w/kitchenette, Non-motorized watercraft, Tubes

Nearby: EAA museum, Lifefest, state bike trail

Restrictions: Quiet Time: 10:30 PM - 7 AM, No Fireworks

GPS Coordinates: N44°03′43.8″W88°33′27.1″

East Wisconsin Waters • 2018

KALBUS COUNTRY HARBOR, INC., 5309 Lake Rd, Oshkosh, 54902,

920-426-0062, Fax: 920-426-4162, www.kalbuscountryharbor.com,

Email: kchinc@charter.net, Season: 5/1 to 10/31, Owner/Manager: Gerald L Kalbus, Driving Directions: From: 41 - exit #113 East to end of road (south) 1.6 miles to sign follow signs, just off Hwy 45, 2018 Rate Range \$25 - \$55

WACO Satisfaction Guarantee - Lakeside, semi-wooded, grassy, gravel-sites Sites and Services: 83 Total Sites, 8 Full Hookups, 53 Water/Elec Hookups, 10 Elec Only Hookups, 15 Pull Throughs, 18 Seasonal Sites, Dump station, Pay showers, Offsite storage, LP gas, Laundry, WIFI/Hot Spots, Wood for sale, Credit cards accepted

Recreation: Swimming beach, Fishing, Boat launch, Fish cleaning house

To Rent: Rentals w/bathroom

Nearby: EAA Air Museum, Country USA, Lifefest

Restrictions: Quiet Time: 11:00 PM

SLEEPY HOLLOW FARM CAMPGROUND, 1679 W. Waukau Ave,

Oshkosh, 54902, 877-438-6531, www.sleepyhollowfarm.com,

Email: info@sleepyhollowfarm.com, Season: 5/1 to 10/15, Owner/Manager: Jeff Bartels, Driving Directions: Exit off Hwy 41 on Hwy 44, East Frontage Rd south to W. Waukau Ave, 2018 Rate Range \$28.00- \$75.00

Sites and Services: 199 Total Sites, 48 Full Hookups, 130 Water/Elec Hookups, 26 Pull Throughs, 20 Seasonal Sites, Dump station, Pay showers, Offsite storage, Laundry, Restaurant/bar, WIFI/Hot Spots, Wood for sale

Recreation: Pond, Pavilion/rec hall, Trails To Rent: Sleeping cabins, Rentals w/bathroom Nearby: EAA Museum, Outlet Malls, Lake Winnebago Restrictions: Quiet Time: 10pm - 7am except for special events

PLYMOUTH

PLYMOUTH ROCK CAMPING RESORT, N7271 Lando St, Plymouth, 53073, 920-892-4252, 888-892-4252, Fax: 920-893-8452, www.plymouthrock-resort.

com, Email: plymouthrock@equitylifestyle.com, Season: 4/15 to 10/15, Manager: Christina, Driving Directions: from Milwaukee I-43 N to Hwy 57 (exit 97) to Plymouth, exit 23 W to Hwy 67, N 3 miles, 2018 Rate Range - Campsite prices vary

Wooded, clean, organized activities

Sites and Services: 660 Total Sites, 27 Full Hookups, 154 Water/Elec Hookups, 9 Water Only Hookups, 42 Pull Throughs, 431 Seasonal Sites, 160 Overnight Sites, Dump station, Free showers, Groceries, Laundry, Cable/tv/hookup, Restaurant/bar, WIFI/ Hot Spots, Wood for sale, Credit cards accepted

Recreation: Swimming pool, Playground, Ball diamond, Game room, Outdoor movies, Fishing, Bait, Themed weekends, Dance hall, Live entertainment-Holiday

To Rent: Sleeping cabins, Rentals w/bathroom & kitchens, Non-motorized watercraft, Golf carts, Ask about our pet friendly rental units Nearby: Kettle Moraine Trail, Elkhart Lake, and Road America

Restrictions: Quiet Time: 11 PM - 8 AM, No Smoking in rental units

See Ad Page 46 & 47

REDGRANITE

FLANAGANS PEARL LAKE CAMPSITES, W4585 S. Pearl Lake Rd.,

Redgranite, 54970, 920-566-2758, www.pearllakecampsite.com,

Email: pcflanagan@centurytel.net, Season: 4/15 to 10/15, Owner/Manager: Pat & Dianne Flanagan, Driving Directions: 3 miles N of Redgranite on Cty Trk EE, 2018 Rate Range \$25 - \$36

WACO Satisfaction Guarantee - Large relaxing shaded sites

Sites and Services: 250 Total Sites, 80 Water/Elec Hookups, Dump station, Free showers, Groceries, Laundry, Restaurant/bar, Snack bar, WIFI/Hot Spots, Wood for sale, ATM, Credit cards accepted

Recreation: Swimming beach, Pond, Playground, Ball diamond, Pavilion/rec hall, Game room, Planned activities

Nearby: Fishing, golf courses, fine dining - See Ad Page 43

REEDSVILLE

CAMP 10 CAMPGROUND LLC, 18279 Us Hwy 10, Reedsville, 54230,

920-754-4142, www.camp10campgroundllc.com,

Email: camp10campground@gmail.com, Season: 4/12 to 8/22, Owner/Manager: Dan and Kristy Kalies, Driving Directions: 10 miles W of I-43 on Hwy 10 or 1.3 miles E of W on Hwy 10, 2018 Rate Range \$30.00-\$50.00

Sites and Services: 89 Total Sites, 50 Seasonal Sites, 39 Overnight Sites, Dump station, Pay showers, LP gas, Laundry, WIFI/Hot Spots, Wood for sale, ATM, Credit cards accepted

Recreation: Swimming beach, Pond, Pavilion/rec hall, Game room, Mini Golf

To Rent: Rentals w/bathroom Nearby: Fishing, Casino, Ferry

Restrictions: Quiet Time: 11:00 PM - 8:00 AM - See Ad Page 36

Come see for yourself... camp WACO today!

Like us on Facebook and get a chance to win \$50 in WALO certificates good at any WALO Campground. Winners picked monthly!

PINE GROVE CAMPGROUND, LLC, N5999 Campground Rd, Shawano, 54166, 715-787-4555, www.pinegrovecampgroundwis.com,

Email: pinegrovewis@frontiernet.net, Season: April 15 - Oct 31, Owner/Manager: Russ Zirbel, Driving Directions: 13 miles West of Shawano, 1/2 mile North of Hwy 29, 2018 Rate Range 40 - \$46 Seasonal - \$2000-\$2300

WACO Satisfaction Guarantee - Shaded, Family Oriented

Sites and Services: 251 Total Sites, 18 Full Hookups, 87 Water/Elec Hookups, 146 Seasonal Sites, 105 Overnight Sites, Dump station, Pay showers, Offsite storage, LP gas, Groceries, Laundry, Restaurant/bar, WIFI/Hot Spots, Wood for sale, ATM Recreation: Swimming pool, Swimming beach, Pond, Playground, Pavilion/rec hall, Game room, Wagon rides, Outdoor movies, Skate park, Fishing, Bait, Themed weekends, Planned activities, Blow up water slide, Bouncy house, Blow up archery, Basketball, Lake tovs, Tiki hut

To Rent: Sleeping cabins, Rentals w/bathroom, Rentals w/kitchenette, Non-motorized watercraft, Pedal carts, Golf carts

Nearby: 3 Large Casinos, Shawano Lake for great boating and fishing, Golfing Restrictions: Reservations Required, Quiet Time: 11:00 PM, 2 night minimum on weekends

GPS Coordinates: Long:44°8065 Lat:88°8695

BEACH HARBOR RESORT AND CAMPGROUND, 3662 N Duluth

Avenue, Sturgeon Bay, 54230, 920-559-2628, 920-743-3191, Fax: 920-746-4049,

www.waterfrontdoorcounty.com, Email: stay@beachharborresort.com, Owner/

Manager: Jon & Patti Hanson, 2018 Rate Range \$49 - \$179

Sites and Services: 12 Total Sites, 12 Overnight Sites, Restaurant/bar, WIFI/Hot

Spots, Wood for sale, ATM

Recreation: Swimming beach, Boat launch, Fish cleaning house, Trails

To Rent: Sleeping cabins, Motorized watercraft

Nearby: Waterfront Marys Bar and Grill, Door County Boat Rental, Potowatomi

State Park

HARBOUR VILLAGE RESORT, 5840 Hwy 42 North, Sturgeon Bay, 54235,

920-743-0274, Fax: 920-743-7805, www.harbourvillageresort.net,

Email: info@harbourvillageresort.net, Season: May - October, Manager: Judy, Driving Directions: on 42, right after you enter Carlsville,

2018 Rate Range Public overnight Rate\$28-\$70 Rental Units \$95-\$180

WACO Satisfaction Guarantee - Beautiful Door County Resort

Sites and Services: 200 Total Sites, 70 Water/Elec Hookups, 10 Pull Throughs, 120 Seasonal Sites, 70 Overnight Sites, Dump station, Free showers, Offsite storage, LP gas, Groceries, Laundry, Public phone, Snack bar, WIFI/Hot Spots, Wood for sale, ATM, Credit cards accepted

Recreation: Swimming pool, Swimming beach, Pond, Playground, Ball diamond, Pavilion/rec hall, Wagon rides, Jumping pillow, Space ball, Skate park, Fishing, Bait, Trails, Themed weekends, Planned activities, Waterslides, Activity pool, Swimming

To Rent: Rentals w/bathroom, Rentals w/kitchenette, Pedal carts, Golf carts, Bikes

Nearby: Door County Winery, Door County Shops, Washington Island

Restrictions: Quiet Time: 11:00 PM - 8:00 AM





N550 Gannon Road Lodi, WI 53555 (608) 592-5607

www.crystallakecampground.com

One of the Best Campgrounds in Wisconsin!

Amenities Include: Fishing, Swimming, Boating on 700 acre lake * 300' Sandy Beach * Land & Water Toys * Olympic Size Swimming Pool * Planned Activities

There is simply a resort for everyone with Crystal Lake RV Park.



langans for all







Located 3 miles North of Redgranite on County Trunk EE. Reservations are highly suggested.

Our Facilities:

- Large shaded W/E sites
- Wilderness sites
- Filtered/treated sand bottom pond
- Clean, sandy playground & bathing beach
- Convenience store
- Large modern arcade
- Snack, beer bar
- Entertainment
- Clean Flush Toilets & Showers
- Volleyball court
- 6 Horseshoe pits
- Softball diamond
- Mini golf

Nearby:

- 3 champioship golf courses
- Fine dining
- 600 acres of public hunting & fishing land
- Scuba diving
- E.A.A. Convention

email: pcflanagan@centurytel.net











TRANQUIL TIMBERS CAMPING RESORT, 3668 Grondin Rd,

Sturgeon Bay, 54235, 920-743-7115, 877-362-6236, Fax: 920-746-0804,

www.tranquiltimbers.com, Email: tranquiltimbers@equitylifestyle.com, Season: 5/1 to 10/31, Owner/Manager: Jackie Ginter, Driving Directions: from Green Bay 35 miles North on Hwy 57, 3 miles past 42/57 Jct, turn left on County Rd PD, go 2 miles, turn right on C to Grondin Road, turn left 3/4 mile,

2018 Rate Range - Campsite prices vary

WACO Satisfaction Guarantee - Mostly wooded, many activities

Limited Accessibility for people with disabilities. Please call for specifics.

Sites and Services: 276 Total Sites, 12 Full Hookups, 265 Water/Elec Hookups, 4 Pull Throughs, 195 Seasonal Sites, 70 Overnight Sites, Dump station, Free showers, Offsite storage, Laundry, Public phone, WIFI/Hot Spots, Wood for sale, Credit cards

Recreation: Swimming pool, Playground, Pavilion/rec hall, Game room, Wagon rides, Outdoor movies, Trails, Themed weekends, Planned activities, Wading pool To Rent: Sleeping cabins, Rentals w/bathroom, Rentals w/kitchenette, Ask about our pet friendly rental units, Pedal carts

Nearby: Great fishing, Potawatomi State Park, Door County Restrictions: Quiet Time: 11 PM to 8 AM, No pets in buildings/Rental Units, No

Smoking in rental units

GPS Coordinates: 44°847898 N - 87°404561 W - See Ad Pages 46 & 47

YOGI BEAR'S JELLYSTONE PARK CAMP-RESORT DOOR COUNTY

3677 May Rd, Sturgeon Bay, 54235, 920-743-9001, www.doorcountyjellystone. com, Email: camp@doorcountyjellystone.com, Season: 5/19 to 9/4, Owner/Manager: Jim & Jill Kavicky, Driving Directions: from North Hwy 57-42, left on MM, left Cty C, right on Cty SB to May Rd -Follow Signs, 2018 Rate Range \$38.00 - \$58.00

WACO Satisfaction Guarantee - First Jellystone Park, 48th Year

Limited Accessibility for people with disabilities. Please call for specifics.

Sites and Services: 275 Total Sites, 18 Full Hookups, 252 Water/Elec Hookups, 9 Pull Throughs, 100 Seasonal Sites, 175 Overnight Sites, Dump station, Free showers, Offsite storage, LP gas, Groceries, Laundry, Snack bar, WIFI/Hot Spots, Worship service, Wood for sale, ATM, Credit cards accepted

Recreation: Swimming pool, Playground, Ball diamond, Pavilion/rec hall, Game room, Outdoor movies, Themed weekends, Planned activities, Pool Table, Ping Pong, DJ Saturday Nights

To Rent: Rentals w/bathroom, Pedal carts

Nearby: Sand beaches, boating & fishing, fish boils Restrictions: Quiet Time: 10:30 PM-7:00 AM-Pets on Leash

GPS Coordinates: Lat:44.8480 Long:87.5000

TILLEDA

TILLEDA FALLS CAMPGROUND, W13165 County RD D, Tilleda, 54978, 715-787-4143, www.tilledafalls.com, Email: camp@tilledafalls.com, Season: 5/1 to 10/31, Owner/Manager: Paul & Rachel Janda, Driving Directions: 15 miles W of Shawano on Hwy 29, then 1 mile North on Cty Rd D, 2015 Rate Range \$25-\$42 Riverside, semi-wooded

Limited Accessibility for people with disabilities. Please call for specifics.

Sites and Services: 45 Total Sites, 39 Water/Elec Hookups, 24 Seasonal Sites, 23 Overnight Sites, Dump station, Pay showers, Groceries, Public phone, Restaurant/ bar, Snack bar, WIFI/Hot Spots, Wood for sale, Credit cards accepted

Recreation: Swimming beach, Pond, Playground, Game room, Fishing, Bait, Themed weekends, Planned activities, Crawfish Races

To Rent: Sleeping cabins, Non-motorized watercraft, Pedal carts, Fishing Poles, Rental House

Nearby: Whitewater rafting, State bike trail, Casino

Restrictions: Quiet Time: 11 PM- 8 AM - See Ad Pages 64 & IBC

TWO RIVERS

VILLAGE INN ON THE LAKE HOTEL & RV PARK, 3310 Memorial Drive,

Two Rivers, 54241, 920-794-8818, Fax: 920-794-1797, www.villageinnwi. com, Email: info@villageinnwi.com, Season: 4/1 to 11/1, Owner/Manager: Alisa Bauknecht, Driving Directions: 35 miles South of Green Bay-90 miles North of Milwaukee,

2018 Rate Range \$35.00 - \$50.00

WACO Satisfaction Guarantee - Overlooking Lake Michigan

Sites and Services: 24 Total Sites, 24 Full Hookups, 12 Pull Throughs, Free showers, Laundry, Snack bar, WIFI/Hot Spots, Wood for sale, ATM, Credit cards accepted Recreation: Indoor pool, Swimming pool, Playground, Game room, Trails, Mini Golf

Nearby: Lakshore Activities & Events, Lambeau Field, Mariner's Trail

Restrictions: Quiet Time: 10:00 PM, No Tents

WASHINGTON ISLAND

WASHINGTON ISLAND CAMPGROUND, 745 Eastside Rd, Washington

Island, 54246, 920-847-2622, www.washingtonislandcampground.com, Email: info@washingtonislandcampground.com, Season: May to Oct,

Owner/Manager: Mike Stults, Driving Directions: 5 miles from ferry dock, once off the ferry take Lobdells Pt Rd, 2018 Rate Range \$26 - \$40

WACO Satisfaction Guarantee - All sites in woods

Sites and Services: 94 Total Sites, 40 Water/Elec Hookups, 1 Pull Throughs, 7 Seasonal Sites, Dump station, Free showers, Laundry, WIFI/Hot Spots, Wood for sale, ATM, Credit cards accepted

Recreation: Swimming beach, Pond, Playground, Fish cleaning house, Mini-Golf, Swimming Pond w/Sand Beach & Inflatable Toys

To Rent: Sleeping cabins, Rentals w/bathroom, Rentals w/kitchenette

Nearby: Beaches, restaurants, Island location Restrictions: Quiet Time: 10:30 PM - 8:00 AM

WAUPACA

DEERHAVEN CAMPGROUND, N3185 Butts Dr., Waupaca, 54981,

715-256-1412, www.deerhavencampground.com, Email: dhaven@charter.net, Season: 4/1 to 10/31, Owner/Manager: Joel & Virginia Minton, Driving Directions: from intersection Hwy 10 & 54 W, 1 mile, 2nd road to right, 2nd driveway on left, 2018 Rate Range \$22.00 - \$37.00

WACO Satisfaction Guarantee - Small quiet campground

Sites and Services: 52 Total Sites, 2 Elec Only Hookups, 45 Seasonal Sites, 5 Overnight Sites, Free showers, Offsite storage, Laundry, Cable/tv/hookup, WIFI/Hot Spots, Wood for sale, Credit cards accepted

Nearby: Boat landing, shopping, swimming beach Restrictions: Reservations Required, Quiet Time: 11:00pm

WAUPACA S'MORE FUN CAMPGROUND, E2411 Holmes Rd.,

Waupaca, 54981, 715-258-8010, www.waupacasmorefuncampground.com, Email: waupacacamp@gmail.com, Season: 4/25 to 10/12, Owner/Manager: Craig & Tammy Meyer, Driving Directions: from Hwy 10 go S on Hwy 22, 1/4 mile to Western

Ave, then right on Western 1/4 mile to Holmes Rd, 2018 Rate Range \$36 and up

WACO Satisfaction Guarantee - Rolling hills, partly wooded

Limited Accessibility for people with disabilities. Please call for specifics.

Sites and Services: 115 Total Sites, 12 Full Hookups, 63 Water/Elec Hookups, 3 Pull Throughs, 40 Seasonal Sites, 75 Overnight Sites, Dump station, Free showers, LP gas, Groceries, Laundry, WIFI/Hot Spots, Wood for sale, Credit cards accepted

Recreation: Swimming pool, Playground, Game room, Fishing

To Rent: Sleeping cabins, Yurt

Nearby: Chain-O-Lakes, canoeing, tubing Restrictions: Quiet Time: 11:00 PM - 7:00 AM

GPS Coordinates: Lat44.343 Long 89.104 - See Ad This Page

WAUTOMA

LAKE OF THE WOODS, N9070 14th, Ave., Wautoma, 54982,

920-787-3601, 888-919-9109, Fax: 920-787-4743, www.lakeofthewoodswi.com,

Email: lakeofthewoods@diparks.com, Season: Year Round, Owner/Manager: Susan Scimeca, Driving Directions: from Wautoma take Hwy 22 South 8 miles, 1 mile West on Cty JJ, 1 mile South on 14th Ave, 2018 Rate Range \$49 and up

WACO Satisfaction Guarantee - Wooded year round facility

Limited Accessibility for people with disabilities. Please call for specifics.

Sites and Services: 300 Total Sites, 6 Full Hookups, 294 Water/Elec Hookups, 11 Pull Throughs, 210 Seasonal Sites, 75 Overnight Sites, Dump station, Free showers, LP gas, Groceries, Laundry, Public phone, Restaurant/bar, Snack bar, WIFI/Hot Spots, Wood for sale, ATM, Credit cards accepted

Recreation: Swimming pool, Swimming beach, Pond, Playground, Ball diamond, Pavilion/rec hall, Game room, Outdoor movies, Fishing, Bait, Trails, ATV trails, Themed weekends, Planned activities, Live entertainment, Outdoor movie theater, Tennis, Shuffleboard, Basketball, Horseshoes, Volleyball

To Rent: Sleeping cabins, Rentals w/bathroom, Rentals w/kitchenette, Housekeeping rentals, Golf carts, Canoes, Paddleboats

Nearby: Golf courses, horseback riding, bowling

Restrictions: Quiet Time: 11:00 pm-8:00am - See Ad This Page

EVERGREEN CAMPSITES & RESORT INC., W5449 Archer Lane, Wild Rose, 54984, 920-622-3498, 866-450-CAMP(2267), Fax: 920-622-3598, www.evergreencampsites.com, Email: evergreencampsites@gmail.com, Season: Year Round, Owner/Manager: Jim & Dawn Button, Driving Directions: from Wild Rose 5 miles East on "A", South on 24th to Archer Lane, 2018 Rate Range \$47.85

WACO Satisfaction Guarantee - Family oriented camping resort

Limited Accessibility for people with disabilities. Please call for specifics.

Sites and Services: 431 Total Sites, 332 Full Hookups, 431 Water/Elec Hookups, 431 Elec Only Hookups, 431 Water Only Hookups, 30 Pull Throughs, 292 Seasonal Sites, 140 Overnight Sites, Dump station, Pay showers, Offsite storage, LP gas, Groceries, Laundry, Restaurant/bar, Snack bar, WIFI/Hot Spots, Wood for sale, ATM, Credit cards accepted

Recreation: Swimming beach, Pond, Playground, Pavilion/rec hall, Game room, Wagon rides, Jumping pillow, Fishing, Bait, Boat launch, Trails, Snowmobile trails, Themed weekends, Planned activities, 2 Heated pools, Splash park, Waterslide, Train rides, Train depot

To Rent: Sleeping cabins, Rentals w/bathroom, Rentals w/kitchenette, Rentals ADA $compliant, Housekeeping\ rentals, Motorized\ watercraft, Non-motorized\ watercraft, Pedal$ carts, Golf carts, Waterfront cottages, RV pop-up, bikes

Nearby: Chain O'Lakes, golfing, horse back riding

Restrictions: Quiet Time: 10:00PM - 8:00AM, Fee for golf carts brought in GPS Coordinates: Lat:N44°10.3722 Long: WO89°10.231 - See Ad Page 3

OAKWOOD BAR - RESTAURANT & CAMPGROUND,

N5428 24th Avenue, Wild Rose, 54984, 920-622-4361, Fax: 920-267-3066,

www.oakwoodcampsites.com, Email: info@oakwoodcampsites.com, Season: Year Round, ManagerS: Richard Paulsen & Carol Neuser, Driving Directions: 40 miles W of the Fox River Valley, 5 miles E of Wild Rose, 2018 Rate Range \$25 - \$50

Seasonal sites, camping sites

Sites and Services: 103 Total Sites, Dump station, Pay showers, Laundry, Restaurant/bar, Snack bar, WIFI/Hot Spots, Wood for sale, ATM, Credit cards accepted

Recreation: Swimming pool, Pond, Playground, Pavilion/rec hall, Game room, Trails, Snowmobile trails, Planned activities, Band thru the Year, Fireworks, Auction twice a year, hay ride through out summer

To Rent: Cabins on Little Silver Lake

Nearby: Churches, Snowmobile Trails & Fishing

Restrictions: Quiet Time: 10:00 PM

ROSE'S ENCHANTED FOREST CAMPGROUND, LLC, W5695 S County

Road A, Wild Rose, 54984, 920-622-3500, Email: rosesefc@hotmail.com, Owner/Manager: Richard & Kim Rose

Located on Wilson Lake

Sites and Services: 67 Total Sites, 67 Water/Elec Hookups, 67 Seasonal Sites, Dump station,

Recreation: Swimming beach, Pavilion/rec hall

Nearby: Wilson Lake permits motorized watercraft and fishing.















Start your adventure NOW! (844) 819-4823





10-1-tours of the		_	
HIDDEN VALLEYS	Listing Page	Total Sites	See Ad Page
Alana Springs Campground, LLC, Richland Center	49	35	
Champions Riverside Resort, Galesville	49	176	50/51/53
Crazy Horse Campground, Brodhead	48	197	
Fireside Campground, Lone Rock	49	63	
Jellystone Park Warrens, Warrens	53	572	52
Leon Valley Campground, Sparta	52	125	
Neshonoc Lakeside Camp-Resort, West Salem	53	285	47
Pettibone RV Park & Campground, La Crosse	49	163	
Pheasant Ridge Resort, Melrose	49	25	
Sleepy Hollow Campground, Fountain City	48	23	
Tunnel Trail Campground, Wilton	53	80	
Whitetail Bluff Camp & Resort, LLC, Cassville	48	120	
Wisconsin Riverside Resort, Spring Green	52	190	53
Yogi Bear's Jellystone Park™- Bagley	48	180	

BAGLEY

YOGI BEAR'S JELLYSTONE PARK™- BAGLEY, 11354 Cty X, Bagley, 53801, 608-996-2201, www.jellystonebagley.com, Season: May to October, Owner/Manager: Samantha & Travis Love, Driving Directions: 15 miles S of Prairie du Chien and 1 mile N of Bagley on Cty X, 2018 Rate Range \$20.00 - \$52.00

WACO Satisfaction Guarantee - Shaded sites - Many activities

Limited Accessibility for people with disabilities. Please call for specifics.

Sites and Services: 180 Total Sites, 70 Full Hookups, 100 Water/Elec Hookups, 7 Pull Throughs, 79 Seasonal Sites, 101 Overnight Sites, Dump station, Free showers, LP gas, Groceries, Laundry, Public phone, Restaurant/bar, WIFI/Hot Spots, Wood for sale, ATM, Credit cards accepted

Recreation: Swimming pool, Playground, Pavilion/rec hall, Game room, Wagon rides, Jumping pillow, Outdoor movies, Space ball, Trails, ATV trails, Themed weekends, Planned activities, Activities Memorial Weekend to Labor Day Weekend To Rent: Sleeping cabins, Rentals w/bathroom, Rentals w/kitchenette, Pedal carts, Golf carts, Bikes

Nearby: Villa Louis, Cabela's, Lady Luck Casino Restrictions: Quiet Time: 10:30 pm - 8:00 am

BRODHEAD

CRAZY HORSE CAMPGROUND, N3201 Crazy Horse Lane, Brodhead, 53520, 608-897-8245, 608-897-2207, www.crazyhorsewi.com,

Email: info@crazyhorsewi.com, Season: 5/1 to 10/31, Owner/Manager: Jim & Roxanne Hanly, Driving Directions: from Hwy 11 to Cty Road F to Crazy Horse Lane,

WACO Satisfaction Guarantee - Clean Riverside Family Camping

Limited Accessibility for people with disabilities. Please call for specifics.

Sites and Services: 197 Total Sites, 10 Full Hookups, 16 Pull Throughs, 81 Seasonal Sites, 116 Overnight Sites, Dump station, Free showers, LP gas, Groceries, Laundry, Snack bar, WIFI/Hot Spots, Wood for sale, Credit cards accepted

Recreation: Swimming pool, Playground, Pavilion/rec hall, Wagon rides, Jumping pillow, Outdoor movies, Skate park, Fishing, Bait, Trails, Themed weekends, Planned activities, Tubing, Canoeing, Kayaking, Mini-Golf, Petting Zoo, Free WiFi at every site To Rent: Sleeping cabins, Rentals w/bathroom, Rentals w/kitchenette, Housekeeping rentals, Non-motorized watercraft, Tubes, Pedal carts

Nearby: Museum, cheese factory, bike trail Restrictions: Quiet Time: 11:00 PM-7:00 AM

CASSVILLE

WHITETAIL BLUFF CAMP & RESORT, LLC, 8973 Irish Ridge Rd,

Cassville, 53806, 608-725-5577, www.whitetailbluffcamp.com,

Email: camping@whitetailbluffcamp.com, Season: April to October, Owner/Manager: Michelle Herrig, Driving Directions: From Hwy 133, take County Rd N to Irish Ridge Rd., 2018 Rate Range \$24 - \$45

WACO Satisfaction Guarantee - Family Friendly Campground

Sites and Services: 120 Total Sites, 30 Full Hookups, 9 Water/Elec Hookups, 6 Elec Only Hookups, 10 Pull Throughs, 74 Seasonal Sites, 46 Overnight Sites, Dump station, Free showers, Offsite storage, LP gas, Laundry, Restaurant/bar, Snack bar, WIFI/ Hot Spots, Wood for sale, ATM, Credit cards accepted

Recreation: Swimming pool, Swimming beach, Pond, Playground, Pavilion/rec hall, Game room, Wagon rides, Jumping pillow, Trails, Themed weekends, Planned activities, Basketball court, GaGa Ball, Inflatables

To Rent: Sleeping cabins, Rentals w/bathroom, Pedal carts, Golf carts, Tubing

Nearby: Boat landings, Cassville Ferry, Grant River tubing, State Park

Restrictions: Ouiet Time: 11:00pm-8:00am GPS Coordinates: 42.694433,-90.868479

FOUNTAIN CITY

SLEEPY HOLLOW CAMPGROUND, W922 Lower Eagle Valley Rd,

Fountain City, 54629, 608-687-8351, www.campsleepy.com,

Email: campsleepy@hotmail.com, Season: April 15 to October 15, Owner/Manager: Rod & Karen Bagniewski, Driving Directions: Hwy 35 N of Fountain City to Waumandee Creek Rd to Lower Valley Rd.

WACO Satisfaction Guarantee - Clean, Quiet, peaceful-relaxing.

Sites and Services: 23 Total Sites, 15 Full Hookups, 5 Water/Elec Hookups, 13 Pull Throughs, 10 Seasonal Sites, 10 Overnight Sites, Dump station, Free showers, Groceries, Laundry, Wood for sale, Credit cards accepted, Extra large pull thru sites with 50/30/20 amp service sewer and water

Recreation: Playground, Pavilion/rec hall, Horse shoe pits, Water attraction, Fishing, Trails

To Rent: Sleeping cabins

Nearby: Mississippi River, Elmer's Museum, Mississippi Thunder Raceway

Restrictions: Reservations Required, Quiet Time: yes





GALESVILLE

CHAMPIONS RIVERSIDE RESORT, W16751 Pow Wow Lane, Galesville, 54630, 608-582-2995, www.championsriversideresort.com,

Email: becky@championsriverside.com, Season: April - October, Owner/Manager: Rick and Lori Severson, Driving Directions: From I-90 W, take exit 4, turn right onto US-53N - 18 miles to Pow Wow Lane on your right, just after bridge crossing the Black River., 2018 Rate Range \$39.00 - \$180.00

WACO Satisfaction Guarantee - Activities, Events, and Fundraisers

Limited Accessibility for people with disabilities. Please call for specifics.

Sites and Services: 176 Total Sites, 100 Water/Elec Hookups, 9 Pull Throughs, 72 Seasonal Sites, 45 Overnight Sites, Dump station, Free showers, LP gas, Groceries, Laundry, Restaurant/bar, Snack bar, WIFI/Hot Spots, Wood for sale, ATM, Credit cards accepted

Recreation: Swimming pool, Swimming beach, Playground, Game room, Wagon rides, Jumping pillow, Outdoor movies, Fishing, Themed weekends, Planned activities, Zip Line, Inflatables, Lazer Tag, Celebrity Appearances, Craft Corral, Human Billiards, Mini Golf, Pedal carts

To Rent: Rentals w/bathroom, Rentals w/kitchenette, Non-motorized watercraft, Golf carts, Canoes, Deluxe Cabins

Nearby: Craft Barn, Golf, Black River Restrictions: Quiet Time: 11:00 PM - 7:00 AM GPS Coordinates: 44° 0350.02 N, 91° 1706.36 W

See Ad Pages 50, 51 & 53

LA CROSSE

PETTIBONE RV PARK & CAMPGROUND, 333 Park Plaza Dr, La Crosse, 54601, **608-782-5858**, **800-738-8426**, Fax: 608-782-5884,

www.pettiboneresort.com, Email: pettiboneresort@yahoo.com, Season: April to October, Owner/Manager: Mark Pretasky, Driving Directions: from I-90 take exit 276 (14-61 S), take left toward LaCrescent, at next stoplight, turn left 2 miles on right, 2018 Rate Range \$24 - \$45

WACO Satisfaction Guarantee - Mississippi Riverside Camping

Sites and Services: 163 Total Sites, 14 Pull Throughs, 90 Seasonal Sites, Dump station, Free showers, Offsite storage, LP gas, Groceries, Laundry, Snack bar, WIFI/Hot Spots, Wood for sale, ATM, Credit cards accepted

Recreation: Playground, Pavilion/rec hall, Fishing, Bait, Bean Bag Tourney's & Bands Nearby: Beach, Downtown, Boat launch



MAY 18th & 19th, 2018

WACO member campgrounds support and appreciate all our armed forces do! We celebrate them with many members offering low or no cost camping! Some WACO members also offer discounts and free camping to other Hero's like paramedics, nurses, etc, so check out our website for more information. www.wisconsincampgrounds.com



Check our web site for participation campgrounds.

www.wisconsincampgrounds.com

FIRESIDE CAMPGROUND, 33533 Jay Ln, Lone Rock, 53556, 608-583-5111, www.firesidecampground.com, Email: firesidecampground@bugnet.net, Season: 3/30 to 12/2, Owner/Manager: Rick & Lynn Collins, Driving Directions: On Hwy 14, 1.6 miles east of Gotham or 3.5 miles west of Rt 130 N and Hwy 14 On Hwy 14, 2018 Rate Range \$25.00 - \$120.00

Beautiful, lightly wooded, large sites

Sites and Services: 63 Total Sites, 20 Full Hookups, 54 Water/Elec Hookups, 40 Pull Throughs, 30 Seasonal Sites, 43 Overnight Sites, Dump station, Free showers, Laundry, WIFI, Wood for sale, Credit cards accepted

Recreation: Playground, Pavilion/rec hall, Trails, Mini Golf, Horseshoes, GaGa Ball, Carpet Ball, Basketball, Pool Table

To Rent: Sleeping cabins, Rentals w/bathroom, Rentals w/kitchenette, Pet Friendly cabin, Big Rigs Welcome, Motorcycle friendly

Nearby: House on the Rock, Taliesen, American Players Theater Restrictions: Quiet Time: 10:30 PM - 8:00 AM, No Smoking/Pets in Cabins

GPS Coordinates: Lat 43.2134 Long 90.2717

PHEASANT RIDGE RESORT, N4299 Lien Rd, Melrose, 54642, 715-662-4040. Fax: 715-662-5801, www.pheasantridgeresort.com, Email: info@pheasantlodge. com, Season: Year Round, Owner/Manager: Robert Knourek, 2018 Rate Range \$1500-\$3600

WACO Satisfaction Guarantee - Largest Sites in Wisconsin

Sites and Services: 25 Total Sites, 25 Full Hookups, 25 Water/Elec Hookups, 6 Pull Throughs, 25 Seasonal Sites, Free showers, Laundry, WIFI/Hot Spots, Wood for sale, Credit cards accepted

Recreation: Pond, Fishing, Trails, Themed weekends, Planned activities

To Rent: Sleeping cabins, Rentals w/bathroom, Rentals w/kitchenette, Housekeeping rentals, Non-motorized watercraft, Golf carts

Nearby: ATV Trails, Casino, Golf

Restrictions: Reservations Required, Pets must be authorized prior to arrival

ALANA SPRINGS CAMPGROUND, LLC, 22628 Covered Bridge Dr, Richland Center, 53581, 608-647-2600, www.alanaspringscampground.com, Email: mail@alanaspringscampground.com, Season: April - Nov, Owner/Manager: Bill & Colleen Schroeder, Driving Directions: from Richland Center N on Hwy 80, left on County Rd A 1.3 miles, left on Covered Bridge, .2 miles on right,

2018 Rate Range \$18 - \$70 WACO Satisfaction Guarantee - Level, spacious, grassy, shaded

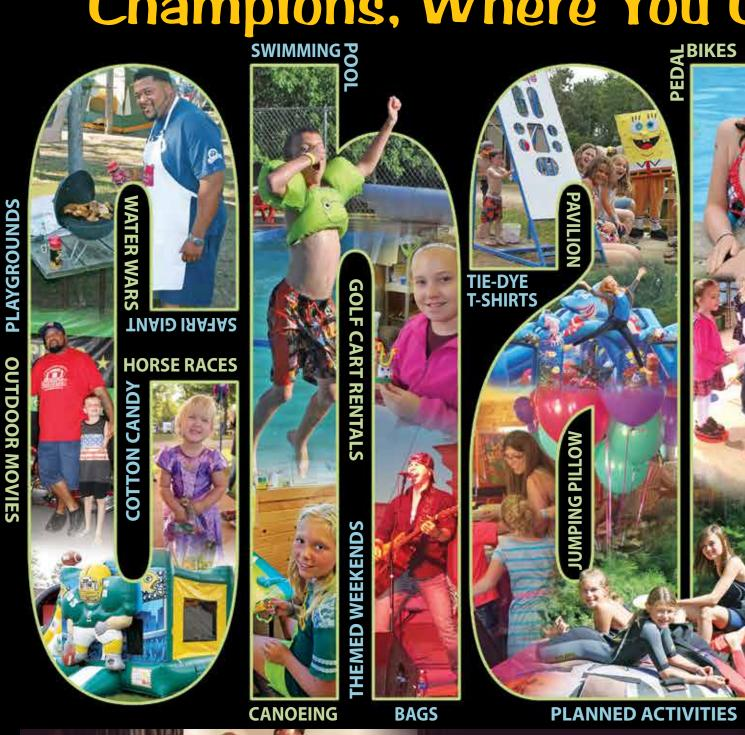
Limited Accessibility for people with disabilities. Please call for specifics.

Sites and Services: 35 Total Sites, 35 Water/Elec Hookups, 19 Seasonal Sites, 16

Overnight Sites, Dump station, Free showers, Wood for sale Recreation: Playground, Pavilion/rec hall, Horse Shoes

Nearby: Golf, kayaking/canoeing on the Pine River, Outdoor Drive-In Movie Theater Restrictions: Quiet Time: 11:00 PM to 7:00 AM, Pets on leash; cannot be left at site

Champions, Where You C





EARANCES

Email: becky@cham

HAMPIC

Camp With The Champs!

INFLATABLES GLITTER TATTOOS TEEN DANCE WAGON RIDES FISHING MINI GOLF **FOAM FUN CRAFT ROOM**

2-2995

pionsriverside.com

W16751 Pow Wow Lane • Galesville, WI 54630

ERSIDERESORT.COM

HIDDEN VALLEYS



SPARTA

LEON VALLEY CAMPGROUND, 9050 Jancing Ave, Sparta, 54656,

608-269-6400, www.leonvalleycampground.com, Email: leonvalley@centurytel. net, Season: 4/1-10/31, Owner/Manager: JoAnn Waege, Ben Waege & Carri Ard, Driving Directions: from I-90 exit 25 S on Hwy 27 3 1/2 miles to Leon, (in Leon) left on Jancing Ave E 1 mile, 2018 Rate Range \$20-\$40

WACO Satisfaction Guarantee - 80 acres wooded sites

Sites and Services: 125 Total Sites, 120 Water/Elec Hookups, 5 Elec Only Hookups, 10 Pull Throughs, 50 Seasonal Sites, 75 Overnight Sites, Dump station Free showers, Offsite storage, Groceries, Snack bar, WIFI/Hot Spots, Wood for sale, Credit cards accepted

Recreation: Swimming pool, Pond, Playground, Pavilion/rec hall, Game room, Outdoor movies, Trails, Planned activities

To Rent: Sleeping cabins

Nearby: Elroy Sparta Trail, La Crosse River Trail, canoeing

Restrictions: Quiet Time: 10:30 PM - 8:00 AM

52 www.wisconsincampgrounds.com

SPRING GREEN

WISCONSIN RIVERSIDE RESORT, S13220 Shifflet Road, Spring Green, 53588, **608-588-2826**, Fax: 608-588-3476, **www.wiriverside.com**,

Email: info@wiriverside.com, Season: 4/1 to 11/1, Owner/Manager: Terry & Suzanne Shifflet, Driving Directions: from Hwy 14, 23 & 60-south at stop lights on Cty G, right on Madison St left on Shifflet Rd, 2018 Rate Range \$32.00 - \$60.00

WACO Satisfaction Guarantee - Located on Wisconsin River

Sites and Services: 190 Total Sites, 162 Full Hookups, 12 Elec Only Hookups, 9 Pull Throughs, 67 Seasonal Sites, 121 Overnight Sites, Dump station, Pay showers, LP gas, Groceries, Laundry, Restaurant/bar, WIFI/Hot Spots, Wood for sale, ATM, Credit cards accepted

Recreation: Swimming pool, Swimming beach, Pond, Playground, Pavilion/rec hall, Game room, Fishing, Bait, Snowmobile trails, Walking Trails, 2-Shuffleboards, Volleyball, miniature golf, Swim Pond w/ Inflatable, Sports Park.

To Rent: Rentals w/bathroom, Rentals w/kitchenette, Rentals ADA compliant, Nonmotorized watercraft, Tubes, Canoes, Kayaks, 5 - Riverside Full-Hookup

Nearby: House on the Rock, Taliesin, Wisconsin Dells, American Players Theatre **Restrictions:** Quiet Time: 11:00 PM - 8 AM

GPS Coordinates: 43.1, -90.07 - See Ad Page 53



WARRENS

JELLYSTONE PARK WARRENS, 1500 Jellystone Park Drive, Warrens, 54666, 888-386-9644, Fax: 608-378-2006, www.jellystonewarrens.com,

Email: jason@jellystonewarrens.com, Season: Closed Oct 15 to April 15, Owner/ Manager: Jason Adler, Driving Directions: From I-94 Exit 135, 2018 Rate Range

WACO Satisfaction Guarantee - Awesome Park Limited Accessibility for people with disabilities. Please call for specifics.

Sites and Services: 572 Total Sites, 40 Seasonal Sites, Dump station, Free showers, LP gas, Groceries, Laundry, Cable/tv/hookup, Restaurant/bar, Snack bar, WIFI/Hot Spots, Worship service, Wood for sale, ATM, Credit cards accepted

Recreation: Swimming pool, Swimming beach, Pond, Playground, Ball diamond, Pavilion/rec hall, Game room, Wagon rides, Outdoor movies, Fishing, Bait, Trails, Themed weekends, Planned activities, Hot tubs, Waterpark with pools, slides & more, human fooseball, shuffle board, Gaga Ball

To Rent: Sleeping cabins, Rentals w/bathroom, Rentals w/kitchenette, Rentals ADA compliant, Housekeeping rentals, Tubes, Golf carts, Surrey's

Nearby: Community theater, movie theater, cranberry museum

Restrictions: Quiet Time: 11:00 PM - See Ad Page 52

NESHONOC LAKESIDE CAMP-RESORT, N5334 Neshonoc Road, West Salem, 54669, 608-786-1792, 888-783-0035, Fax: 608-786-4008,

www.RVontheGO.com, Season: 4/15 to 10/15, Your host: Zeb Allert, Driving Directions: Exit 12 (I-90) at West Salem, Follow Cty C North thru village, then E on Hwy 16 1 1/2 Miles, 2018 Rate Range - Campsite prices vary

WACO Satisfaction Guarantee - Scenic, clean, excellent ratings

Limited Accessibility for people with disabilities. Please call for specifics.

Sites and Services: 285 Total Sites, Annual sites available, water electric sites, pull thru sites, 44 Full Hookups, 188 Seasonal Sites, 147 Overnight Sites, Dump station, Free showers, LP gas, Groceries, Laundry, Snack bar, WIFI/Hot Spots, Wood for sale, Credit cards accepted

Recreation: Swimming pool, Swimming beach, Playground, Wagon rides, Outdoor movies, Fishing, Boat launch, Themed weekends, Planned activities, Outdoor Theater, Sugar Shack Ice Cream Parlor

To Rent: Rentals w/bathrooms, rental w/kitchenette, Ask about our pet friendly rental units, Motorized watercraft, Golf carts, Kayaks

Nearby: State Bike Trail, LaCrosse Speedway, LaCrosse Octoberfest

Restrictions: Accepting reservations and walk-ins, Quiet Time: 11 PM to 7 AM, One unit per site, No Smoking in rental units

GPS Coordinates: Lat: 43.902 Long: 91.093 - See Ad Pages 46 & 47

TUNNEL TRAIL CAMPGROUND, 26983 State Hwy 71, Wilton, 54670, 608-435-6829, www.tunneltrail.com, Email: scott@tunneltrail.com, Season: 5/1 to 10/14, Owner/Manager: Scott & Julie Grenon, Driving Directions: 10 miles off I-90, exit 41, Hwy 131 S, at Tomah, 1 mile E of intersection 71-131, 2018 Rate Range \$35-\$40

Sites and Services: 80 Total Sites, 11 Pull Throughs, 75 Overnight Sites, Dump station, Groceries, Laundry, Public phone, Wood for sale, Credit cards accepted Recreation: Swimming beach, Playground, Pavilion/rec hall, Game room, Trails, Swimming pools

To Rent: Sleeping cabins, Bikes

Nearby: Horse back riding, canoeing, bike trail

Restrictions: Quiet Time: 10:30 PM - 7:30 AM, Weekend Reservations Recommended



Full refund to any camper requesting a refund on campsite fees and leaving within one hour of check-in. Guarantee applies to campsite fees only and is not valid on holidays or holiday weekends.







WACO certificates make the perfect gift.

To purchase your gift certificate call the WACO office at 608-525-2327 or online at www.wisconsincampgrounds.com.



We understand that today's campground experience is about more than just camping. We put your liability concerns to rest!

RV Park and Campground Insurance Specialized For:

Family-oriented Campgrounds Local or Franchise Campgrounds Religious Camps RV Parks or Campgrounds

Tourist or Tent Camping Long-term Lot Leases, Seasonal or Year-round

We offer competitively priced solutions for your liability exposures.

Learn more online or call us today!

www.Coverralnsurance.com 800-947-1075



Welcome to... 4.V3 | 4:3\ | VV | S(90)

SOUTHEASTERN WISCONSIN	Listing Page	Total Sites	See Ad Page
Badgerland Campground, Stoughton	60	109	
Blackhawk Camping Resort, Milton	59	488	47
Circle K Campground, Palmyra	59	99	
Coachman's Terrace, Lake Geneva	58	20	
Happy Acres Kampground, Bristol	55	235	54
Jellystone Park of Fort Atkinson, Fort Atkinson	58	300	56/64/IB
Lakeland Camping Resort, Milton	59	702	47/58
Lake Lenwood Beach and Campground, West Bend	60	130	60
Madison KOA, DeForest	57	109	
Milton KOA, Milton	59	264	57/59/61
Oak Park Terrace, Madison	58	25	
Pettit's Lakeview Campground LLC, Milton	59	89	
River Bend RV Resort, Watertown	60	632	60/64/IB
Scenic Ridge Campground, Whitewater	60	194	IF
Snug Harbor Campground on Turtle Lake, Delavan	57	64	57
Whistle Stop Campground, Marshall	58	60	63/64/IB
Yogi Bear's Jellystone Camp-Resort, Caledonia	55	273	

◆AD PAGE KEY: IF=Inside Front Cover IB=Inside Back Cover B=Back Cover

BRISTOL

HAPPY ACRES KAMPGROUND, 22230 45th Street, Bristol, 53104 262-857-7373, Fax: 262-857-4712, www.happyacres.com, Email: info@happyacres.com, Season: 5/1 to 10/1, Owner/Manager: Kevin & Greg Myers, Driving Directions: from Jct of US 45 and WI 50 go N on US 45 2 miles, then go W (left) on Cty NN (45th St) for 1 1/2 miles, 2018 Rate Range \$36.00 - \$50.00

WACO Satisfaction Guarantee - Family Camping Fun

Limited Accessibility for people with disabilities. Please call for specifics.

Sites and Services: 235 Total Sites, 150 Water/Elec Hookups, 18 Pull Throughs, 50 Seasonal Sites, 185 Overnight Sites, Dump station, Pay showers, Groceries, Laundry, Snack bar, WIFI/Hot Spots, Wood for sale, ATM, Credit cards accepted

Recreation: Swimming pool, Swimming beach, Pond, Playground, Pavilion/rec hall, Game room, Wagon rides, Jumping pillow, Amusement rides, Fishing, Bait, Trails, Themed weekends, Planned activities

To Rent: Rentals w/bathroom, Rentals w/kitchenette, Pedal carts, 11 Sleeping

Nearby: Six Flags Great America, Bristol Renaissance Faire, Great Lakes Dragway Restrictions: Quiet Time: 10 PM - 8 AM, No Pets in Cabins

GPS Coordinates: N42°35.877'W88°4.732' - See Ad Page 54

CALEDONIA

YOGI BEAR'S JELLYSTONE CALEDONIA, 8425 Hwy 38, Caledonia, 53108 262-835-2565, Fax: 262-835-4136, www.jellystone-caledonia.com,

Email: reservations@jellystone-caledonia.com, Season: 5/2 to 10/14, Owner/Manager: Theresa & Randy Isaacson & Bridget Bender, Driving Directions: from Milwaukee, I-94 7 mile Road (exit 326), East 2 miles & North on Hwy 38 1/4 mile, 2018 Rate Range \$23-\$66 Does not include Per Person Fees

Family activities - Great amenities

Sites and Services: 273 Total Sites, 126 Full Hookups, 94 Water/Elec Hookups, 27 Pull Throughs, 27 Seasonal Sites, 225 Overnight Sites, Dump station, Free showers, Offsite storage, Groceries, Laundry, Snack bar, WIFI/Hot Spots, Worship service, Wood for sale, ATM, Credit cards accepted

Recreation: Swimming pool, Pond, Playground, Ball diamond, Pavilion/rec hall, Game room, Wagon rides, Jumping pillow, Outdoor movies, Fishing, Bait, Trails, Themed weekends, Planned activities, Balloon Water Wars, Picnic Splash, Pools Heated, RC Track, Blow up Area

To Rent: Rentals w/bathroom, Rentals w/kitchenette, Rentals ADA compliant, Pedal carts, Golf carts, 25 Cabins

Nearby: Golf courses, Great America - 30 minutes, Miller Park - 20 minutes Restrictions: Quiet Time: 11:00 PM, 3 designated pet friendly cabin

IS PLANNING FOR THE FUTURE **OF YOUR BUSINESS** STILL ON YOUR TO-DO LIST?


If so, lets talk.

For more than 20 years Amy Wirtz, CEPA, has been helping clients successfully transition from one chapter in their lives to the next. As an attorney and mediator, Amy understands the value of collaboration and knows how to specifically work with families to produce the best results for everyone.

VISIT FABSUCCESS.BIZ

Or text keyword FABS to 66866 to learn more.





Pic-a-Nic Basket Snack Bar **Modern Laundry Facility** 2 Heated Pools Bathrooms/Showers at 3 Locations 18 Hole Mini Golf Course* Water Wars* - Dunk Tank* Jumpshot Basketball* 2 Large Inflatable Slides* Gemstone Mining* Jumping Pillow* - Jumping Pad* 2 Young Kids Bounce Houses w/Slides* 100+ ft long Slip-N-Slide* Rolling Log Challenge in Pool Water Wars Wagon Skate Park* Sand Volleyball Kickball Field **Basketball Court Horseshoe Pits Tennis Court Shuffleboard Courts** 3 Playgrounds Plus New, Large Tire Playground **Fishing Pond** Radio Controlled Car Racetrack *Premium Amenities at an Affordable Price.

HIGHLY RATED

AWARD WINNING

N551 Wishing Well Lane, Fort Atkinson, WI 53538 920-568-4100 • 877-232-7386 for reservations • 920-568-4106 fax www.jellystonefort.com · info@jellystonefort.com

















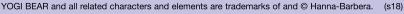












"It's All About The Stuff!" The

DEFOREST

MADISON KOA, 4859 County Hwy V, DeForest, 53532, 608-846-4528,

800-562-5784, Fax: 608-846-4528, www.koa.com, Email: madison@koa.com, Season: 4/1 to 11/1, Owner/Manager: Arnold & Terri Bernatchy, Driving Directions: Exit 126 off I-39/90/94 (Dane-DeForest exit) on Hwy V SE corner of interchange, behind state police building, 2018 Rate Range \$25 - \$150

WACO Satisfaction Guarantee - Pull-Thru RV Sites, w/full-hookups

Limited Accessibility for people with disabilities. Please call for specifics.

Sites and Services: 109 Total Sites, 91 Full Hookups, 12 Water/Elec Hookups, 2 Water Only Hookups, 81 Pull Throughs, 109 Overnight Sites, Dump station, Pay showers, Offsite storage, LP gas, Groceries, Laundry, WIFI/Hot Spots, Wood for sale, Credit cards accepted

Recreation: Swimming pool, Playground, Pavilion/rec hall, Game room, Fenced pet area, pool table, vintage pinball games

To Rent: Sleeping cabins, Rentals w/bathroom, Pedal carts, Travel Trailer Rentals,

Nearby: House on the Rock, Wisconsin Dells, U of Wisc Restrictions: Quiet Time: 10:00 PM - 7:00 AM, No Pets in Rentals

GPS Coordinates: Lat: 43.24986 Long: 89.37015

DELAVAN

SNUG HARBOR CAMPGROUND ON TURTLE LAKE, W7785 Wisc Pkwy.,

Delavan, 53115, 608-883-6999, Fax: 608-883-6998, www.snugharborwi.com, Email: turtlevc@idcnet.com, Season: 4/15 to 10/15, Owner/Manager: Cheryl Spruce Driving Directions from Lake Geneva follow Hwy 50 est to Delavan, right at Walgreens, 9 miles to Cty A, go left (west) on Cty A 3 miles, follow signs 2018 Rate Range \$15.00 - \$45.00

WACO Satisfaction Guarantee - Lakefront and Lake Views


Sites and Services: 64 Total Sites, 21 Full Hookups (water/sewer/30 & 50 amp electric), 12 Pull Throughs, 22 Seasonal Sites, 42 Overnight Sites, Tent Sites (electric & primitive), Free Showers, Flush Toilets, Laundry, Bar & Restaurant, WIFI/Hot Spots, Wood & Ice for sale, ATM, Credit Cards accepted, Manufactured Housing Community Recreation: Sandy beach, Fishing, Bait, Boat Launch, Playground, Game Room, Volleyball, Horseshoes, Kids activities on certain weekends, Friday Fish Fry, Saturday

To Rent: Piers, Rowboats, Canoes

Nearby: Alpine Valley, Golf, Winery, Apple Orchard, Lake Geneva

Restrictions: Reservations Recommended, Quite Time: 11pm - 7:00 am, No outside wood, No aggressive dog breeds

GPS Coordinates: N42°43'45.4" W088°41'05.8" - See Ad This Page





FORT ATKINSON

JELLYSTONE PARK OF FORT ATKINSON, N551 Wishing Well Dr, Fort Atkinson, 53538, **920-568-4100**, **877-232-7386**, Fax: 920-568-4106,

www.jellystonefort.com, Email: info@jellystonefort.com, Season: 5/2 to 10/13, Owner/Manager: Steven Cline, Driving Directions: From IL, I-90 to Janesville- RT 26 north, From Millwaukee I-94 West to Johnson Creek-Rt 26 South, From Madison I-94 East to Johnson Creek - Rt 26 South, 2018 Rate Range \$28 - \$47

WACO Satisfaction Guarantee - Family camping, planned activities

Limited Accessibility for people with disabilities. Please call for specifics.

Sites and Services: 300 Total Sites, Dump station, Free showers, LP gas, Groceries, Laundry, Snack bar, WIFI/Hot Spots, Wood for sale, ATM, Credit cards accepted Recreation: Swimming pool, Pond, Playground, Ball diamond, Pavilion/rec hall, Game room, Wagon rides, Jumping pillow, Outdoor movies, Space ball, Skate park, Fishing, Bait, Themed weekends, Planned activities, Water Wars, Dunk Tank, Mining, Inflatables, RC Track

To Rent: Sleeping cabins, Rentals w/bathroom, Rentals w/kitchenette, Rentals ADA compliant, Golf carts, Sleeping & Park Model Rentals

Nearby: Golf Course, Shopping, Lake Koshkonong

Restrictions: Quiet Time: Quiet Time 11 PM - 7 AM, No motorcycles, Family camping only, No Firewood allowed to be brought in, No pets in Rental units

GPS Coordinates: Lat: 42°51756 Long: 88°54716 - See Ad Pages 56, 64 & IBC

LAKE GENEVA

COACHMAN'S TERRACE, W3540 State Road 50, Lake Geneva, 53147 **262-248-3636,** Fax: 262-249-1130, **www.coachmansterrace.com,** Season: April-October, Owner/Manager: Beth Thilmont, Driving Directions: From Lake Geneva, 1/2 mile West on Hwy 50

Quiet Campground, Gravel sites

Sites and Services: 20 Total Sites, 20 Full Hookups, 9 Pull Throughs, 45 Seasonal Sites, Dump station, Free showers, Offsite storage, Laundry, Wood for sale, Credit cards accepted

Recreation: Swimming pool **Nearby:** Boating, Skiing, Swimming **Restrictions:** Reservations Required

MADISON

OAK PARK TERRACE, 571 Banding Ln, Madison, 53704, 608-249-4002, 888-817-5098, Fax: 608-249-7976, www.oakparkterrace.net, Email: mgodbout@ lakeshoremhc.com, Owner/Manager: Michelle Godbout, Driving Directions: From I 90 at Madison Take WI 30 Exit 138B Campground is about 5 miles off interstate. Easy access to Northside Madison, WI, 2018 Rate Range \$25 - per day, \$125 - Weekly, \$450 - Monthly

Beautiful wooded setting, quiet

Sites and Services: 25 Total Sites 25 Full Hookups

Nearby: 3 Large Lakes, Convenience Store, Laundromat

Restrictions: Reservations Taken between 10:00AM & 5:00 PM, RV self-contained units only at this time

MARSHALL

WHISTLE STOP CAMPGROUND, 114 Whistle St, Marshall, 53559

608-592-2128, 608-655-3080, www.whistlestopcampground.com,

Email: camp@whistlestopcampground.com, Season: April 15-Oct 15, Owner/Manager: Bud Styer, Driving Directions: 4 miles west of I 94 on HWY 73 1 Mile east of HWY 10 on HWY 73

WACO Satisfaction Guarantee

Sites and Services: 60 Full Hookups, 4 Water/Elec Hookups, 4 Park Model Rentals, 4 Deluxe Cabins, 32 Pull Throughs, 28 Overnight Sites, Dump Station, Free Showers, LP Gas, Groceries, Snack Bar, WIFI/Hot Spots, Wood for Sale, ATM,

Recreation: Swimming Pond-Beach, Playground, Jumping Pillow, Outdoor Movies, Amusement Rides, Space Ball, Planned Activities, Access to Amusement Park Little Amerricka

Restrictions: Quiet Time: 11:00pm-8:00am, No Reservation required weekdays, No pets in rentals - See Ad Pages 63, 64 & IBC



With Lakeland's mile long lake front access to Lake Koshnonong, theme weekend activities, sparkling swimming pool and more, Lakeland Camping Resort is sure to be a unique way to "fun" with family and friends this summer!

Book your Tent, RV Site, or Cabin TODAY! (844) 248-2173 • RVontheGo.com

Lakeland RV Campground, 2803 E. State Road 59 • Milton, WI 53563

BLACKHAWK CAMPING RESORT, PO Box 116, Milton, 53563, 608-868-2586, 866-652-2586, Fax: 608-868-3191, www.blackhawkcampingresort.com, Email: blackhawk@equitylifestyle.com, Season: Mid April to Mid Oct, Owner/Manager: Ann, Driving Directions: 1/2 mile North of Milton off Hwy 59, 2018 Rate Range - Campsite prices vary

WACO Satisfaction Guarantee - On Scenic Clear Lake

Limited Accessibility for people with disabilities. Please call for specifics. Sites and Services: 488 Total Sites, 24 Water/Elec Hookups, 2 Pull Throughs, 438 Seasonal Sites, 32 Overnight Sites, Dump station, Free showers, LP gas, Groceries, Laundry, Restaurant/bar, WIFI/Hot Spots, Wood for sale, ATM, Credit cards accepted

Recreation: Swimming pool, Swimming beach, Playground, Pavilion/rec hall, Wagon rides, Outdoor movies, Fishing, Bait, Boat launch, Trails, Themed weekends, Planned activities, Kiddie Pool, Live Entertainment, Horseshoes, Basketball, Vollevball

To Rent: Rentals w/bathroom, Rentals w/kitchenette, Ask about our pet friendly rental units, Golf carts

Nearby: Golf, Lake Koshkonong, Fireside Dinner Theater, Local winery's Restrictions: Quiet Time: 11:00 PM - 8:00 AM, No Smoking in rental units See Ad Pages 46 & 47

MILTON KOA, 872 E HWY 59, Milton, 53563, 608-868-4141, 800-469-5515, Fax: 608-868-5979, www.hiddenvalleymilton.com Email: hiddenvalleymilton@gmail.com, Season: 4/20 to 10/20, Owner/Manager: Jim & Marcia Kersten, Driving Directions: 1/2 mile E of I-90 on hwy 59, 2018 Rate Range \$39 - \$80

WACO Satisfaction Guarantee - Clean, spacious, family camping. Limited Accessibility for people with disabilities. Please call for specifics.

Sites and Services: 264 Total Sites, 224 Full Hookups, 40 Water/Elec Hookups, 32 Pull Throughs, 100 Seasonal Sites, 164 Overnight Sites, Dump station, Free showers, LP gas, Groceries, Laundry, Snack bar, WIFI/Hot Spots, Wood for sale, ATM, Credit cards

Recreation: Swimming pool, Playground, Ball diamond, Pavilion/rec hall, Game room, Wagon rides, Skate park, Trails, Themed weekends, Planned activities, Frisbee Golf, GaGa Ball

To Rent: Sleeping cabins, Rentals w/bathroom, Rentals w/kitchenette, Housekeeping rentals, Pedal carts, Golf carts, Bikes

Nearby: Boating, golf, fishing

Restrictions: Quiet Time: 11 PM

GPS Coordinates: Lat: 42.82674 Long: 89.01620 - See Ad Page 57, 59 & 61

LAKELAND CAMPING RESORT, 2803 E State Rd. 59, Milton, 53563 608-868-4700, 866-860-5494, Fax: 608-868-5859, www.lakelandcampingresort. com, Email: lakeland@equitylifestyle.com, Season: 4/15 - 10/15, Owner/Manager: Natasha/Shane, Driving Directions: From Jct-I-90 (Exit 163) & Hwy 59, go 2 1/4 miles East on Hwy 59, Enter on the left, 2018 Rate Range - Campsite prices vary

On Lake Koshkonong Limited Accessibility for people with disabilities. Please call for specifics. Sites and Services: 702 Total Sites, 134 Water/Elec Hookups, 7 Pull Throughs, 675 Seasonal Sites, 75 Overnight Sites, Dump station, Free showers, LP gas, Groceries, Laundry, Snack bar, WIFI/Hot Spots, Worship service, Wood for sale, ATM, Credit cards accepted

Recreation: Swimming pool, Swimming beach, Pond, Playground, Pavilion/rec hall, Wagon rides, Outdoor movies, Fishing, Bait, Boat launch, Trails, Themed weekends, Planned activities, Live Entertainment, Tennis, Shuffleboard, Basketball, Volleyball **To Rent:** Rentals w/bathroom, Rentals w/kitchenette, Ask about our pet friendly rental units, Golf carts

Nearby: Golf, Fireside Dinner Theater, Madison Zoo, Local winery's See Ad Pages 46, 47 & 58

PETTIT'S LAKEVIEW CAMPGROUND LLC, 1901 E Hwy 59, Milton, 53563, 608-868-7800, www.lakeviewcampgroundandbar.com, Email: lakeviewcampgroundllc@yahoo.com, Season: Year Round, Owner/Manager: Jake Petit, Driving Directions: Exit 163 one mile

Sites and Services: 89 Total Sites, 89 Full Hookups, 5 Pull Throughs, 64 Seasonal Sites, 25 Overnight Sites, Dump station, Free showers, Offsite storage, LP gas, Restaurant/bar, WIFI/Hot Spots, Wood for sale, Credit cards accepted

Recreation: Playground, Pavilion/rec hall, Fishing, Boat launch, Fish cleaning house, Trails, Snowmobile trails, Live music on Thursdays - Sundays

To Rent: Rentals w/bathroom, Rentals w/kitchenette, Rentals ADA compliant **Nearby:** Golf courses, Lake Koshkonong

Restrictions: No pets in rentals

CIRCLE K CAMPGROUND, W1316 Island Road, Palmyra, 53156

262-495-2896, Fax: 262-495-2188, www.circlekcamp.net,

Email: circlekcamp@centurytel.net, Season: 5/1 to 3rd weekend in Oct, Owner/ Manager: Coleen & Ed Dionne, Driving Directions: from Hwy 59 & 106, go N on 106 3 miles, E on Island Rd 1 mile,

2018 Rate Range: \$25 - \$45/night, \$405 Monthly, \$1670 plus tax/seasonal

Seasonal & Monthly, Overnight, Spacious

Sites and Services: 99 Total Sites, 99 Seasonal Sites, Free showers, LP gas, Groceries, Laundry, Wood for sale, ATM, Credit cards accepted

Recreation: Swimming pool, Swimming beach, Pond, Playground, Pavilion/rec hall, Game room, Wagon rides, Fishing, Bait, Trails, Themed weekends, Planned activities, Archery Tag, WiFi throughout park

To Rent: Pedal carts

Nearby: Hiking & biking trails, horseback riding



STOUGHTON

BADGERLAND CAMPGROUND, 2671 Circle Dr, Stoughton, 53589 608-873-5800, www.badgerlandcampground.com, Email: info@badgerlandcampground.com, Season: 4/1 to 10/30, Owner/Manager: Bert Davis, Driving Directions: I 90/39 Exit 147 South on N, 1.5 miles turn right on Circle Dr. Office 1/2 mile on left, 2018 Rate Range \$34 - \$46/ Night plus tax

Sites and Services: 109 Total Sites, 8 Pull Throughs, 60 Seasonal Sites, 49 Overnight Sites, Dump station, Pay showers, LP gas, Laundry, Restaurant/bar, WIFI/Hot Spots, Wood for sale, Credit cards accepted

Recreation: Swimming beach, Pond, Playground, Wagon rides, Fishing, Themed

weekends, Planned activities, Water trampoline To Rent: Rentals w/bathroom, Golf carts

Nearby: Madison, Lake Kegonsa, Lake Kegonsa State Park

Restrictions: Ouiet Time: 10:30 PM - 7:30 AM

WATERTOWN

RIVER BEND RV RESORT, W6940 Rubidell Rd, Watertown, 53094 920-261-7505, Fax: 920-261-1007, www.rbresort.com, Email: info@rbresort.com, Season: 4/15 to 10/15, Owner/Manager: Kristen Swisher, 2018 Rate Range \$30- \$125 **WACO Satisfaction Guarantee - Family Fun For Everyone**

Limited Accessibility for people with disabilities. Please call for specifics.

Sites and Services: 632 Total Sites, 100 Water/Elec Hookups, 5 Pull Throughs, 527 Seasonal Sites, 100 Overnight Sites, Dump station, Pay showers, Offsite storage, LP gas, Groceries, Laundry, Restaurant/bar, Snack bar, WIFI/Hot Spots, Wood for sale, ATM, Credit cards accepted

Recreation: Swimming pool, Swimming beach, Pond, Playground, Ball diamond, Pavilion/rec hall, Game room, Wagon rides, Jumping pillow, Outdoor movies, Skate park, Fishing, Bait, Boat launch, Trails, Snowmobile trails, Themed weekends, Planned activities, Dunk Tank, Waterslides, Shuffleboard, Volleyball, Horseshoes, Basketball

To Rent: Rentals w/bathroom, Rentals ADA compliant, Pedal carts, Golf carts, Lodge, Bikes

Nearby: Golf, fishing, shopping

Restrictions: Reservations Required, Quiet Time: 11 PM-8 AM, All Sites-Back in Only See Ad This Page, 64 & IBC

WEST BEND

LAKE LENWOOD BEACH AND CAMPGROUND, 7053 Lenwood Dr, West Bend, 53090, 262-334-1335, www.lakelenwood.com, Season: 4/21 to 10/8, Owner/Manager: Mike & Mary Dricken, Driving Directions: (25 miles N of Milwaukee) from Hwy 45 or 41: E on Hwy D to Hwy 144 N, then N on Hwy 144 1 mile, then right (East) on Wallace Lake Rd. 200 ft. to Lenwood Drive. From I-43: Hwy 33 West 15 mi. to Trenton Rd (just past airport) Right (North) 1.5 Mi. to Wallace Lake Rd. Left (West) 1.2 mi. to, Lenwood Drive, 2018 Rate Range \$42.25 - \$46.25

WACO Satisfaction Guarantee - Trees, lakefront, grassy, quiet

Limited Accessibility for people with disabilities. Please call for specifics.

Sites and Services: 130 Total Sites, 90 Full Hookups, 130 Water/Elec Hookups, 10 Pull Throughs, 50 Seasonal Sites, 80 Overnight Sites, Dump station, Pay showers, Offsite storage, WIFI/Hot Spots, Wood for sale, Credit cards accepted

Recreation: Swimming beach, Playground, Fishing, Bait, Trails, Diving board, Raft, Kiddie Beach with slide

To Rent: Non-motorized watercraft, Rowboats, Paddleboats, Hydrobikes, Canoes Nearby: Laundry, "Eisenbahn" Rails to Trails, Cabela's

Restrictions: Quiet Time: 9:30 PM to 8:00 AM, Family-type camping; no barking dogs-other pet restrictions - See Ad This Page

WHITEWATER

SCENIC RIDGE CAMPGROUND, W7991 R&W Townline Road, Whitewater, 53190, 608-883-2920, Fax: 608-883-2925, www.scenicridgecampground.com, Email: scenicridgecamp@gmail.com, Season: April to October, Owner/Manager: Keith & Julie Michaels and Tom & Michelle Haeft, Driving Directions: from Hwy 12 (just bordering the City of Whitewater) follow to Cty Rd P South, 7 miles to R&W Townline Road West, 1 mile * SEE FOR PRINTABLE MAP*, 2018 Rate Range \$35.00 -\$45.00 per site

WACO Satisfaction Guarantee - Shaded & Open Grassy Sites

Limited Accessibility for people with disabilities. Please call for specifics.

Sites and Services: 194 Total Sites, 192 Water/Elec Hookups, 11 Pull Throughs, 134 Seasonal Sites, 60 Overnight Sites, Dump station, Free showers, Groceries, Laundry, Restaurant/bar, Snack bar, WIFI/Hot Spots, Wood for sale, Credit cards accepted

Recreation: Swimming beach, Pond, Playground, Rec tent, Wagon rides, Jump pad, Outdoor movies, Bait, Boat launch, Trails, Themed weekends, Planned activities, Excellent Fishing, Sat Evening Ski Show on beach, Fall Haunted Trails, Water inflatables To Rent: Rentals w/bathroom, Rentals w/kitchenette, Housekeeping rentals,

Motorized watercraft, Non-motorized watercraft, Golf carts, On Site RV Rentals Nearby: WI bike trails, Small Town shops, Alpine Valley Music Theater

Restrictions: Reservations Required, Quiet Time: 10 pm to 8 am, Check In Hours NO Later than 10:30 pm nightly, Must be 21 to rent site or unit, Pets Welcome- must be

attended to, cleaned up after and leashed at all times. No pets in rental units See Ad Pages IFC



Lake Lenwood...



is a private 20 acre spring-fed glacial lake. Great swimming and fishing (catch and release only and no license required), sandy beach, pier with diving board, raft, water basketball, kiddy beach w/slide, grassy picnic area and a complete playground featuring an enclosed 20 foot high spiral slide "The Tower".

FOR RENT: row boats, paddle boats, canoes, kayaks & hydro bikes.

No gas motors or inflatable boats.

Family Camping

Quiet and relaxing atmosphere. Clean facilities. Lakefront sites. Water, electric and sewer hookups. Big rigs welcome. 30 and 50 amp. Fishing. Hiking. Firepits. Firewood and ice available.



SEASONAL SITES AVAILABLE

(262) 334-1335

Call or write for free brochure. 7053 Lenwood Drive West Bend, WI 53090

Visit our website:

www.lakelenwood.com

30 mi. North of Milwaukee 17 mi. from Lake Michigan

BEACH & CAMPGROUND

enwood





www.hiddenvalleymilton.com or KOA.com

KOA MILTON • 872 E STATE RD 59 • MILTON, WI 53563

LIMITED TIME OFFER!

\$11,000 VALUE

Get a COM2000 HD TV System for Your RV Park or Campground at No Extra Cost!

*Conditions Apply. Ask How.

CALL TODAY FOR DETAILS





RVParkTV.com • 800-951-1979



WACO certificates make the perfect gift.

To purchase your gift certificate call the WACO office at 608-525-2327 or online at www.wisconsincampgrounds.com.





It's All About The Stuff!





FACILITIES and ACTIVITIES

60 Full Hookups • 4 Deluxe Cabins • 4 Park Model Rentals • 32 Pull Throughs 4 Water/Elec Hookups • 28 Overnight Sites • Dump Station • Free Showers LP Gas • Groceries • Snack Bar • WIFI/Hot Spots • Wood for Sale • ATM Credit Cards accepted • Swimming Pond-Beach • Playground • Jumping Pillow OutdoorMovies • Amusement Rides • Space Ball • Planned Activities



700 E. Main St • Marshall, WI 53559

Just a short walk from your campsite! TO DEERFIELD ROAD (HWY 73) (2) WHISTLE STOP CAMPGROUND CAMPSITE KEY CABINS BACK-IN CAMPSITES W/PARKING STALL PULL-THRU CAMPSITES BACK-IN CAMPSITES E/W PARK MODELS CAMP REGISTRATION / STORE TRAIN DEPOT & BATH HOUSE

Reservations: (608) 655-3080 114 Whistle St • PO Box 177 • Marshall, WI 53559

www.whistlestopcampground.com



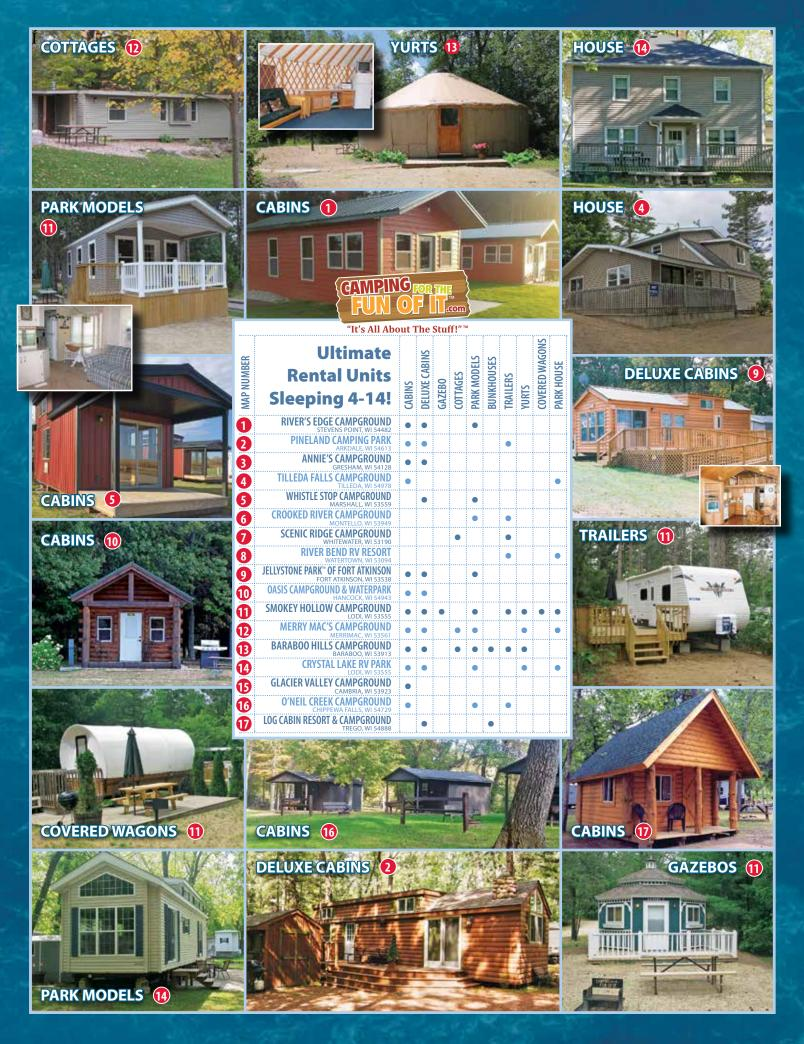














"It's All About The Stuff!"™

Just Minutes Away From Devil's Lake State Park... It's Like Camping In Your Own Backyard!

Smokey Hollow Campground

W9935 McGowan Rd • Lodi, WI 53555

(608) 635-4806

Whether you are looking for a weekend filled with activities or the quiet relaxation of a secluded campground, Smokey Hollow is the place for you and your family!

www.smokeyhollowcampground.com





E12995 Halweg Rd • Merrimac, WI 53561

(608) 493-2367

Welcome to one of the BEST campgrounds in Wisconsin!

Merry Mac's Campground is a family friendly campground nestled between
the South shore of Devil's Lake and Lake Wisconsin.

www.merrymacscampground.com

Baraboo Hills Campground

E10545 Terrytown Rd. • Baraboo, WI 53913

(608) 356-8505

We invite you to make Baraboo Hills Campground your home away from home while you visit all the excitement of the Wisconsin Dells, natural beauty of Devil's Lake State Park, or fun of the Circus World Museum.

www.baraboohillscampground.com

www.campingforthefunofit.com